Land Protection Plan

Rainwater Basin Wetland Management District Expansion

Nebraska

September 2011

Prepared by

Rainwater Basin Wetland Management District 73746 V Road P.O. Box 8 Funk, Nebraska 68940 303 / 263 3000

> U.S. Fish and Wildlife Service Region 6, Mountain-Prairie Region Division of Refuge Planning 134 Union Boulevard, Suite 300 Lakewood, Colorado 80228 303 / 236 8145

CITATION for this document:

U.S. Fish and Wildlife Service. 2011. Land Protection Plan—Rainwater Basin Wetland Management District Expansion. Lakewood, Colorado: U.S. Department of the Interior, Fish and Wildlife Service, Mountain–Prairie Region. 126 p.

In accordance with the National Environmental Policy Act and U.S. Fish and Wildlife Service policy, an environmental assessment and land protection plan have been prepared to analyze the effects of increasing the acquisition authority of the Rainwater Basin Wetland Management District in central Nebraska.

- The Rainwater Basin Wetland Management District expansion land protection plan describes the priorities for acquiring an additional 14,177 acres in fee-title and conservation easements within the project boundary.
- The environmental assessment analyzes the environmental effects of increasing the acquisition authority of the Rainwater Basin Wetland Management District.

The environmental assessment for this land protection plan is in appendix C.

Note: Information contained in the maps within these documents is approximate and does not represent a legal survey. Ownership information may not be complete.

Contents

Abbreviations	IV
Chapter 1—Introduction and Project Description	1
Project Description.	
Purpose of and Need for the Land Protection Plan	
Fee Title	4
Conservation Easements	
Issues	
Biological Issues	
Socioeconomic Issues	
National Wildlife Refuge System and Authorities	
Related Actions and Activities	
Rainwater Basin Joint Venture	
Partners for Fish and Wildlife Program	
Ducks Unlimited	
Neural Resources Conservation Service	
Nebraska Environmental Trust	
Tri-Basin Natural Resource District	9
Habitat Protection and the Acquisition Process	9
Chapter 2—Area Description and Resources	
Biological Environment	
Climate.	
Climate Change	
Adaptation, Mitigation, and Engagement	
Geologic Resources	
Wildlife	
Cultural Resources	16
Socioeconomic Environment	
Landownership	
Property Tax	
Public Use and Wildlife-Dependent Recreational Activities	
Chapter 3—Threats to and Status of the Resources	21
Effects on the Biological Environment	
Wildlife Habitat	
Threatened and Endangered Species Water and Soil Resources	
Effects on the Socioeconomic Environment	
Population Decline	

Rising Land Prices	
Social Benefits	
Public Use	
Value of the Rainwater Basin Ecosystem	
Unavoidable Adverse Impacts	
Irreversible and Irretrievable Commitments of Resources	
Short-Term Use versus Long-Term Productivity	
Cumulative Impacts	
Past Actions	
Reasonably Foreseeable Future Actions	
Development	
Conservation Efforts	
	-
Chapter 4—Project Implementation	
Land Protection Alternatives	
No Action Short-Term Contracts	
County Zoning.	
Action and Objectives	
Priority Areas	
Management	
Acquisition Alternatives	
Strategic Habitat Conservation and Landscape Conservatio	
Strategic Habitat Conservation and Landscape Conservation	
Biological Planning	
Conservation Design	
Conservation Delivery	
Landscape Conservation Cooperatives	
Coordination	
Summary of Proposed Action	
Distribution and Availability	
·	
Appendices Appendix A List of Preparers and Reviewers	20
Appendix A List of Plants and Animals	
Appendix C Environmental Assessment.	
Appendix D Comments and Responses	
Appendix E Finding of No Significant Impact	
Appendix F Environmental Action Statement	
Appendix G Environmental Compliance CertificateAppendix H Director's Approval	
Appendix I Section 7 Biological Evaluation	
Bibliography	

FIGURES

1 Rainwater Basin Wetland Management District.	3
2 Central flyway's spring migration route.	
3 Sources of nutrients for migrating waterfowl.	
4 Historical (top) and current (bottom) wetland distribution and abundance (blue area) within the Rainwater Basin	
5 Change in county population size in the Rainwater Basin from the 2000 to 2010 census	.18
6 Funds distributed from the National Revenue Sharing program in comparison to national land values, 1972–2009	.23
7 Priority wetland basins for migratory bird use in the Rainwater Basin	.29
8 The elements of strategic habitat conservation.	.30

TABLES

Abbreviations

CCP	comprehensive conservation plan		
CRP	Conservation Reserve Program		
$\mathbf{E}\mathbf{A}$	environmental assessment		
FONSI	finding of no significant impact		
GIS	geographic information system		
Kcal	kilocalories		
LCC	Landscape Conservation Cooperative		
LPP	land protection plan		
NEDOR	Nebraska Department of Revenue		
NEPA	National Environmental Policy Act		
NGPC	Nebraska Game and Parks Commission		
NRCS	Natural Resources Conservation Service		
Service	U.S. Fish and Wildlife Service		
SHC	strategic habitat conservation		
USDA	U.S. Department of Agriculture		
USFWS	U.S. Fish and Wildlife Service		
WPA	waterfowl production area		
WRP	Wetlands Reserve Program		

Chapter 1 — Introduction and Project Description

The Rainwater Basin was once covered by native prairie and was largely isolated from streams and natural drainages. Heavy rains or snow melts would fill the numerous shallow depressions scattered throughout the region. Its geographic location in the mid portion of the central flyway made the Rainwater Basin an oasis of food and rest for millions of birds during their northward migration to their breeding grounds. Waterfowl, shorebirds, and grassland birds would dominate the skies, with raptors following the migration.

Today, the landscape is dramatically changed. The expansive grasslands and numerous wetlands have been replaced with fields of corn and soybeans. Roads traverse the landscape at 1-mile intervals, and small rural communities are scattered within a 10-mile radius of one another. Many of the wetlands have been filled or drained, reducing their numbers to only about 16 percent of their historical level.

The remaining wetlands play an increasingly important role in providing resting and feeding areas for the millions of birds that continue to use the central flyway each spring and fall. However, their function as wetlands has been diminished by sedimentation, nutrient runoff, and reduced water runoff within the watersheds. Waterfowl and shorebirds are forced to crowd into fewer areas and compete for the limited amount of natural food provided by the wetlands.

A Service (U.S. Fish and Wildlife Service) team (appendix A) used a planning process to analyze the impacts of increasing the acquisition authority of the Rainwater Basin Wetland Management District. The team started with an analysis of the area's habitats, species (appendix B), and issues. This LPP (Land Protection Plan) provides a general description of the operations and management of the Rainwater Basin Expansion Project (Rainwater Basin Wetland Management District Expansion Project, as described in the proposed action in the Rainwater Basin Wetland Management District Expansion Project EA (Environmental Assessment)). The EA is presented in appendix C.

Several alternatives were initially considered, and two alternatives were selected for further analysis. The first, alternative A, also called the no-action alternative, considered the consequences of not doing anything. Alternative B considered the positive and negative consequences of increasing the Service's acquisition authority in the Rainwater Basin. After the EA was completed and after the public comment period was over and public comments (appendix D) were incorporated in the analysis, the proposed alternative-increasing the acquisition authority-was chosen and this LPP was developed. The project was found to have no significant impacts on the quality of the human environment; thus, a FONSI (finding of no significant impact) has been completed and signed (appendix E). Other environmental compliance and approval documentation is included in this volume (appendixes F, G, H, I).



A waterfowl production area in late spring.

The Service developed this LPP to provide local landowners, governmental agencies, and the interested public with a general understanding of the anticipated management approaches for the acquisition program. The purpose of the LPP is to present a broad overview of the Service's future management approach to wildlife and associated habitats, public uses, interagency coordination, public outreach, and other operational needs.

The Rainwater Basin Expansion Project will be implemented in the main portion of the Rainwater Basin region of south central Nebraska. Although the Rainwater Basin includes all or portions of 21 counties, the project will be restricted to the 13 counties that currently make up the Rainwater Basin Wetland Management District: Adams, Clay, Fillmore, Franklin, Gosper, Hall, Hamilton, Phelps, Polk, Kearney, Saline, Seward, and York (figure 1).

The region is characterized by low, rolling topography with loess soils. In this region are many shallow wetlands that are an internationally known stopover for migratory birds. Euro-American settlement of the region resulted in the conversion, primarily to cropland, of about 84 percent of the historical wetlands. The remaining wetlands have become increasingly important to the central flyway. Birds from the gulf coast states and Mexico funnel through this region before spreading out across the Prairie Pothole Region and areas further north (figure 2). While here, ducks, geese, and shorebirds use the wetlands for food and resting. Body fat gained while in the Rainwater Basin is needed for successful production on their nesting grounds.

Project Description

This project expands the Service's acquisition authority from its current limit of 24,000 acres to 38,177 acres (table 1). The Service will purchase 9,177 acres in feetitle (0.20 percent of the Rainwater Basin region) and the remaining 5,000 acres in conservation easements (0.11 percent of the Rainwater Basin region). The specific locations of the acquisitions cannot be determined at this time because they depend both on the willingness of landowners to sell and on whether the available wetlands have the characteristics that most influence waterfowl use.

The purposes of the Rainwater Basin Expansion Project are to:

- preserve the landscape-scale ecological integrity of the Rainwater Basin by maintaining and enhancing the hydrology, flora, and fauna of wetlands;
- support the recovery and protection of threatened and endangered species and reduce the likelihood of future listings under the Endangered Species Act;

- provide a buffer against climate change by providing migration habitat for millions of migrating birds;
- increase the amount of natural foods available to support healthy birds on their northern nesting areas; and
- increase the social benefits of wetlands, such as increased water quality, flood control, hunting, and bird watching.

Table 1. Wetland Acquisition Authority within the

Rainwater Basin Wetland Management District				
Prior Authorization Acres*	Additional Acres Approved	New Authorization Acres		
24,000	9,177	33,177		
	6,500			
	2,677			
	5,000	5,000		
	2,500			
	2,500			
		38,177		
	Prior Authorization Acres*	Prior Authorization Acres*Additional Acres Approved24,0009,1776,5002,6775,0002,500		

* Prior authorization did not distinguish between fee-title and easement acquisition.

Purpose of and Need for the Land Protection Plan

The Service began protecting wetlands with fee-title acquisition in 1962 to maintain the Rainwater Basin as an important stopover and breeding habitat for millions of migratory birds. NGPC (Nebraska Game and Parks Commission) took the same approach. All properties were purchased from voluntary sellers.

In most situations, it was the owners of the deeper, wetter portions of the individual wetland basins who were willing to sell their land to the Service. Many surrounding owners of the remaining portion of a wetland chose to retain ownership and farm their portion during drier years. This split ownership greatly reduced the effectiveness of the publicly owned portion of the wetland. This is because a drained wetland that has only a small portion in private ownership cannot be effectively restored without purchasing the privately held portion. For example, a 200-acre drained wetland with 180 acres in public ownership and 20 acres in private ownership remains effectively drained until the last 20 acres are purchased. These generally small, privately owned tracts connected to publicly owned wetlands are referred to as "roundouts."

Now, nearly 50 years after the Service began protecting wetlands with fee-title acquisition, only 8.5 percent (18,067 acres) of the historical wetland acres

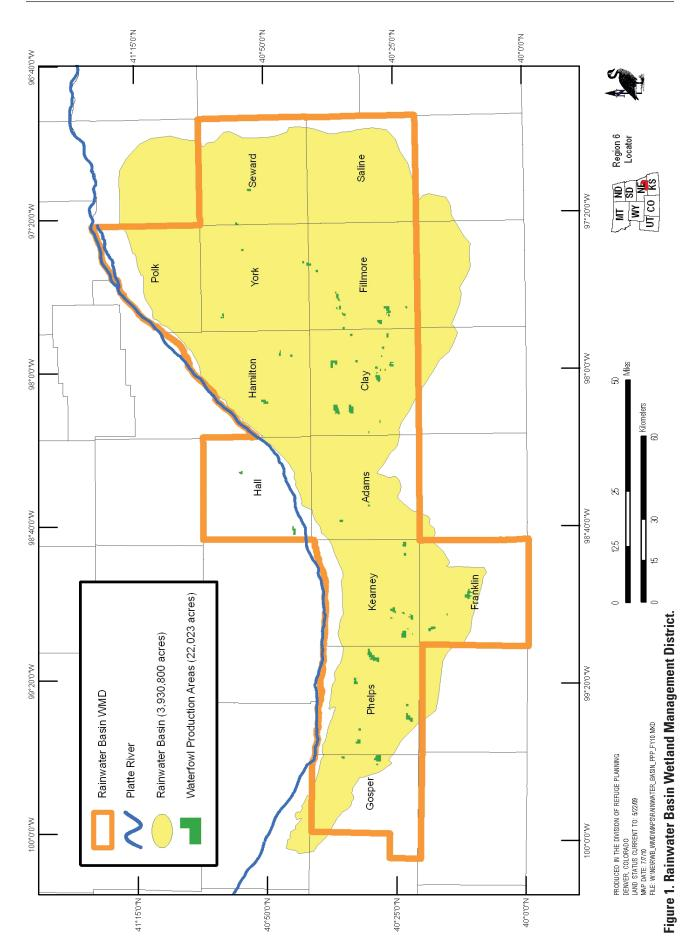




Figure 2. Central flyway's spring migration route.

in the Rainwater Basin are in public ownership. Public wetland areas (State and Federal) are represented by 90 distinct properties containing all or portions of 168 wetlands, or about 1.5 percent of the 11,000 historical wetlands (USFWS, Grand Island GIS Shop, unpublished).

The partners of the Rainwater Basin Joint Venture (see Related Actions and Activities) examined wetland acres in private ownership that may hamper the ability to manage wetlands owned by the Service or NGPC. The partners also examined the nutritional and energetic needs of all waterfowl while staging in the region. The determination of the total additional acres needing protection in the Rainwater Basin is based on this collaborative work.

FEE TITLE

Taking into consideration the factors described above, the Rainwater Basin Joint Venture projected that an additional 7,790 wetland acres need to be purchased in fee title by all partners. The Service will strive to acquire 6,500 of these wetland acres. The required upland buffer around these wetlands is estimated to be 2,677 acres. Ownership of properties purchased with the authorization of this proposal would be held by the Service as part of the National Wildlife Refuge System. The properties would be managed as WPAs (waterfowl production areas).

Fee-title acquisition will focus on two types of wetland properties. The primary focus will be on portions of privately owned wetland roundouts that share a boundary with wetland areas already owned by the Service. The secondary focus will be on large wetlands that can serve as a core wetland within a complex of smaller, privately owned wetlands.

Currently, 38 WPAs need additional land acquisition in order to complete Service ownership of the properties' hydric or wetland soil. Adjoining roundout property, which represents a significant portion of the total wetland area, will need to be purchased in fee title to allow full management of the wetland. Adjoining wetland portions that represent a small portion of the wetland and do not substantially affect management on the Service's portion could be protected with conservation easements. Most privately owned properties that could serve as core wetlands within a wetland complex are currently drained and would be more difficult to purchase. Both of these acquisition approaches would have a positive effect on bird use within the local area.

CONSERVATION EASEMENTS

The Rainwater Basin Joint Venture determined that an additional 9,239 acres of wetlands need to be protected by perpetual easements (Andy Bishop, coordinator, Rainwater Basin Joint Venture, Nebraska; personal communication; May 12, 2010). The Service will strive to acquire 2,500 wetland acres and 2,500 upland buffer acres through conservation easements.

Easements purchased by the Service will be grassland-wetland easements that would require the upland to be in permanent grassland. The easement would restrict commercial and residential development, but would allow the landowner to use the property for haying, grazing, and recreation. Allowing access to the property will remain a landowner's right.

The Rainwater Basin Wetland Management District has administered 31 conservation easements within the region before 2009. Eight of these easements are within the Rainwater Basin, but only one has significant wetland habitat for migratory birds. Since 2009, the Service has acquired five additional grasslandwetland conservation easements within the Rainwater Basin. Those easements, acquired under the current land acquisition authority, follow the same guidelines that will be acquired through this project.

The NRCS (Natural Resources Conservation Service) is expected to be the dominant partner with the Service in obtaining perpetual easements under its WRP (Wetlands Reserve Program). In 2010, the WRP launched a pilot project that allows landowners to sell a WRP easement, with the buyer retaining the right to graze the property with only minimal restrictions. The reason for allowing grazing is that it helps to keep wetlands in an early successional, seed-producing state, making it more valuable to migrating birds.

WATERFOWL NUTRITIONAL NEEDS

The Rainwater Basin is internationally recognized for its importance as a migration stopover. Birds in migration have additional nutrient demands, not only for the migration itself but to reach a body condition needed for egg production (Devries et al. 2008).

Historically, the Rainwater Basin has provided migrating birds with natural foods from thousands of shallow wetlands. It is impossible to estimate how much food these wetlands provided for waterfowl hundreds of years ago, but recent research into the nutrient value of common native wetland plants documents their high value.

The Rainwater Basin Joint Venture has used data on the energetic needs of ducks and other waterfowl as well as the number of bird-use days in the Rainwater Basin to estimate that migratory waterfowl need a total of 15.6 billion Kcal (kilocalories) from both natural and agricultural sources during their stay in the region (Rainwater Basin Joint Venture, unpublished report, 2010).

The conversion of wetlands and grassland to cropland has caused migrating waterfowl to feed heavily on waste grain (top chart in figure 3). Although waste grain meets the caloric requirements of waterfowl, it does not provide the amino acids and minerals they need.

One of the goals of the Rainwater Basin Joint Venture is to increase the amount of available energy for waterfowl from natural, nonagricultural foods to 4.4 billion Kcal, or 28 percent of their diet (Rainwater Basin Joint Venture, unpublished report). A 2004 GIS (geographic information system) assessment of available wetland habitat and food indicated that, given their current number and condition, the region's wetlands are capable of only providing 13.6 percent of the birds' dietary needs (USFWS, Grand Island GIS Shop, unpublished).

Aside from the loss of wetlands, remaining wetlands with altered hydrology or no management for wildlife are more prone to developing dense stands of late-successional plants, such as reed canary grass, cattail, and bulrush. Research suggests that wetlands dominated by late-successional plants can provide only about one-tenth of the kilocalories (0.025 million Kcal/acre) of wetlands in an early-successional stage (USDA, NRCS 2008).

The lands acquired under the LPP will contribute to meeting the nutritional needs of migratory birds as determined by the Rainwater Basin Joint Venture. Better vegetation management at existing wetlands and an increase in the number of wetlands providing natural foods are required. The bottom chart in figure 3 shows where future wetland foods will come from. Acquisition and management of additional wetlands would increase the projected contribution from public wetlands from 5.8 to 21.3 percent. This action would provide the greatest amount of increased nutrition with the fewest number of additional acres.

Purchases and associated management of easements would need to be increased to provide 10.2 percent of

needed calories. Short-term wetlands are those that have less than 99-year easements or land use contracts. These wetlands would be expected to provide almost 5 percent of needed calories. Privately owned wetlands that have no protection would be expected to continue to provide 6 percent of the wetland foods.

Issues

Two public scoping meetings were held in Clay Center and Holdrege, Nebraska, in January 2011. Public comments were taken at these scoping meetings to identify issues to be analyzed during the environmental review of the proposed action. Approximately 39 landowners, citizens, and elected representatives attended the meetings. Additionally, 16 letters providing comments and identifying issues and concerns were received.

The Service's field staff contacted local government officials, other public agencies, and conservation groups that have expressed an interest in and a desire to provide a sustainable future for wetlands in the Rainwater Basin region. Approximately 170 fact sheets were mailed out, and project information was also made available at the Rainwater Basin Wetland Management District and regional planning Web sites.

Many of the comments received were about the biological needs of waterfowl and socioeconomic issues. Comment topics are summarized below.

BIOLOGICAL ISSUES

- Concern about past and future loss of wetlands within the Rainwater Basin
- Concern about providing adequate habitat for spring migration
- Concern about the value of the region for migrating birds and the need to protect declining species
- Concern that farm programs and increased interest in biofuels may cause loss of the remaining unprotected wetlands
- Concern that the energetics model used to determine the number of proposed acquisition acres is not a valid or accurate model
- Concern that wetlands in public ownership are not being managed for the benefit of all wildlife, including pheasants

SOCIOECONOMIC ISSUES

- Concern that land protection discourages or negatively affects economic activity in the area
- Concern about the loss of taxes paid to the county, and that these lost taxes will place a greater burden on local taxpayers

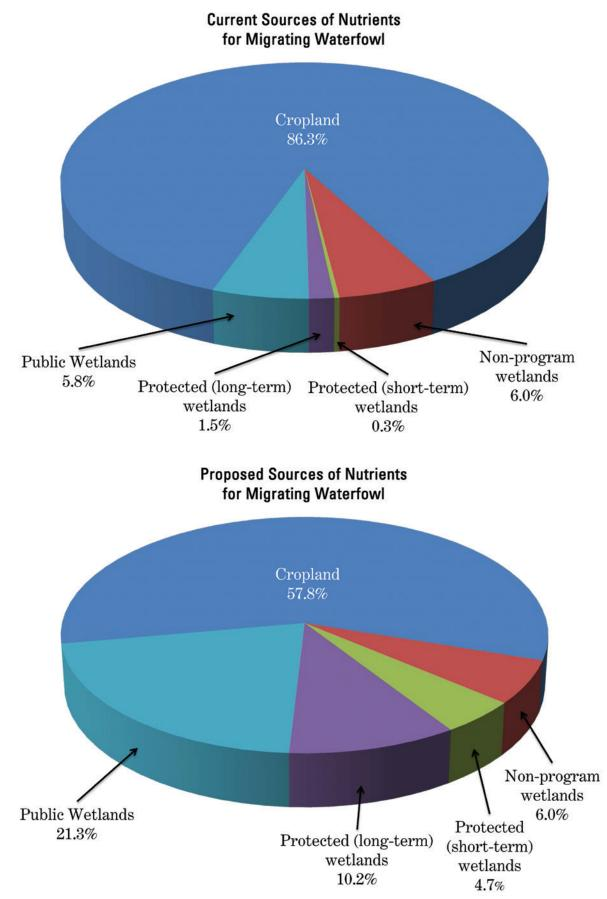


Figure 3. Sources of nutrients for migrating waterfowl.

- Concern that acquisition may drive up land prices
- Concern that transition from privately owned farmland to public ownership will decrease the human population and support for schools, roads, and other services
- Concern that local governments should be given more authority to approve or disapprove land acquisitions and to determine the use of public property
- Concern that funding should be made available to compensate landowners for their privately owned wetlands
- Concern that the Service should work with landowners to enhance wetlands on private property

The Service incorporated these issues into the draft Environmental Assessment (appendix C) during the spring of 2011. The Service released the draft EA and LPP on May 31, 2011, for a 30-day public review period. This period was extended 2 weeks until July 15, 2011, allowing a 45-day public review period. All comments received were incorporated into the administrative record. A majority of comments were supportive in nature and recognized the benefits that wetlands provide to wildlife as well as local communities. Comments received that were substantive in nature were incorporated in the EA and were responded to in appendix D.

ISSUES NOT SELECTED FOR DETAILED ANALYSIS

At one of the scoping meetings, the accuracy of the energetics models was called into question. No detailed analysis of this issue was performed for this environmental assessment. This model clearly assumes that the data used to estimate the energetic needs of waterfowl within Rainwater Basin came from a large amount of research not specific to this area. For example, the energetic value (Kcal) of a particular wetland plant studied in another part of the country is assumed to have an energetic value similar to that of the same plant species within the Rainwater Basin. The validity of this assumption is currently unknown and would require site-specific research. The energetic value given to plants in the Rainwater Basin, however, represents the best information available. Information from the energetic model has helped the Service to better understand the importance of the Rainwater Basin for migratory waterfowl, not just as a resting area but also as a source of amino acids and minerals.

The issue of land management on WPAs is addressed only in general terms in this document. Land management actions depend on a large number of variables, including existing vegetative conditions, site-specific objectives, past management actions, seasonal weather conditions, and other planned management actions. In addition, the wetland management district in 2007 developed a CCP (Comprehensive Conservation Plan) (USFWS 2007) for Service lands within the Rainwater Basin that outlined and analyzed land management actions.

A common concern that was expressed by the public pertains to wetland grazing and pheasant habitat. The Rainwater Basin Wetland Management District commonly receives comments that the Service does not do as much as it could to increase pheasant populations. Although pheasants are recognized as part of the diversity provided by WPAs, the pheasant is a State-managed species and not a Service responsibility. The purpose of the wetland management district, as described in the Migratory Bird Hunting and Conservation Stamp Act, is to manage migratory birds.

National Wildlife Refuge System and Authorities

The mission of the National Wildlife Refuge System is to administer a national network of lands and waters for the conservation, management, and, where appropriate, restoration of fish, wildlife, and plant resources and their habitats within the United States for the benefit of present and future generations of Americans.

Lands acquired under the proposed action will be administered as part of the Refuge System in accordance with the National Wildlife Refuge System Administration Act of 1966 and other relevant legislation, executive orders, regulations, and policies.

Conservation of additional wildlife habitat in the Rainwater Basin region will also continue to be consistent with the following laws, policies, and management plans:

- Migratory Bird Treaty Act (1918)
- Migratory Bird Conservation Act (1929)
- Migratory Bird Hunting and Conservation Stamp Act (1934)
- U.S. Fish and Wildlife Act (1956)
- Land and Water Conservation Fund Act (1965)
- North American Wetlands Conservation Act (1968)
- Endangered Species Act (1973)
- North American Waterfowl Management Plan (1994)
- National Wildlife Refuge System Biological Integrity, Diversity, and Environmental Health (2001)
- Migratory Non-Game Birds of Management Concern in the U.S. (2002)

Related Actions and Activities

The Service is working with other public and private entities to maintain wildlife habitat within the Rainwater Basin region. Many organizations in Nebraska have recognized the ecological significance of the region and the need to promote conservation in concert with production agriculture. Wetland acquisition and restoration has been done by the NGPC, NRCS, Ducks Unlimited, and The Nature Conservancy. Local natural resource districts have worked closely with conservation partners to maintain a balance between wetland habitats and agriculture.

As described above, the wetland management district developed a CCP in 2007 (USFWS 2007) for Service lands within the Rainwater Basin. The document identifies land management activities planned by the Service through 2022. Additional land acquisition was identified as an important need in the draft CCP sent out for public comment and the subsequent final document.

RAINWATER BASIN JOINT VENTURE

The Rainwater Basin was identified as a habitat of major concern by the North American Waterfowl Management Plan, which established a focus area for a joint venture (NAWMP 1986). Partners involved in the formation of the joint venture included the Service, the NGPC, Ducks Unlimited, the NRCS, Little Blue Natural Resource District, and the National Audubon Society. Its current partners include many of these same organizations along with other natural resource districts, The Nature Conservancy, and private landowners.

The Rainwater Basin Joint Venture is currently in the process of rewriting its Implementation Plan (Gersib et al. 1992). The newer version is expected to recommend the acquisition of an additional 20,000 acres (about 60 percent of which would be perpetual easements). One proposed strategy is to develop working landscapes, which would involve the purchase and restoration of wetlands and grasslands, with the property being resold to the private sector once a conservation easement has been established. The easement would allow livestock grazing and dryland haying, but no farming. The landowner would retain the right to allow public access to the land. This approach would protect wetlands, restore grasslands, and provide agricultural income to the landowners.

PARTNERS FOR FISH AND WILDLIFE PROGRAM

The PFW (Partners for Fish and Wildlife Program) is administered by the Service. It provides financial and technical assistance and works cooperatively

with landowners to voluntarily restore and enhance wildlife habitat on private land. The program was implemented in Nebraska in 1991 and has been growing ever since. Since the early 1990s, approximately 400 projects have been accomplished statewide, resulting in a substantial amount of habitat restored for Federal trust species (i.e., migratory birds and threatened and endangered species). In Nebraska, the predominant wetland restoration and enhancement techniques involve restoring the natural hydrology through the blocking of drains, breaking tiles, filling in concentration pits, removing sediment, installing grass buffers, installing fences along stream corridors, and addressing problems throughout the watershed. Wetland enhancement activities include working with the landowners to better manage the wetland through the use of grazing, having, discing, and burning. Upland and riparian areas are restored and enhanced through the installation of cross fencing, the provision of alternative sources of water, and the development of grassland/grazing management plans. Prairie restoration along the central Platte River involves the conversion of cropland to a high-diversity mixture of locally harvested native grasses and forbs, ranging from 100 to 200 species.

DUCKS UNLIMITED

Ducks Unlimited has long considered the Rainwater Basin an important focus area for wetland conservation efforts. Its goal is to secure a base of wetland complexes to restore the region's function for waterfowl. In 2002, it began acquiring the Verona Complex in the central portion of the Rainwater Basin. Much of this property, including both the wetland and the surrounding upland, has required restoration. Ducks Unlimited's Rainwater Basin initiative uses multiple approaches, consisting of land acquisition, wetland restoration, and wetland management, as well as working to change public policy. The land acquisition portion involves the purchase of land containing existing or restorable wetland habitat. Once Ducks Unlimited has restored the wetlands, the property may be sold to a public agency or to a private buyer with a conservation easement in place. The proceeds from the sale are then used to repeat the process.

NEBRASKA GAME AND PARKS COMMISSION

NGPC continues to work toward acquisition, restoration, and management of Rainwater Basin wetlands. Currently, it owns approximately 6,700 wetland acres. Its philosophy of acquisition, restoration, and management of its lands mirrors that of the Service. NGPC also faces the problems of split ownership and is working toward acquiring roundouts to improve the functionality of its wetlands.

NGPC developed the Nebraska Legacy Plan (Schneider et al. 2005), which is Nebraska's "Comprehensive

9

Wildlife Conservation Strategy"; such plans are required by Congress for all States. The plan was developed by a partnership team made up of 20 Federal and State agencies, nongovernmental organizations, and the Ponca Tribe of Nebraska. This document has become the guiding document for conservation groups throughout the State.

The plan identifies the Rainwater Basin as a biologically unique landscape. Key concerns identified for this region include the spread of invasive species, conversion of natural habitats, alteration of grazing and burning regimes, and drainage and sedimentation of existing wetlands.

NATURAL RESOURCES CONSERVATION SERVICE

The NRCS is one of the major partners in wetland conservation in the region. Most of its recent work has been associated with the national Wetlands Reserve Program, a voluntary program to restore wetlands. The program has three options for landowners: permanent conservation easements, 30-year conservation easements, or a simple cost-share restoration agreement. Lands that are enrolled in a conservation easement have both the wetland and the surrounding upland restored. Within the Rainwater Basin, Wetlands Reserve Program contracts scattered across the Rainwater Basin Wetland Management District have restored and protected approximately 7,077 acres (Randy Epperson, program manager, Natural Resource Conservation Service, Nebraska; personal communication; 2011).

Recently, the NRCS granted a variance to the Wetlands Reserve Program within Nebraska. This variance would allow sellers of conservation easements to retain grazing rights. The variance is based on the fact that grazing is a critical, natural process in sustaining shallow, playa wetlands.

In 2010, because of the intense agricultural and wetland drainage within the Rainwater Basin, the Nebraska office of NRCS approved an application that requested a variance to allow center pivot irrigation equipment to traverse portions of wetlands and uplands that are protected under the Wetlands Reserve Program. However, numerous wetlands remain drained and without conservation protection because farmers need to run one or more pivot wheels across a wetland, which is generally not allowed under the Wetlands Reserve Program.

The Farm Service Agency, with technical assistance from the NRCS, administers the CRP (Conservation Reserve Program) which emphasizes support for working livestock-grazing operations, enhancement of plant and animal biodiversity, and short-term (10–15 year) protection of grassland that is under threat of conversion to other uses. Participants voluntarily limit future development and cropping uses of the land. At the same time, participants retain the right to conduct common livestock-grazing practices and operations related to the production of forage and seeding, subject to certain restrictions during nesting seasons of bird species that are in significant decline or are protected under Federal or State law.

NEBRASKA ENVIRONMENTAL TRUST

By a vote of the people, the Nebraska Environmental Trust was established in 1992, which uses 44.5 percent of the State's lottery proceeds for the purpose of conserving, enhancing, and restoring natural physical and biological environments across the State. During its 19year existence, millions of dollars have been provided toward conservation of wetlands within the Rainwater Basin region. The projects funded by the trust have included fee and easement acquisition, restoration, research, monitoring, and public outreach projects.

TRI-BASIN NATURAL RESOURCE DISTRICT

The Tri-Basin Natural Resource District, located in the western portion of the Rainwater Basin, currently owns and manages a large wetland as well as two conservation easements that protect privately owned wetlands. Furthermore, an imposed moratorium on groundwater development has prompted the district to begin exploring ways to reduce groundwater use and to increase groundwater recharge. One such means would be water banking, in which water allocation from one area would be transferred to another area. This type of program leads the way to having drained wetlands restored, while marginal farm lands are taken out of irrigation. Other natural resource districts within the Rainwater Basin are also looking at ways to better manage groundwater use for agriculture.

Habitat Protection and the Acquisition Process

Wetland habitat protection will occur through fee-title purchases and conservation easements. It is the longestablished policy of the Service to acquire minimum interest in land from willing sellers in order to achieve habitat acquisition goals.

The acquisition authorities for the proposed expansion are the Migratory Bird Hunting and Conservation Stamp Act of 1934, also known as the Duck Stamp Act (16 U.S.C. 718-718h; 48 Stat. 51, as amended), the North American Wetlands Conservation Act (16 U.S.C. Sec. 4401), and the Land and Water Conservation Fund Act of 1965 (P.L. 88-578, Title 16). The Migratory Bird Hunting and Conservation Stamp Act money used to acquire property is received from Duck Stamp revenue. The North American Wetlands Conservation Act funds are from congressional appropriations, Migratory Bird Treaty Act fines, and various Federal accounts. The Land and Water Conservation Fund is derived primarily from oil and gas leases on the Outer Continental Shelf, motorboat fuel tax revenues, and sale of surplus Federal property.

There may also be additional funds for the acquisition of lands, waters, or interest therein for fish and wildlife conservation purposes through congressional appropriations, donations from nonprofit organizations, and other sources.

The basic considerations in acquiring interest in property are the biological significance of a wetland, the feasibility of restoring wetland habitat, and landowner interest in the program. Fee-title acquisition will focus on two areas: wetland portions that adjoin properties in fee title by the Service, and larger semipermanent wetlands located within a wetland complex of smaller seasonal wetlands. These properties, once acquired, will be managed as WPAs.

Conservation easements will be purchased in perpetuity on privately owned property containing smaller wetlands that are located in cropland and grassland. The easements will protect the wetlands from being drained or filled. Surrounding upland buffer areas under easement will be planted and remain in grass. All other property rights, including grazing, haying, and public access will remain with the landowner.

Purchases will occur with willing sellers only and will be subject to available funding.

Chapter 2 — Area Description and Resources

This chapter describes the biological, cultural, and socioeconomic resources of the Rainwater Basin.

Biological Environment

This section discusses climate; climate change; adaptation, mitigation, and engagement; geological resources; habitat; and wildlife species of the Rainwater Basin.

CLIMATE

The region's climate is semiarid, with annual precipitation ranging from 21 to 28 inches from the west to the east. Annual evaporation for small bodies of water averages 46 inches, and about 77 percent of that amount is lost from May through October. Most of the precipitation occurs in the springtime and during summer thunderstorms. Heavy rains fill the wetlands, but quickly dry in a matter of a few weeks. Wind scouring of wetland bottoms has removed the finer silts and loam soils, while the heavier silt clays remain in the wetland bottoms. In some wetlands, the impervious clay layer that has formed extends as deep as 72 inches.

CLIMATE CHANGE

Current climate change projections for the Great Plains are for warmer temperatures and increased precipitation. The increase in precipitation is expected to be quite variable across the Great Plains, although it is expected to be less than what is needed to offset the anticipated increase in temperatures. The result will likely be warmer, drought-like conditions. Intense precipitation events are projected to increase, causing more flooding, runoff, pollution, and soil erosion problems; however, droughts are also expected to occur more frequently. The problems caused by climate change will be further compounded by invasive species that will be able to adapt quickly to fluctuating extreme water conditions.

ADAPTATION, MITIGATION, AND ENGAGEMENT

The Service's strategic response to climate change involves three core strategies: adaptation, mitigation, and engagement (USFWS 2009). Through adaptation, the impacts of climate change on wildlife may be reduced by conserving resilient habitats. The Rainwater Basin Expansion Project will provide an anticipatory,



Mallards using a partially thawed wetland during their annual spring migration.

rather than a reactive, response to climate change. As preserving migratory corridors becomes increasingly important, the Rainwater Basin will continue to provide a critical stopover area for shorebirds and waterfowl within the central flyway.

Waterfowl use of the area may increase significantly because most of the precipitation in the region occurs in early spring and because precipitation events are expected to be more intense in the future. Another factor that may play a significant role in bird use will be the anticipated decline in precipitation and wetlands in other portions of the country.

Carbon sequestration is one of the key elements of mitigation. The Rainwater Basin Expansion Project will have a mitigating effect on climate change by capturing carbon. Wetlands that are currently drained and being farmed at the time of purchase will be restored to wetland habitat. Surrounding upland buffer areas will be restored to native warm-season grasses and forbs. Because native prairie vegetation stores carbon in its deep fibrous roots, with approximately 80 percent of the plant biomass located below ground, a large amount of carbon is expected to be sequestered.

Engagement involves cooperation, communication, and partnerships to address the conservation challenges presented by climate change (USFWS 2009). The Rainwater Basin Expansion Project will serve as a model for engagement by working with farmers and landowners; nongovernmental organizations such as The Nature Conservancy, Ducks Unlimited, and Pheasants Forever; State and local agencies such as the NGPC and local natural resource districts; and Federal agencies, including the NRCS.

GEOLOGIC RESOURCES

The Rainwater Basin lies in the flat to gently rolling, mixed-grass, loess plains of south-central Nebraska. This area is geologically new and has not developed a complete system of streams to drain surface water. It is from this characteristic that the area received its name: Rainwater Basin.

Wind-deposited Peorian Loess occurs extensively across the basin and has been stable for about 10,000 years (Keech and Dreezen 1959). Upland soils that formed in wind-deposited material include Crete, Hastings, Holdrege, Hord, and Uly (Kuzila 1984). These soils are suitable for farming, and about 80 percent of this land is planted with crops.

The shallow, flat depressions formed predominantly by wind scouring are often referred to as playa wetlands because of their formation process and ephemeral nature (water levels lasting for a brief time). Radiocarbon dating indicates the wetlands were created near the end of the ice age, 20,000 to 25,000 years ago. Some depressions may have been enlarged and new ones created as recently as 3,000 years ago (Farrar 1996). Over thousands of years, minute clay particles accumulated in the bottoms of the depressions, allowing water to pond above the soil surface. The impervious clay layers are 6 to 72 inches thick. The wetland soils are predominantly Butler, Fillmore, Scott, and Massie (Kuzila and Lewis 1993, Kuzila 1994).

HABITAT

History of Land Development

According to a large wetland survey conducted in 1984, approximately 4,000 wetlands that covered over 100,000 acres once existed in the Rainwater Basin (Schildman and Hurt 1984). More recent soil surveys, however, estimate that the original number of wetlands was much higher and covered about twice that number of acres.

The upland soils of the Rainwater Basin, in contrast with the thick clays in the wetland depressions, are very productive silts and loams. At the end of the 1800s, this rich soil was being cultivated, and by the 1910s, larger wetlands were being converted to cropland. In the 1950s, irrigation canals and large-volume wells expanded the use of gravity-flow irrigation, causing smaller wetlands to be filled and their watersheds to be reshaped.

With the expansion of gravity-flow irrigation, water concentration pits were constructed to collect irrigation runoff at the lowest parts of the fields in areas that would normally be wetlands. The pits were an effective way to both drain a wetland and gain excavated material to fill the remaining portion of the wetland. The use of concentration pits was extensive. The Service identified 11,859 concentration pits totaling 7,506 acres within the Rainwater Basin in 2004 (USFWS, Grand Island GIS Shop, unpublished). Their water storage capacity is estimated to be about two-thirds of the region's historical wetland storage capacity.

In the early 1970s, the loss of wetlands was further accelerated with the development of center pivot irrigation technology. Pasture ground containing wetlands was broken up, drained, and combined with other existing cropland to form large (160-acre) fields that would support center pivots. The 2004 assessment estimated that only 16 percent (1,693) of the historical wetlands in the area retained some wetland function. Those wetlands total about 38,500 acres.

The conversion of what was once pastureland to cropland has not only affected water quality from runoff, it has effectively reduced the number of livestock that are available for grazing the remaining wetlands. Wetlands that once supported livestock grazing and that once remained open for waterfowl have become choked with cattail and bulrush.

Since the advent of industrial farming in the region, most of the wetlands in the area have been intentionally leveled or have been filled with culturally accelerated sediment. Nearly all of the remaining wetlands have been affected by surrounding land use. One of the more serious problems is the reduction of the ability of the watersheds to provide enough water to allow the wetlands to function naturally. As more upland has been converted to cropland, sedimentation caused by runoff has increased. In the last 40 years, the use of chemicals and fertilizers in crop production has brought pesticides and high levels of nutrients into the wetlands.

Wetlands in larger watersheds used to retain water on a semipermanent basis. Now with reshaping of the landscape, creation of roads and ditches, sedimentation, and cultivation practices, even unaltered wetlands cannot function properly and most of them are retaining water for shorter and shorter periods.

Past Wetland Protection and Land Use within Watersheds

Wetland drainage and conversion is the main threat to the Rainwater Basin wetlands. Over the past decade, wetland loss from drainage and filling has been extensive. Wetland drainage was widespread even before efforts were made to determine the number of wetlands that existed in the region.

Estimates of the number of historical wetlands are based primarily on soils maps, which show the extent of hydric soils on the landscape. Using this method, the estimate is that there were 11,000 historical wetlands totaling 204,000 acres (USFWS, Grand Island GIS Shop, unpublished). GIS analysis and high-resolution aerial photography now allow for an accurate measure of wetland acres. Current estimates are that 38,500 acres of wetlands remain. The number of functional wetlands has declined to 1,693 (2004 data, USFWS, Grand Island GIS Shop, unpublished). This is about 16 percent of the historical number.

Each year, the slow degradation of wetlands continues. Shallow depressions that are being farmed are slowly filling with sediment from the adjacent uplands. In addition, years of farming and pesticide application have adversely affected native vegetation and invertebrates. Farming practices such as no-till farming reduce the amount of soil erosion, but may also reduce the amount of water runoff reaching the depression.

Most of the larger wetlands have been fully or partially drained. Those that have retained some functionality are slowly being subjected to the same forces as the smaller depressions: sedimentation, agricultural chemical runoff, and decreased surface water running into the wetland. Years of no farming or grazing encourage invasion by reed canarygrass, cattail, bulrush, and trees. In general, lack of grazing, burning, and disturbance greatly reduces the value of the wetland for migratory birds. Wetlands that retain a higher level of functionality still capture enough of the watershed's runoff to provide aquatic vegetation, invertebrates, and water for migrating birds, but these remaining wetlands are being subjected to the same adverse effects as the more disturbed wetlands.

Many of the problems affecting the wetlands go beyond what is happening directly within a wetland to the surrounding land uses. These problems include intense cultivation, land leveling, large livestock confinement areas, and lack of grazing livestock.

Cultivation of upland areas increases soil erosion and sedimentation of wetlands, a process that has been going on in some areas for more than 150 years. Runoff and erosion also transport pesticides and excessive levels of nutrients to the wetlands. In some larger watersheds, seasonally heavy rains occur with enough intensity that residual cornstalks are transported to ditches and waterways. Restoration work on these wetlands often includes sediment removal, especially near the fluvial area of waterways.

As discussed earlier, land leveling began with the conversion from dryland farming to gravity-flow irrigation. Effective gravity-flow irrigation requires a uniform, gentle slope across the field to allow water released on the upper end of the field to flow gently toward the lower end. With this method, any wetland or depression in the middle of the field that pooled water is filled. The common practice was to dig large water concentration pits to collect any water that reached the lower end of the field. Soil material removed from the pit was used to fill the remaining portion of the wetland to allow more area for farming. The result of this practice was that only the larger wetlands that could not be economically filled or drained remained as wetlands.

An additional threat to some of the wetlands is nutrient and waste runoff from large livestock confinement areas. Both economic conditions and the availability of cheap corn for feed encouraged the development of these facilities. Many were built on poorer, steeper land, often in close proximity to a wetland. Animal waste from these operations is hauled to surrounding fields. Although State regulations control most of the contaminant concerns, runoff from heavy rain events as well as operator violations sometimes carry waste and chemicals to wetlands. Since the wetlands are within a closed drainage, the nutrients and pollutants are not flushed out but instead accumulate within the wetlands.

The functioning of many of the remaining wetlands has deteriorated. Sedimentation has resulted in reduced water depth, loss of portions of the watershed's runoff has shifted wetlands toward more seasonal water retention, aquatic vegetation has increased, and, with the absence of grazing livestock, the wetlands have become choked with monotypic stands of cattail, bulrush, and reed canarygrass.

The conversion of wetlands and grassland has also caused birds to concentrate into fewer areas, increasing the risk of disease outbreaks and competition for natural foods. Waste grain has replaced much of the natural foods in waterfowl diets. Although corn meets the caloric requirements, it is deficient in many of the nutrients found in natural foods (Baldassare and Bolen 1994, Krapu et al. 2004).

There are many factors driving the continued conversion of wetlands within the Rainwater Basin. The assumption is that the wetlands that were easy and economically feasible to drain have already been drained and converted. Each year, however, additional wetlands are lost. Some of the common causes for the continuing loss of wetlands are changes in Farm Bill regulations, commodity prices, increased crop insurance subsidies, and new irrigation and farming technologies. Commodity prices and crop insurance serve as a safety net for farming the more risky lands. New irrigation technologies allow for chemigation, control of water delivery, and easier access across wet areas and steeper slopes. No-till farming allows for more economical farming in more arid areas than was possible in years past. In recent years, impending moratoriums on groundwater development have stimulated developers and producers to convert more land to cropland.

Property taxes, low livestock prices, and low production rates from dryland farming cause landowners to continually look for ways to make every acre financially productive, reducing the incentive to keep a privately owned wetland.

Current Protection Status

Service acquisition has focused on purchase and protection of the larger wetlands. Over the decades, as the smaller surrounding wetlands have been lost, the wetlands purchased by the Service have become isolated. In some portions of the Rainwater Basin, acquisition needs to focus on protecting the smaller wetlands that make up a complex, while in other portions a larger core wetland needs to be restored in order to create a complex. Figure 4 shows the change in spatial distribution of wetlands throughout the region (USFWS, Grand Island GIS Shop, unpublished).

Aerial surveys were conducted every spring from 2000 to 2008 by the Rainwater Basin station biologist to document the amount of migratory bird habitat available. A total of 17,984 acres of public wetlands was surveyed. The average amount of habitat containing water during this 8-year period was 5,582 acres. This means that an average of 32 percent of the public wetland acres were suitable migration habitat. Some of those wetlands that provided suitable habitat were supplemented with groundwater pumped by the Rainwater Basin Wetland Management District and the NGPC.

Groundwater In most areas of the Rainwater Basin, groundwater has little or no influence on wetland water levels. The majority of the groundwater in the region is located more than 50 feet underground and in some areas the groundwater is more than 400 feet deep. One area east of the Tri-County canal has groundwater levels that are less than 50 feet deep due to artificial groundwater mounds that have developed near the surface (Ekstein and Hygnstrom 1996).

The use of center pivot irrigation in the region since the early 1970s has placed a lot of demand on the groundwater underlying Rainwater Basin. Irrigation, compounded by extensive drought, has caused the State legislature to pass legislation to help control groundwater declines. Only the extreme western edge of the Rainwater Basin Wetland Management District lies within an over-appropriated natural resource district. Some of the natural resource districts located within the Rainwater Basin, however, have placed a moratorium on new wells and are requiring stricter monitoring of pumping.

The Rainwater Basin wetlands contribute to groundwater recharge. Percolation occurs as macropore flow through desiccation cracks that form during dry conditions (Wilson 2010). However, soil percolation decreases as the clays expand and the desiccation cracks close (Wood 2000, Wilson 2010). Research from playa lakes in Texas and New Mexico has shown similar recharge characteristics (Wood 2000).

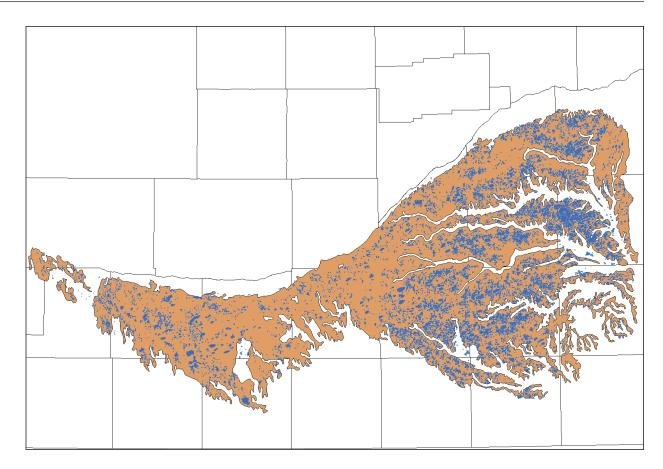
Artificially pumping groundwater into the wetlands has made a dramatic difference in the amount of available habitat on WPAs. The average amount of suitable habitat for WPA wetlands that were not pumped was 22 percent of the total wetland acres. For WPA wetlands that were pumped, the average amount of suitable habitat was 39 percent of the total wetland acres.

WILDLIFE

Rainwater Basin serves as a critical resting and feeding area for millions of waterfowl during spring migration. It is estimated that 7.5 million ducks and 2.1 million geese use the area each spring. Gersib et al. (1989) documented that 50 percent of the mid-continent mallards and 30 percent of the continental northern pintails migrate through the area during the spring. Nearly 90 percent of the mid-continent population of greater white-fronted geese has been documented to use this region during their spring migration.

A total of 329 species of birds has been observed within the Rainwater Basin, including 41 species of shorebirds and 35 species of waterfowl. Between 200,000 and 300,000 shorebirds migrate through the area in the spring. Common grassland species include northern harrier, northern bobwhite, ring-necked pheasant, greater prairie-chicken, dickcissel, western meadowlark, bobolink, field sparrow, and grasshopper sparrow.

Spring migration in the area usually starts with a buildup of Canada geese on the Platte River until the Rainwater Basin wetlands begin to thaw. Snow geese, greater white-fronted geese, and mallards begin to



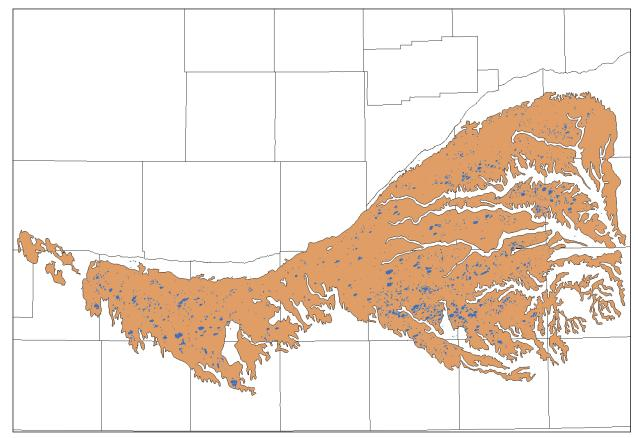


Figure 4. Historical (top) and current (bottom) wetland distribution and abundance (blue area) within the Rainwater Basin.

peak by mid- to late February. In early March, northern pintail numbers peak, followed by Ross's geese and green-winged teal. The remaining divers and puddle ducks usually peak during mid- to late March.

Most shorebirds pass through between April 15 and May 15. According to Jorgensen (2004), the most common spring shorebird migrants are black-bellied plover, American golden-plover, semipalmated plover, greater yellowlegs, lesser yellowlegs, willet, upland sandpiper, Hudsonian godwit, dunlin, white-rumped sandpiper, Baird's sandpiper, semipalmated sandpiper, least sandpiper, stilt sandpiper, short-billed dowitcher, long-billed dowitcher, buff-breasted sandpiper, Wilson's snipe, and Wilson's phalarope. Rainwater Basin hosts the largest known concentration of buff-breasted sandpipers during spring migration (Jorgensen 2007). In the late summer, common migrant shorebirds are greater and lesser yellowlegs, solitary sandpiper, upland sandpiper, pectoral sandpiper, semipalmated sandpiper, least sandpiper, stilt sandpiper, long-billed dowitcher, and Wilson's snipe.

Rainwater Basin has been recognized as a landscape of hemispheric importance by the Western Hemisphere Shorebird Reserve Network. Rainwater Basin has also been identified as a key area for habitat conservation in Bird Conservation Region #19.

Peregrine falcons frequent the wetlands during peak shorebird migration periods. Prairie falcons, on the other hand, are most numerous in late winter when horned larks and meadowlarks are most common. Merlins are primarily winter visitors and spring migrants (Johnsgard 1997). Bald eagles are most common during peak waterfowl migration. Burrowing owls nest on isolated prairie dog towns.

Threatened and Endangered Species

Three species that are listed under the Nebraska Nongame and Endangered Species Conservation Act and the Federal Endangered Species Act use the Rainwater Basin wetlands during migration: the State and Federally endangered whooping crane and least tern, and the State and Federally threatened piping plover.

Forty-two percent of confirmed whooping crane observations in Nebraska have been at Rainwater Basin wetlands (Richert 1999). Most of these sightings have occurred during the first 2 weeks of April or from late October through mid-November. Piping plovers are rarely seen on Rainwater Basin wetlands due to their size and the number of other shorebirds that would be using mudflat habitats in late April through mid-May (Johnsgard 1997). Least terns have even been documented at some basins, although their occurrence in the Rainwater Basin is rare.

Other species that are proposed or are candidates for listing under the State and Federal Endangered Species Acts or are species of concern that use the Rainwater Basin are northern harrier, Swainson's hawk, ferruginous hawk, long-billed curlew, black tern, short-eared owl, and Sprague's pipit.

Mammals

Large mammals that are common to the region are those usually associated with grasslands of the Great Plains. They include white-tailed deer, coyote, raccoon, striped skunk, eastern cottontail, American badger, and Virginia opossum. Mule deer have occasionally been seen in the western portion of the Rainwater Basin. Muskrat and mink may occur during wetter years but their populations have dropped dramatically with changes in land use and wetlands. Isolated prairie dog towns are scattered throughout the region; most of them are smaller than 40 acres and located on public lands. Common small mammals include thirteen-lined ground squirrel, northern and plains pocket gophers, Ord's kangaroo rat, meadow jumping mouse, meadow vole, northern grasshopper mouse, and white-footed mouse. Less common mammals are red fox, black-tailed jackrabbit, woodchuck, Franklin's ground squirrel, and eastern fox squirrel.

Reptiles and Amphibians

Semipermanent wetlands provide habitat for painted and snapping turtles. Ornate box turtles may be found in grassland areas. Western garter snakes, bull snakes, and eastern yellowbelly racers are fairly common. Western hog-nosed snakes are less common and prefer dry sandy prairies. Smooth green snake and redbelly snake are rare in the region. The lesser earless lizard may occur in open sandy soil with sparse vegetation, while the six-lined racerunner can be found in both lowland and upland sites.

Amphibians that occur in the Rainwater Basin include plains spadefoot toad, Woodhouse's toad, Great Plains toad, Blanchard's cricket frog, boreal chorus frog, bullfrog, gray treefrog, plains leopard frog, and tiger salamander.

Fisheries

Due to the hydrology of the wetlands within the Rainwater Basin, there are currently no viable fisheries. Two native Missouri River basin cyprinids, the shoal chub and plains minnow, are of concern but have no legal protected status in Nebraska. Other species in the area that are of concern and interest to the National Fish Habitat Action Plan partnerships are catfish, sunfish, darters, catastomids, and other minnows.

Cultural Resources

Archaeological features and Native dwelling remains representing 12,000 years of human occupation have been found in the Rainwater Basin. Although there have been few formal investigations done in the area, evidence from the earliest paleo-Indian occupation through the rural and agricultural development of the early 20th century has been located in a variety of geographical settings. Although these sites exhibit a wide range of artifacts and features, definite trends in site types and changes through time are apparent.

Current archaeological evidence indicates that the earliest humans in the area, called paleo-Indians, migrated to the region near the close of the ice age approximately 12,000 years ago. These people had a highly mobile lifestyle that depended on the hunting of big game, including mammoths and a species of huge, now-extinct bison. The hallmark of most paleo-Indian sites are the beautiful but deadly spear points that are generally recovered from animal kill and butchering sites and small temporary camps. Three late paleo-Indian sites in Frontier County, just to the west of the Rainwater Basin, date from 10,000 to 8,000 years ago and have provided the best evidence yet discovered of actual living areas in the region. Another well-known paleo-Indian site, the Meserve site, dated from approximately 9,400 years ago, is located in Hall County within the Rainwater Basin.

Beginning about 8,000 years ago, there was a gradual but definite shift in the pattern of human use of the area. The changes were due to a combination of climatic fluctuations and an increasing population, coupled with tremendous social change and technological innovation. This stage is referred to as the Archaic stage and it lasted until about 1,500 years ago. Although the Archaic stage is better represented in the archaeological record than the preceding paleo-Indian stage, interpretation of the remains has been difficult. Evidence of a greater diversity of tools and increased use of native plants is found on many sites, but the remains also suggest a more localized and less mobile population.

By 2,000 years ago, the populations of the area had become increasingly influenced by the woodland cultures to the east. This period, referred to as the Plains Woodland period (2,000 to 1,000 years ago), brought great changes and innovation, including the advent of pottery, the bow and arrow, and semipermanent dwellings. Small villages began to be established, and evidence of early agriculture has been found along some of the waterways.

Evidence of an increasingly sedentary population dating from approximately 1,000 years ago until approximately 400 years ago is found at many of the sites. This adaptation is referred to as the Central Plains village tradition, and it amplifies many of the trends that began during the Plains Woodland period. Small villages of earthen structures with associated agricultural fields became more common. The increased use of pottery in conjunction with the construction of food storage pits reflect a population that was spending increasing amounts of time in one location. Early post-contact occupation of the area (400 to 100 years ago) included the Pawnee with the Arikara, Arapaho, Cheyenne, Lakota, Oto, and Kansas peoples. Their settlements tended to be large villages with extensive agricultural fields and were often located along the major waterways. Bison hunting, fishing, and Euro-American trade were also primary components of their economy. Beginning in the early 1700s, Euro-American explorers began to make incursions into the area and by the mid-1800s, there was a regular stream of emigrants passing through on their way west. Many of these travelers chose to stay and settle in the area referred to today as the Rainwater Basin.

Socioeconomic Environment

LANDOWNERSHIP

The project area includes all or portions of 13 counties: Adams, Clay, Fillmore, Franklin, Gosper, Hall, Hamilton, Kearney, Phelps, Polk, Saline, Seward, and York. The total population of these counties is almost 182,000 people, or roughly 10 percent of Nebraska's population (U.S. Census Bureau 2010). Numerous small communities of less than 1,000 people exist throughout the area. The five largest commercial hubs are Grand Island, Hastings, York, Holdrege, and Minden. The city of Kearney lies outside the Rainwater Basin immediately north of Kearney County.

The population trend within the Rainwater Basin has followed the trends seen throughout the State. From 1980 to 2002, the number of individual farms in the Rainwater Basin region dropped by 28.5 percent from 4,585 to 3,280, and the farms became larger (Nebraska Agricultural Statistics Service 2003). Between 2002 and 2007, the number of farms within the 13 Rainwater Basin Wetland Management District counties dropped by another 6.3 percent, and the average farm size increased by 195 acres (USDA 2007).

During the years 2000 to 2010, the collective population of the counties in the Rainwater Basin increased by 1.0 percent (U.S. Census Bureau 2010). The increase, however, was not uniform. Counties without a large commercial hub (9 of the 13 counties) showed significant declines. Fillmore and Franklin Counties each experienced about an 11 and 10 percent decline, respectively. Hall County, containing the city of Grand Island, showed nearly all of the population gain (figure 5).

The well-being and stability of the small communities have depended on the farming economy, primarily irrigated corn and soybeans. As land becomes more concentrated in larger farm operations, fewer families remain in small communities to support businesses,

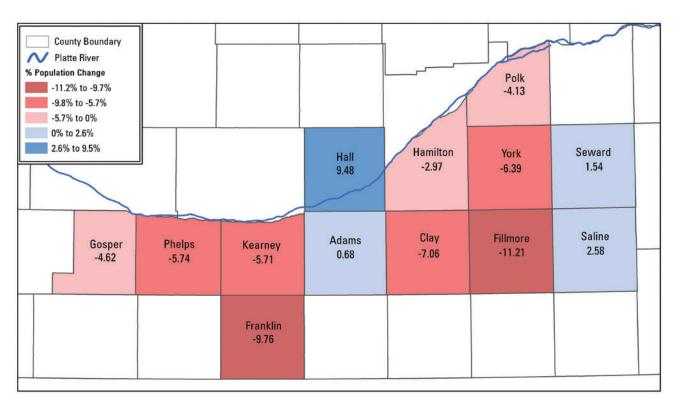


Figure 5. Change in county population size in the Rainwater Basin from the 2000 to 2010 census.

schools, and churches. The trend is for people to move to larger nearby commercial hubs.

Approximately 1.6 percent of land area in Nebraska is in either State or Federal ownership (U.S. Census Bureau 1991). Only Iowa and Kansas have less government land ownership by percentage. Within the Rainwater Basin, 79.9 percent of the land is cropland and 10.5 percent is pasture or CRP lands, making agriculture the dominant land use (USFWS, Grand Island GIS Shop, unpublished). Roads or communities make up 5.4 percent of the land area. Nonfarmed wetlands represent 1 percent of the land use. Fish and Wildlife Service lands within the region total 23,855 acres, representing about 0.6 percent of the region.

Clay County, with the U.S. Department of Agriculture's 35,000-acre Roman L. Hruska Meat Animal Research Center, has a higher percentage of Federal ownership than the other Rainwater Basin counties. Located west of Clay Center, Nebraska, the research center is the largest Federally owned property in the project area. See the Habitat section in chapter 3 for additional information about agricultural development.

PROPERTY TAX

Property tax is assessed on each property owner within each county. The amount is derived from the value of each parcel of land, based on the reasonable highest and most probable use. The assessed value of agricultural land is no more than 75 percent of market value (NEDOR 2011). The inflation in land value in recent years has caused the taxes on agricultural land to go up disproportionately compared with nonagricultural property, such as homes within communities. For counties with low populations and few commercial properties, agricultural lands may represent well over half of the county's total assessed value. As costs in low-population counties continue to go up, populations go down, and because no new industries are being created, agricultural land claims a higher percentage of the county's total assessed value, placing more of the burden of financing the county on the shoulders of farmers.

The Refuge Revenue Sharing Act provides for payments to counties by the Service in lieu of taxes. Revenues for these payments are derived from the sale of products from refuges, including animals, timber, and minerals, or from leases and other privileges. If there is not enough money in the National Wildlife Refuge Fund to cover payments, Congress is authorized to appropriate money to make up the difference. If the amount that Congress appropriates is not enough, the units of local government receive a pro-rata share. Payment is calculated three different ways, with the amount due being the highest of the three methods. The three methods are: 0.75 percent of the appraised property value, 25 percent of the net receipts produced on the property, or \$0.75 per acre. If the funds in the special Treasury account fall short of 100 percent payment, each county receives payment at a lower percentage. In 2009, refuge revenue sharing

payment to Rainwater Basin counties averaged only 32.3 percent (\$90,983) of full payment.

PUBLIC USE AND WILDLIFE-DEPENDENT RECREATIONAL ACTIVITIES

For much of the past century, access to private property was relatively easy to obtain. Most of Nebraska's population was somehow connected to the land, either by family or by acquaintances. Hunting was seen as recreation that provided little opportunity for revenue to the landowner, and access was freely granted as a neighborly gesture. In the past few decades, this trend has changed. Urban populations are no longer closely connected to the land, and access to private land is more commonly being denied or allowed only on a fee basis. The result is that the public is relying more on public lands for wildlife-dependent recreation. Within the Rainwater Basin, 32 wildlife management areas are managed by the NGPC, and 59 WPAs are managed by the Service. A total of 31,823 acres is available for public use (USFWS, Grand Island GIS Shop). Pheasant hunting is the most common recreational activity, followed by waterfowl hunting and birdwatching. It is estimated that 81,880 use-days are spent annually on waterfowl and upland bird hunting on State and Federal properties in the Rainwater Basin (Mark Vrtiska, biologist, NGPC; personal communication; May 12, 2010).

Chapter 3 — Threats to and Status of the Resources

This chapter discusses the analysis conducted during the EA process and explains why increasing the acquisition authority of the Rainwater Basin was the chosen alternative.

A spring 2004 assessment of available wetland habitat showed that only 16 percent of the historical wetlands had some wetland function. The rest have been lost to development. Today, only 8.5 percent (18,067 acres) of the historical wetland acres are in public ownership. Public wetlands are represented by 90 distinct properties, containing all or portions of 168 wetlands or 1.5 percent of the 11,000 historical wetlands (USFWS, Grand Island GIS Shop, unpublished). These few wetlands provide about 45 percent of the waterfowl habitat in the region. Increasing commodity prices are causing higher land prices and more development, threatening the remaining unprotected wetlands.

The conversion of wetlands and grassland to cropland has caused birds to concentrate in fewer areas, increasing the competition for natural foods and the risk of disease outbreaks. Waste grain has replaced much of the natural foods in waterfowl diets. Although corn meets the caloric requirements for waterfowl, it is deficient in many of the nutrients found in natural foods (Baldassare and Bolen 1994, Krapu et al. 2004).

Effects on the Biological Environment

This section describes the effects on wildlife habitat and water and soil resources of increasing the acquisition authority of the Rainwater Basin Wetland Management District.

WILDLIFE HABITAT

Increased land acquisition across the Rainwater Basin will ensure that critical wetlands are protected in perpetuity. It will allow the Service greater flexibility to consider fee-title or easement acquisition as potential land management strategies. GIS modeling will help to identify wetlands with key biological characteristics that are best suited for fee-title and easement acquisition. This approach will help to ensure that funding is directed to where it can provide the most benefit to priority species.

Purchase of roundout properties will in many ways multiply the benefits of the wetlands beyond what they currently provide in split ownership. It will be easier to use management strategies such as grazing,



Native prairie managed with prescribed burning and rest.

prescribed burning, and water management to restore the wetlands. Pumping and other forms of water management will remain as management options. The Service will continue to partner with neighboring landowners to enhance privately owned wetlands for the benefit of migratory birds.

Natural food availability from wetlands will increase, bringing the Rainwater Basin Joint Venture closer to its goal of having 28.2 percent of waterfowl energetic needs being met by natural foods rather than waste grain. Birds will leave the Rainwater Basin region in better body condition, which will in turn mean better production on their northern nesting grounds.

The potential for a major avian disease outbreak will be reduced as more wetlands become available and birds become less crowded.

Acquisition and protection of wetlands within the Rainwater Basin will indirectly provide improved water quality to the headwaters of several streams (e.g., Big Blue and Little Blue) that provide fish habitat.

THREATENED AND ENDANGERED SPECIES

Implementation of the LPP will increase the acres of available habitat for whooping cranes, least terns, and piping plovers. The continued preservation and management of WPAs, especially grazing management, may increase the use of WPAs on the part of these species. The Nebraska Ecological Services Field Office concurred with the determination, "may affect, not likely to adversely affect" these species, and that the impact to these species from the implementation of the LPP will be beneficial.

WATER AND SOIL RESOURCES

Wetlands that are protected in perpetuity will enable long-term provision of many of the benefits attributed to wetlands, including entrapment of agricultural fertilizers, chemicals, and sediment. Wetland plants will help convert fertilizers and other farm chemicals into nonpolluting forms. The preserved wetlands will continue to provide groundwater recharge to a currently declining groundwater table.

Increasing the Service's land base in the Rainwater Basin will likely reduce long-term management costs; therefore, short-term acquisition costs will likely be made up over the long term by reducing the per-acre cost of management. Having management control of entire wetlands will allow the Service to restore natural hydrologic function, which will reduce management costs because the wetlands will flood naturally and dry out on their own. In addition, full management over a wetland will reduce potential conflict with neighbors who may have different management plans for the wetland.

Effects on the Socioeconomic Environment

The analysis of the chosen alternative considered the effects of population decline, rising land prices, increasing property taxes, social benefits, landownership, public use, and the value of the Rainwater Basin on the socioeconomic environment.

The socioeconomic impact of land acquisition within the Rainwater Basin counties is hard to measure with a high degree of certainty. What is known is that there will be reduction in agricultural production and tax revenue associated with Federal acquisition. What is poorly determined or immeasurable are the environmental and social benefits provided by wetlands, especially those located in close proximity to each other or near a community. Economists often refer to these benefits as nonexcludable (available to all) goods that have a value to the public that exceeds its value to the landowner. For Rainwater Basin wetlands, this value extends beyond the local residents to a much larger area. For example, the birds that use the Rainwater Basin during spring migration are of international value for birdwatching and hunting.

Some local residents perceive themselves as having to unfairly shoulder the burden of maintaining these wetlands for the benefit of others. Their concerns are expressed in the belief that Service acquisition of wetlands contributes to declining county populations as well as increasing land prices and taxes.

POPULATION DECLINE

A review of the population changes between 2000 and 2010 in the 13 counties located in the Rainwater Basin shows that the greatest decline has been in counties with low (<10,000) starting populations (U.S. Census Bureau 2010).

Fillmore County, which does not have a large commercial hub, showed the greatest decrease in population (11 percent), declining by 744 people from 2000 to 2010. In contrast, those counties with a relatively large commercial hub showed an increase in population. Hall County, which includes the community of Grand Island, had over a 9 percent increase during the same period, increasing by 5,073 people. This trend in population shift among counties was common throughout the State, where counties with small populations and relatively small commercial hubs showed a decrease while counties with larger populations and larger commercial hubs showed an increase.

Even though some residents are concerned that Federal acquisition may lead to a decrease in population, there does not appear to be a correlation between the two factors. Clay County, for example, showed a population decline of over 7 percent between 2000 and 2010. During that period of time, only 32.5 acres in Clay County were acquired by the Service. When comparing Clay County with Antelope County, which is a nearby county with a similar population and economy but without Federal lands, Service ownership does not appear to be a contributing factor to population decline, as Antelope County showed a decline of 11 percent. Other Nebraska counties that had populations and economies comparable to those of Antelope County showed similar trends.

RISING LAND PRICES

Nationally, farmland values rose throughout much of the post-World War II period, and from 1969 to 1978, farmland prices increased 73 percent as agricultural producers responded to high returns and various Federal policies that increased incentives for investing in agriculture. In 1980, farmland prices began to decline in response to Federal monetary policy that raised interest rates in order to help resolve high inflation. In addition to rapidly rising interest rates, higher energy prices contributed to a significant financial crisis in the farm sector during the 1980s, leading to farm bankruptcies and bank failures. Since the farm crisis of the mid-1980s, farmland real estate values (including land and buildings) have been rising in both nominal and real (i.e., inflation-adjusted) terms. Between 1994 and 2004, real values increased between 2 and 4 percent annually (figure 6), and in 2005 and 2006, they experienced sharp annual increases of 16 percent and 11 percent, respectively, before slowing to 7 percent and 6 percent annual growth in 2007 and 2008 (USDA 2011)

Regarding the concern that Service acquisition drives up land prices, a 2010 UNL (University of Nebraska, Lincoln) survey reported that agricultural land values in the Rainwater Basin region increased an average of 2.6 percent annually between 2005 and 2010 (Johnson et al. 2010). During those same 5 years, only 513 acres were acquired in fee title by the Service. In 2009, 74 percent of all agricultural lands sold in the Rainwater Basin region were purchased by active farmers, 21 percent were purchased by nonfarming Nebraska residents, and 5 percent were purchased by nonfarming out-of-state buyers.

UNL's survey asked 150 land-market observers to rank the importance of 16 factors in determining land prices. The top three factors were purchasing for farm expansion, the limited amount of land offered for sale,

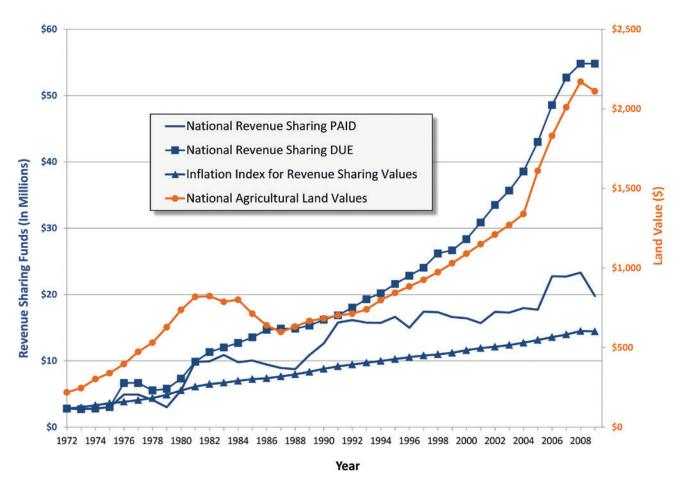


Figure 6. Funds distributed from the National Revenue Sharing program in comparison to national land values, 1972–2009.

and the financial health of current owners. Property tax levels were ranked 15th out of 16.

In 2009, 68 percent of land purchases in the Rainwater Basin area were cash purchases and 27 percent involved a mortgage; the remaining 5 percent of ownership changes involved other types of transactions such as gifts, inheritances, and so forth. During the last decade, the average rate of return on assets of agricultural land in the Rainwater Basin region dropped from 5.5 to 4.9 percent.

INCREASING PROPERTY TAXES

Tax increases are a very contentious issue across the State, including in the Rainwater Basin. Although land brought into Federal ownership is no longer on the tax roll, it does not result in an increase in personal property taxes paid to the counties.

For counties with low populations and no commercial hub, agricultural lands may represent well over half of the county's total assessed value (Johnson et al. 2006). When county costs continue to go up, populations go down, and no new industries are being created, agricultural land claims a higher percentage of the county's total assessed value, shifting the burden of financing the county to the shoulders of farmers. A contrast that demonstrates this concept is that 57 percent of the total assessed value in Clay County is agricultural land, but it is only 22 percent in adjoining Adams County.

The Refuge Revenue Sharing Program has increased payments made to local governments over the longterm which have actually increased at a faster rate than inflation (figure 6). However, payments due to the local governments have risen substantially more, primarily due to the increasing land prices described in the prior section. This is particularly evident in the period from 2004 to 2008 when land prices increased by approximately 10 percent annually, but receipts from the National Wildlife Refuge Fund rose at a substantially lower rate (figure 6). However, the difference between what is paid by the Revenue Sharing Program and what is due does result in lower revenue for local governments. However, substantive social benefits are provided by public lands to local communities and economies (see below).

SOCIAL BENEFITS

The value of the benefits provided by WPAs is substantial. Although Service lands do not provide the same property tax revenue to the counties that the land would generate in private ownership, there are goods and services produced by these lands that benefit the general public. Some lands benefit the local community directly in terms of flood control, groundwater recharge, increased water quality, and sediment or nutrient entrapment. Recreation, aesthetics, and health and production of wildlife may provide value to the local community as well as to a much larger society. Other benefits include reduced need for water and sewer services and increased law enforcement in the local area, thereby reducing costs to local communities.

It is difficult to assign dollar values to these public benefits. The social and environmental benefits provided by the wetlands have very little economic value to an individual buyer; in comparison, the assessed value reflects the land's value for agricultural production. In addition, each wetland provides a specific level of benefits depending on its unique characteristics, location in the watershed, and proximity to larger communities. For example, WPAs located in the more populated eastern portion of the Rainwater Basin receive much more use, and therefore provide a greater recreational benefit to the local area, than those in the western portion.

Some studies exist that suggest some of the value that wetlands provide to the public. In 1978, the Little Blue Natural Resources District hired an engineering firm to provide a cost-benefit analysis of a watershed plan in Clay County. This analysis reported that a 650acre impoundment would have an estimated annual benefit value of \$97.37 per acre. This value was based on only three benefits: \$52.75 per acre for groundwater recharge, \$41.14 per acre for flood control, and \$3.46 per acre for recreation. This figure of \$97.37 per acre in 1978 is equivalent to approximately \$337 per acre in today's economy. This estimate did not include the value of other services provided, such as capturing and transforming agricultural runoff or sustaining migratory bird populations.

A limited amount of agricultural benefit is provided by WPAs. In 2009, approximately 12,600 animal-unit months of grazing were provided and an additional 1,150 acres were hayed.

Publicly owned wetlands within the Rainwater Basin are an important factor in bringing hunters and birdwatchers to the region. The 2006 National Survey of Fishing, Hunting, and Wildlife-Associated Recreation reports that the average hunter in Nebraska spent about \$25 per day on trip expenses such as food, lodging, and fuel. For birdwatchers, that number was \$31.50 per day. The Service estimates that there are approximately 80,000 visitor-days within WPAs in the Rainwater Basin each year. Using the \$25 per visitor-day figure, that number of visitor-days brings \$2 million of commerce to the region. NGPC estimates that upland game and waterfowl hunting provides \$2,374,520 of economic activity to the Rainwater Basin (Mark Vrtiska, biologist, NGPC; personal communication; 2011).

LANDOWNERSHIP AND LAND USE

Under this project, an additional 14,177 acres of land (0.36 percent of the Rainwater Basin region) will be permanently protected and managed for wildlife use.

The adjoining upland and drained portions of wetlands will be converted from cropland back to grassland and wetlands. Agricultural income from the 5,000 acres of easements will be derived from livestock grazing and haying.

The 9,177 acres purchased in fee title (0.20 percent of the Rainwater Basin region) will potentially be taken off the county tax rolls, with the counties receiving Refuge revenue sharing funds to help compensate for the loss of tax money.

Lands with a conservation easement will remain on the tax rolls, and the taxes will be paid by the landowner. Land use on these properties will be limited to the terms of the easement, which will allow haying, grazing, and control of public access.

PUBLIC USE

Additional fee-title properties will be open to public recreation, including hunting, birdwatching, and environmental education. Direct and indirect revenue from recreation will increase. Public pressure and wildlife disturbance to individual wetlands will lessen as more areas will be available for use.

Properties with conservation easements will remain in private ownership. Access to the property will be at the discretion of the landowner, since the easements will not include public use.

VALUE OF THE RAINWATER BASIN ECOSYSTEM

This project will not completely restore the Rainwater Basin ecosystem, but it will help to reduce the threat of further losses to wetlands. Nearly 90 percent of the region's wetlands will remain lost. Wetlands that are permanently protected will help to ensure that the region continues to play a critical role in the migration of millions of ducks, geese, shorebirds, and other birds. The wetland values of the acquired areas will continue to provide better water quality, quality of life, and wildlife habitat for many generations.

Unavoidable Adverse Impacts

An increase of land acquisition will cause a direct decline in taxes paid to counties.

Irreversible and Irretrievable Commitments of Resources

There will be an irretrievable and irreversible annual commitment of funds to protect and manage these lands. The potential for the property to be used for crop production by private landowners will be removed in perpetuity, unless the Service divests interest in such lands in the future.

Short-Term Use versus Long-Term Productivity

Land acquisition will preserve wetlands and adjoining grasslands in perpetuity. The loss of direct tax revenue to the affected counties will have a long-term impact.

Cumulative Impacts

Cumulative impacts are defined by NEPA as the impacts on the environment that result from the incremental impact of the action when added to the other past, present, and reasonably foreseeable future actions regardless of what agency (Federal or non-Federal) or person undertakes such other actions (40 CFR § 1508.7)

PAST ACTIONS

Past land acquisition by the Service or the NGPC has included 31,823 acres of wetland and grassland. The Wetlands Reserve Program administered by NRCS has added 7,077 acres in conservation easements. This total acreage represents approximately 1.0 percent of the Rainwater Basin. These lands are managed primarily for the social benefits that wetlands provide, particularly for wetland and grassland birds.

PRESENT ACTIONS

The Service's action to expand land acquisition authority to 38,177 acres will add an additional 14,177 acres to the Refuge System, 5,000 of which will be conservation easements. Land acquisition by NGPC is limited and is driven by available funds and willing sellers. The Wetlands Reserve Program continues to be an active program. The Wetlands Reserve Program areas, however, are not open for public use. Ducks Unlimited is actively seeking willing sellers and is obtaining both fee-title and easement properties. Its acquisitions are directed toward purchasing property, restoring the wetland and upland, protecting it with a conservation easement, and then selling the property. Present actions by conservation groups support the goals of the Service and the Rainwater Basin Joint Venture.

REASONABLY FORESEEABLE FUTURE ACTIONS

Reasonably foreseeable actions are actions and activities that are independent of the proposed expansion addressed in this document. They are anticipated to occur regardless of which alternative is selected. Increased production of ethanol and demand for corn and soybeans are expected to encourage an increase in land devoted to, and production from, farmland. A significant portion of that increased acreage can be expected to come from wetland conversion. Future wetland conservation will be done primarily by the U.S. Department of Agriculture and nongovernmental conservation organizations.

Wind energy development is currently being considered for the region. The potential for this development is speculative at this time.

Development

The project will restore and protect an additional 14,177 acres of wetlands and grassland areas for the benefit of the public and wildlife. The project will result in less land being available for agricultural production.

Conservation Efforts

This project will allow for the protection of an additional 14,177 acres of wetland and grassland habitats. These acres will be added to the 23,855 acres currently owned and managed by the Service. This action will have a long-term positive impact on wildlife habitat, substantially add to the management capability for existing wetlands, and help the Service meet the goals in the North American Waterfowl Plan. Service programs such as Partners for Fish and Wildlife will continue within the Rainwater Basin region. The Service will continue to work cooperatively with landowners to voluntarily improve habitat on private land through various conservation means such as prescribed fire, range management systems, or native plantings.

Chapter 4 — **Project Implementation**

This chapter discusses the Service's action to increase the acquisition authority of the Rainwater Basin.

Land Protection Alternatives

The alternatives considered by the Service during the EA process were no action, short-term contracts, county zoning, or acquisition by the Service (proposed action).

NO ACTION

The consequences of the no-action alternative were considered unacceptable. Under this alternative, the Service would continue to acquire wetlands until it reaches its current authorization of 24,000 acres. After the authorization level had been reached, any additional acres in the Rainwater Basin that would come under Service ownership would come from donations or gifts from landowners, conservation organizations, and other government agencies.

Management of Service lands would continue as described in the 2007 Rainwater Basin Comprehensive Conservation Plan. WPAs with portions of the wetland in private ownership would not reach their full potential. The ability to use management tools such as prescribed burning, pumping, and grazing would be greatly limited because of split ownership. Refuge revenue sharing payments would continue to be made to counties with Service lands. Many of the privately owned wetlands that are currently vulnerable to drainage or other destruction would be lost. The burden to protect wetlands without compensation would rest more heavily on private landowners. Future wetland protection would rely primarily on the Wetlands Reserve Program and conservation organizations such as Ducks Unlimited. Although their contributions are significant, they are not expected to be enough to meet waterfowl needs in the region. Conservation work by a wider spectrum of conservation partners would be needed.

These unacceptable consequences resulting from the no-action alternative led to the selection of the proposed action to expand land acquisition to 38,177 acres.

SHORT-TERM CONTRACTS

One alternative considered was developing a program similar to CRP that would pay landowners for protecting their wetlands from being altered or destroyed for a period of 10 years. The contract would be available for renewal every 10 years. This alternative would not ensure the protection of wetlands for the long term. Like CRP lands, wetlands would become vulnerable to drainage when crop prices make it profitable to convert such wetlands to cropland. Furthermore, the Service has an active Partners for Fish and Wildlife Program in the area, which can be used if acquisition is not an option for a landowner.



JSFWS

Upland grassland restoration brings back the diversity found in native grasslands.

COUNTY ZONING

In a traditional approach used by counties and municipalities, the local government would use zoning as a means of designating what type of development could occur in an area. Nebraska law grants cities and counties the authority to regulate land use, and engaging in planning and zoning activities is therefore optional. However, zoning may be subject to frequent changes and would not ensure the long-term protection of wetlands.

Action and Objectives

The Service will increase its land acquisition goal within the Rainwater Basin Wetland Management District from 24,000 to 38,177 acres. All the lands will be acquired from willing sellers, with acquisition occurring over as many years as is necessary to reach the new goal. Wetlands that have characteristics that are biologically important to migratory birds will be targeted. These characteristics include the potential hydrology and location of the wetland in relation to other important wetlands (figure 7). Factors such as the presence of roads and power lines will also be considered when wetlands are prioritized.

Property will be purchased by one of two methods: fee-title and easement. Fee-title acquisition will total 9,177 acres and will target two types of wetlands: those currently sharing partial ownership by the Service and larger wetlands located within a complex of smaller wetlands.

Conservation easements will be purchased for 5,000 acres. Approximately 2,500 of these acres will be wetlands, with the remaining 2,500 being surrounding upland buffers. Easements will be purchased from willing sellers and will be restricted to those wetlands located near State and Service-owned wetlands.

Both fee-title acquisition and conservation easements will be done strategically using GIS technology to identify those wetlands that have the highest potential for waterfowl habitat. Wetlands will be prioritized by rating wetland and landscape characteristics that are critical for waterfowl.

PRIORITY AREAS

A rating system that considers the various characteristics important to migratory birds has been developed by the Rainwater Basin Joint Venture and area biologists. Using GIS technology, a priority map was created that identifies individual wetlands as well as complexes of wetlands that provide the most benefit to birds (figure 7).

Overall, the project will focus on fee-title acquisition in two types of wetlands. The highest priority will be to acquire portions of wetlands that adjoin existing WPAs, which will allow for better management of the entire wetland. Management practices such as prescribed burning, grazing, and water delivery are more effective when the entire wetland can be managed. The second type of wetlands that will be considered for acquisition will be larger wetlands located within a complex of smaller wetlands. Waterfowl prefer using wetlands within a complex of wetlands. A complex provides different wetlands for different needs, such as feeding, loafing, and roosting.

Easement acquisition will target smaller wetlands close to a larger, publicly owned wetland. This strategy will allow the numerous small wetlands to remain in private ownership while still protecting the integrity of the wetland complex. Easements will protect the wetlands from future alteration and keep the adjoining upland in grassland. The landowner will retain access, grazing, and haying rights.

MANAGEMENT

Acquired lands will be managed by the Rainwater Basin Wetland Management District, as described in the 2007 Comprehensive Conservation Plan. Easement monitoring will include periodic review of land status through correspondence and meetings with landowners or managers to ensure that the stipulations of the easement are being met.

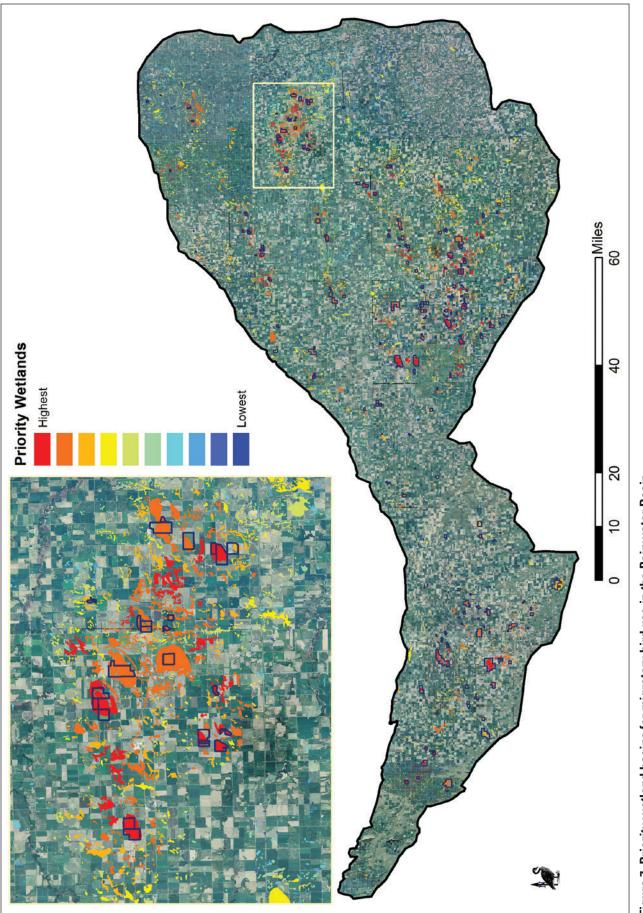
Payment in lieu of taxes from the Refuge Revenue Sharing Act will be paid to counties for lands in fee-title ownership by the Service. Taxes on lands containing a conservation easement will continue to be paid by the landowner.

CONTAMINANTS AND HAZARDOUS MATERIALS

Surveys for contaminants will be conducted before any land interests are acquired. Fieldwork for the preacquisition surveys will be conducted on a tractby-tract basis. Any suspected problems or contaminants requiring additional surveys will be referred to a contaminant specialist located in the Service's Ecological Services office in Grand Island, Nebraska.

Acquisition Alternatives

The Service proposes to acquire conservation easements mostly by using funds appropriated under the Land and Water Conservation Act, which derives funds from royalties paid for offshore oil and gas leasing; the Migratory Bird Hunting and Conservation Stamp Act, which derives funds from the sale of Federal Duck Stamps; the North American Wetlands Conservation Act, which derives funds from congressional appropriations; other funding as identified; or through donations. These funds are intended for the protection of recreational and natural resource lands.



Funding is subject to annual appropriations by Congress for specific acquisition projects.

Monies from other sources may also be used within the project area. Funding for management of acquired properties will come from Congress as appropriated to the Refuge System.

Strategic Habitat Conservation and Landscape Conservation Cooperatives

SHC (strategic habitat conservation) is a means of applying adaptive management across large landscapes. LCCs (landscape conservation cooperatives) will facilitate strategic habitat conservation (USFWS 2008).

STRATEGIC HABITAT CONSERVATION

The Rainwater Basin expansion proposal will apply the strategic habitat conservation framework outlined in the National Ecological Assessment Team report (National Ecological Assessment Team 2006). SHC involves an ongoing cycle of biological planning, conservation design, conservation delivery, outcomebased monitoring, and assumption-based research (figure 8). It is the process by which the Service continues to develop and apply science that is focused on improving the ability to apply conservation delivery actions that result in landscapes capable of supporting populations of priority species at desired levels. Additionally, SHC provides the framework by which the Service develops and applies science to inform and

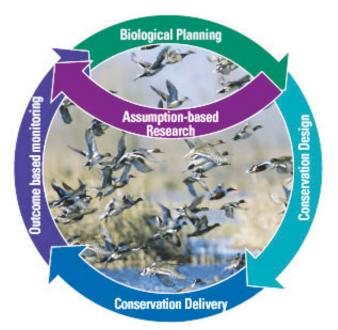


Figure 8. The elements of strategic habitat conservation.

continually improve conservation delivery by addressing landscape-level population-limiting factors in an adaptive manner.

The Service's Region 6 Refuges Program has established a GIS office in Grand Island that works closely with the Rainwater Basin Joint Venture and the Rainwater Basin Wetland Management District to provide support for the biological planning, conservation design, conservation delivery, and monitoring/ research elements of SHC necessary to implement the proposed action. This environmental assessment addresses the four key SHC elements: planning, design, delivery, and monitoring and research.

BIOLOGICAL PLANNING

Priority resources were described in earlier chapters of this document. Biological planning requires the identification of priority species, development of population objectives, and identification of landscape-level limiting factors that keep the populations of priority species below desired levels. Initial biological planning was done using dabbling ducks and a subset of goose populations as focal species. This approach was based on the assumption that protection and management of wetlands in a manner that meets the biological needs of the focal species will also adequately meet the needs of other wetland species.

Conceptual and quantitative models have been developed to identify specific wetlands and wetland complexes. Priority species will continually be defined and updated throughout the implementation of the project, and additional landscape models will be developed for priority species. Biological planning will continue into the future, engaging partners in the population objectives and developing biological models that will be directly linked to conservation delivery actions.

CONSERVATION DESIGN

Land acquisition is most effectively completed using biologically driven, spatially explicit models. During the past decade, the Service, in cooperation with the Rainwater Basin Joint Venture, has used GIS to extensively map the Rainwater Basin region. Modeling has identified and ranked each hydric soils area, including both drained and existing wetlands. Key spatial and biological characteristics of each area were scored to determine which wetlands are cost effective to acquire and restore. The analysis considered the impacts of geographic features such as the proximity of other wetlands, roads, and power lines to each individual wetland. Color-coded maps reflect an individual wetland's priority for fee-title acquisition, easement, and other types of conservation programs.

The information obtained from the model was also used in conjunction with the management history of existing WPAs to identify where roundout acquisition is most needed.

CONSERVATION DELIVERY

The Rainwater Basin Wetland Management District has worked with neighboring landowners, conservation organizations, and government agencies for almost 5 decades to preserve and enhance wetlands throughout the region. Beginning in the early 1990s, Partners for Fish and Wildlife biologists have worked with the same partners to bring conservation programs to wetland owners regardless of their proximity to existing Service properties. Application of the SHC framework will build on existing partnerships and support the development of new partnerships for delivering conservation throughout the ecoregion.

It is recognized that the past practice of opportunistic acquisition will not result in the best use of conservation dollars. The function of some wetlands can best be used or enhanced by short-term conservation programs. Computer modeling of waterfowl energetic needs and wetland priority mapping allow for greater flexibility, increased responsiveness, and improved efficiency in meeting Service and partner conservation delivery needs.

Conservation design will continue to involve the development of spatially explicit decision support tools for targeting conservation delivery actions. Research and monitoring will help update the modeling parameters that will be used to develop future conservation priorities.

MONITORING AND RESEARCH

The success of the proposed action will depend on its ability to adapt to new and better information gathered through research and monitoring. Currently, monitoring and research are being done on a variety of subjects to provide for better decision making in the future. At the end of each growing season, wetlands are examined to assess the response of plant communities and seed production to different management actions. This information is being used to develop a strategic decision-making matrix to guide future management. Bird use associated with wetland juxtaposition is being analyzed to confirm if our current understanding of wetland complexes aligns with what actually occurs in the field. A study of the relationship between groundwater recharge and wetland characteristics was recently completed. A major research project related to grazing intensity and its impact on the control of reed canarygrass is beginning its final year. Information from these studies and future work on landscape ecology will be incorporated into the SHC process to further refine biological planning.

LANDSCAPE CONSERVATION COOPERATIVES

The Service will use LCCs as a means of implementing strategic habitat conservation. LCCs will be formal scientific and management partnerships between the Service, the U.S. Geological Survey, other Federal agencies, States, tribes, nongovernmental organizations, universities, and others to increase the capacity for applied conservation science in support of fish and wildlife management in specific landscapes (Secretarial Order Number 3289). The tools developed by the LCCs will allow Service offices and their many partners to implement on-the-ground actions in the most effective locations to meet conservation goals.

The Rainwater Basin Expansion Project is part of the Great Plains LCC, which was recently developed. The project meets the main criterion of the LCC initiative: cooperation among private landowners; other Federal, State, and local agencies; and nongovernmental organizations. In addition to fostering partnerships, the LCCs provide science support to managers.

In 2009, the Secretary of the Interior outlined the importance of LCCs as a response to climate change (USFWS 2009). LCCs reach across broad landscapes, involve many partners, and function at a scale necessary to address wildlife adaptation in response to climate change. The Rainwater Basin Expansion Project would contribute to the wetland protection projects of Ducks Unlimited, NGPC, natural resource districts, and the U.S. Department of Agriculture.

These cooperatives will continue to grow as a means of delivering strategic habitat conservation. The Service and the U.S. Geological Survey have signed a memorandum of understanding to strengthen the science-management relationship in landscape-level conservation. This further commitment to strategic habitat conservation will improve the effectiveness of the type of landscape conservation being proposed.

Coordination

The Service has discussed the proposal to expand land acquisition in the Rainwater Basin with landowners; conservation organizations; other Federal agencies; tribal, State, and county governments; and other interested groups and individuals. Approximately 170 fact sheets were mailed out, and project information was also made available at the wetland management district and regional planning Web sites during the public scoping period.

The Service held two public meetings to provide information and discuss the proposal with landowners and other interested citizens. Information on the proposal has been made available to county commissioners in each of the 13 counties included in the project area.

The Service released the draft EA and LPP on May 31, 2011, for a 30-day public review period. This period was extended 2 weeks until July 15, 2011, allowing a 45-day public review period. In total, the Service received 7 letters from agencies, organizations, and other entities, 58 comments from the general public, and 3

phone calls. After all the comments were received, each one was reviewed and incorporated into the administrative record. A separate request for further discussion with the Clay County Board of Supervisors was met on August 16, 2011.

At the Federal level, information was provided to the Congressional delegation as well as to representatives from the U.S. Department of Agriculture, Natural Resources Conservation Service. At the State level, information was provided to Governor Heinemann's staff and Nebraska's senators. Information was also provided to 21 tribes with aboriginal interest in the project during the entire planning process.

Nongovernmental conservation groups are vital to the success of the proposed action. The Service has coordinated with partner organizations such as The Nature Conservancy, natural resource districts, and Ducks Unlimited.

Summary of Proposed Action

The Service intends to purchase an additional 14,177 acres of wetlands and associated uplands for the benefit of migratory birds, primarily waterfowl and shorebirds. Fee-title acquisition will be used to acquire 9,177 acres. Conservation easements will be used to protect the remaining 5,000 acres. Purchases will be from willing sellers and will strategically target those wetlands that most benefit migratory birds. Fee-title acquisition will be on two types of wetlands, those partially in private ownership but part of a WPA, and larger wetlands that serve as the core wetland in a complex of smaller wetlands. Easements will be purchased on biologically significant wetlands that lie close to State or Federally owned wetlands.

Distribution and Availability

Copies of this LPP were sent to Federal and State legislative delegations, tribes, agencies, landowners, private groups, and other interested individuals.

Additional copies of the document are available from the following offices and Web sites:

U.S. Fish and Wildlife Service Rainwater Basin Wetland Management District P.O. Box 8 Funk, Nebraska 68940 308 / 263 3000 http://rainwater.fws.gov

U.S. Fish and Wildlife Service Region 6, Division of Refuge Planning Branch of Land Protection Planning P.O. Box 25486–DFC Denver, Colorado 80225 303 / 236 4345 303 / 236 4792 fax http://mountain-prairie.fws.gov/planning/lpp.htm

Appendix A

List of Preparers and Reviewers

Author's Name	Position	Work Unit
Andy Bishop	Joint venture coordinator	USFWS, Rainwater Basin Joint Venture, Grand Island, NE
Jeff Drahota	Wildlife biologist	USFWS, Rainwater Basin Wetland Management District, Funk, NE
Nick Kaczor	Planning team leader	USFWS, Region 6, Planning Division, Lakewood, CO
Brad Krohn	Wildlife refuge specialist	USFWS, Rainwater Basin Wetland Management District, Funk, NE
Ted LaGrange	Wetland program manager	Nebraska Game and Parks Commission, Lincoln, NE
David Lucas	Chief of planning	USFWS, Region 6, Planning Division, Lakewood, CO
Gene Mack	Former wildlife refuge manager	USFWS, Rainwater Basin Wetland Management District, Funk, NE
Sue Oliveira	Chief of realty	USFWS, Region 6, Realty Division, Lakewood, CO
Garret Richason	Realty specialist	USFWS, Region 6, Realty Division, Lakewood, CO
Ronnie Sanchez	Supervisory refuge operations specialist	USFWS, Rainwater Basin Wetland Management District, Funk, NE
Meg VanNess	Regional historic preservation officer	USFWS, Region 6, Refuges, Lakewood, CO
Reviewer's Name	Position	Work Unit
Brooke McDonald	Writer/editor	North State Resources, Inc.
Kathryn McDonald	Writer/editor	North State Resources, Inc.
Brooke Stansberry	Acting field supervisor	USFWS, Region 6, Ecological Services, Grand Island, NE
Jeanine Lackey	Fish and wildlife biologist	USFWS, Region 6, Ecological Services, Grand Island, NE
Barbara Boyle	Refuge supervisor	USFWS, Region 6, National Wildlife Refuge System, Lakewood, CO
Bud Oliveira	Deputy assistant regional director	USFWS, Region 6, National Wildlife Refuge System, Lakewood, CO

Appendix B

List of Plants and Animals

Rainwater Basin Flora List for Waterfowl Production Areas, Version 2.0

The U.S. Fish and Wildlife Service maintains a list of plant species (422) that occur in wetlands (http:// www.fws.gov/nwi/bha/list88.html). The following list of plants for the Rainwater Basin was generated using the Region 5 (1,523 plant species) map from this Web site. The USDA Plants Web site (http://plants. usda.gov) listed 9,485 plant species for Nebraska. Both the USDA Plants Web site and the Nature Serve Explorer Web¹ site were used to verify scientific names, common names, and habits for those species not listed on the FWS Web site.

SCIENTIFIC NAME

The genus and species applied to the taxon were derived from Kaul et al. (2006) and Nature Serve Explorer (2010).

COMMON NAME

The common name is the popular name applied to the species. Common name selection generally follows common names from North American Plants² (Kartesz and Thieret 1991), but some common names follow the current common name list maintained by the Natural Resources Conservation Service and/or NatureServe.

NATIONAL RANGE INDICATORS

The national indicators reflect the range of estimated probabilities (expressed as a frequency of occurrence) of a species occurring in wetlands versus nonwetlands across the entire distribution of the species. A frequency of, for example, 67–99 percent (facultative wetland) means that 67–99 percent of sample plots containing the species randomly selected across the range of the species would be wetland. A question mark (?) following an indicator denotes a tentative assignment based on the botanical literature and not confirmed by regional review. When two indicators are given, they reflect the range from the lowest to the highest frequency of occurrence in wetlands across the regions in which the species is found. A positive (+) or negative (-) sign was used with the facultative indicator categories to more specifically define the regional frequency of occurrence in wetlands. The positive sign indicates a frequency toward the higher end of the category (more frequently found in wetlands), and a negative sign indicates a frequency toward the lower end of the category (less frequently found in wetlands).

NATIONAL WETLAND INDICATOR (INDICATOR CATEGORIES):

- Obligate Wetland (OBL). These species almost always occur under natural conditions in wetlands (estimated probability >99 percent).
- Facultative Wetland (FACW). Usually occur in wetlands (estimated probability 67–99 percent), but occasionally found in nonwetlands.
- Facultative (FAC). Equally likely to occur in wetlands or nonwetlands (estimated probability 34–66 percent).
- Facultative Upland (FACU). Usually occur in nonwetlands (estimated probability 67–99 percent), but occasionally found in wetlands (estimated probability 1–33 percent).
- Obligate Upland (UPL). Occur in wetlands in another region, but occur almost always (estimated probability >99 percent) under natural conditions in nonwetlands in the region specified. If a species does not occur in wetlands in any region, it is not on the national list.

The wetland indicator categories should not be equated to degrees of wetness. Many obligate wetland species occur in permanently or semipermanently flooded wetlands, but a number of obligates also occur and some are restricted to wetlands that are only temporarily or seasonally flooded. The facultative upland species include a diverse collection of plants that range from weedy species adapted to exist in a number of environmentally stressful or disturbed sites (including wetlands) to species for which a portion of the gene pool (an ecotype) always occurs in wetlands. Both the weedy and ecotype representatives of the facultative upland category occur in seasonally and semipermanently flooded wetlands.

¹ http://www.natureserve.org/explorer/

² http://www.unl.edu/agnicpls/gpcn/about.html

REGION 5 WETLAND INDICATOR (REGIONAL INDICATOR FOR 5-CENTRAL PLAINS NE, KS, AND CO [EASTERN])

The wetland Indicator status estimates the probability (likelihood) of a species occurring in wetlands rather than nonwetland areas within this region. Regional indicators reflect the unanimous agreement of the Regional Interagency Review Panel. If a regional panel was not able to reach a unanimous decision on a species, NA (no agreement) was recorded on the regional indicator field. An NI (no indicator) was recorded for those species for which insufficient information was available to determine an indicator status. A nonoccurrence (NO) designation indicates that the species does not occur in that region. An asterisk (*) following a regional indicator identifies tentative assignments based on limited information from which to determine the indicator status.

HABIT

The plant characteristics and life forms assigned to each species in the National List of Scientific Plant Names³ (1982) and by the Natural Resources Conservation Service. Family names are listed alphabetically under specific life forms restricted to these families. The HABIT symbols are combined to describe the life form of the species (e.g., ANG means annual native grass, IT means introduced tree).

³ http://www.archive.org/stream/nationallistofsc01unit#page/ n11/mode/2up

Symbol		Characteristic or Life Form			
А	Annual				
В	Biennial				
С	Clubmoss	Lycopodiaceae	Selaginellaceae		
Е	Emergent				
F	Forb				
/	Floating				
F3	Fern	Adiantaceae	Aspleniaceae		
		Blechnaceae	Cyatheaceae		
		Davalliaceae	Dennstaedtiaceae		
		Dryopteridaceae	Gleicheniaceae		
		Grammitidaceae	Hymenophyllaceae		
		Lomariopsidaceae	Marattiaceae		
		Ophioglossaceae	Osmundaceae		
		Parkeriaceae	Polypodiaceae		
		Psilotaceae	Pteridaceae		
		Schizaeaceae			
G	Grass	Poaceae			
GL	Grasslike	Cyperaceae	Juncaceae		
Н	Partly woody				
HS	Half shrub				
H2	Horsetail	Equisetaceae			
Ι	Introduced				
N	Native				
Р	Perennial				
+	Parasitic				
P3	Pepperwort	Marsileaceae			
Q	Quillwort	Isoetaceae			
S	Shrub				
-	Saprophytic				
Z	Submerged				
\$	Succulent				
Т	Tree				
V	Herbaceous vine				
W	Waterfern	Azollaceae	Salviniaceae		
WV	Woody vine				

Scientific Name	Common Name	Region 5 Wetland Indicator	National Wetland Indicator	Habit
Abutilon theophrasti	velvetleaf	UPL-FACU-	UPL	AIF
Achillea millefolium	common yarrow	FACU	FACU	PNF
Agropyron elongatum	tall wheatgrass	FAC, FACU*	NI	PNG*
Agropyron cristatum	crested wheatgrass	FACU		PIG
Agropyron smithii	western wheatgrass	FACU	UPL, FAC–	PNG
Agrostis hyemalis	ticklegrass	FACU	FACU, FACW	PNG
Agrostis stolonifera	redtop	FAC+, FACW	FAC+	PIG
Alisma plantago-aquatica	European water plantain	OBL	OBL	PNEF
Alisma subcordatum	American water plantain	OBL	OBL	PNEF
Allium canadense	meadow onion	FACU–, FACU	FACU	PNF
Allium canadense var. lavendulare	meadow onion	FACU–, FACU	FACU	PNF
Alopecurus aequalis	shortawn foxtail			PNG
Alopecurus arundinaceus	creeping foxtail	FACW	FAC+, FACW	PIG
Alopecurus carolinianus	Carolina foxtail	FACW	FAC+, FACW	ANG
Amaranthus arenicola	sandhill amaranth	UPL, FAC	FACU	ANF
Amaranthus retroflexus	redroot amaranth	FACU	FACU–, FAC–	ANF
Amaranthus rudis	amaranth	FACW	FACU–, FACW	ANF
Ambrosia artemisiifolia	annual ragweed	FACU	FACU-, FACU+	ANF
Ambrosia grayi	woollyleaf burr ragweed	FAC	FAC, FACW	PN F
Ambrosia psilostachya	naked-spike ragweed	FAC	FACU–, FAC	PNF
Ambrosia trifida	great ragweed	FACW	FAC, FACW	ANF
Ammannia coccinea	valley redstem	OBL	FACW+, OBL	ANF
Amorpha canescens	leadplant	FAC*	NI	PNF*
Andropogon gerardii	big bluestem	FAC-	FACU, FAC	PNG
Apocynum cannabinum	clasping-leaf dogbane	FAC	FACU, FAC+	PNF
Argemone polyanthemos	crested pricklypoppy	UPL	NI	PNF
Aristida basiramea	Vasey-forktip grass		NI	ANG
Aristida oligantha	three-awn grass	FACU*	NI	PNG*
Aristida purpurea	red three-awn grass		NI	PNG*
Artemisia ludoviciana	white sagebrush	FACU-	UPL, FACU	PNFH
Asclepias incarnata	swamp milkweed		,	PNF*
Asclepias stenophylla	slim-leaved milkweed	FACU*	NI	PNF*
Asclepias syriaca	common milkweed	FACW-*	NI	PNF
Asclepias verticillata	whorled milkweed	UPL		PNF
Asclepias viridifl ora	woolly milkweed	UPL		PNF
Asclepias viridis	green antelopehorn	UPL		PNF
Aster spp. See Symphyotrichum				
Astragalus canadensis	Canadian milkvetch	FACU	FACU, FACW-	PNF
Astragalus crassicarpus	groundplum milkvetch	UPL		PNF
Avena fatua	wild oats			AIG
Azolla mexicana	Mexican mosquito fern	OBL	OBL	PN/W
Bacopa rotundifolia	disk water-hyssop	OBL	OBL	PNF

Scientific Name	Common Name	Region 5 Wetland Indicator	National Wetland Indicator	Habit
Baptisia bracteata	long-bract indigo	UPL		PNF
Bassia scoparia	kochia			ANF
Berula erecta	water parsnip	OBL	OBL	PIF
Bidens cernua	nodding beggar-ticks	OBL	FACW+, OBL	AIF
Bidens comosa	leafy-bract beggar-ticks	FACW	FACW	ANF
Bidens frondosa	devil's beggar-ticks	FACW	FACW, FACW+	ANF
Bidens vulgata	beggar-ticks			ANF
Boltonia asteroides	white boltonia	FACW	FACW, OBL	PNF
Bouteloua curtipendula	sideoats grama	FACU*	NI	PNG*
Bouteloua gracilis	blue grama	UPL*	NI	PNG*
Bouteloua hirsuta	hairy grama	UPL*	NI	PNG*
Brickellia eupatorioides	false boneset	UPL		PNF*
Bromus inermis	smooth brome	UPL*	NI	PNG*
Bromus japonicus	Japanese brome	FACU	FACU, UPL	AIG
Bromus tectorum	downy brome	UPL*	NI	ANG*
Bryophyte spp.	moss	NI	NI	NI
Buchloe dactyloides	buffalograss	FACU	FACU–, FACU	PNG
Calamagrostis canadensis	bluejoint reedgrass	OBL	FAC, OBL	PNG
Calamagrostis stricta	northern reedgrass			PNG
Calamovilfa longifolia	prairie sandreed	UPL		PNG
Callirhoe alcaeoides	light poppymallow	UPL		PNF
Callirhoe involucrata	purple poppymallow	UPL		PNF
Calylophus serrulatus	yellow sundrops	UPL		PNF
Calystegia sepium	hedge bindweed	FACU, OBL	FAC	PIF
Cannabis sativa	hemp	FAC+*	NI	ANF*
Capsella bursa-pastoris	common shepherd's purse	FACU	FACU, FAC	AIF
Cardus nutans	musk thistle	UPL		B/PIF*
Carex bicknellii	Bicknell's sedge	FACU, FACW	FACU	PNGL
Carex brevior	short-beak sedge	FAC	UPL, OBL	PNEGL
Carex cristatella	crested sedge	FACW	FAC, FACW+	PNGL
Carex eleocharis	needle leaf sedge	FACW		PNGL
Carex gravida	heavy sedge	OBL*		PNGL
Carex laeviconica	smooth-cone sedge	OBL	OBL	PNEGL
Carex lanuginosa	woolly sedge	OBL	OBL	PNGL
Carex tribuloides	blunt broom sedge	FACW, OBL	FACW	PNGL
Carex vulpinoidea	fox sedge	OBL	OBL	PNEGL
$\frac{Carex \times stipata}{Carex \times stipata}$	stalk-grain sedge	OBL	OBL	PNGL
Cassia chamaecrista	showy partridge pea	UPL		ANF
Ceanothus americanus	New Jersey tea	UPL		PNF
Ceanothus americanus Ceanothus herbaceus	Jersey tea	UPL		PNF
Ceanotnus neroaceus Celtis occidentalis	•			
Cettis occidentalis Celtis occidentalis	hackberry	UPL		PNT PNT
	common hackberry		NI	
Cenchrus longispinus	sandbur	FAC*	NI DAGU DAG	ANG*
Chenopodium album	lambsquarters	FAC	FACU, FAC	AIF

Scientific Name	Common Name	Region 5 Wetland Indicator	National Wetland Indicator	Habit
Chenopodiumdesiccatum	aridland goosefoot	UPL		ANF
Chenopodium leptophyllum	narrowleaf goosefoot	NI	UPL, FAC	ANF
Chloris verticillata	windmill grass	NI	NI	PNG
Cichorium intybus	chicory			BPIF
Circaea spp.	enchanter's nightshade	FACW, UPL		PNF
Cirsium altissimum	roadside thistle	FAC*	NI	BNF*
Cirsium arvense	Canada thistle	FACU	FACU–, FAC	PIF
Cirsium canescens	prairie thistle	UPL		BNF*
Cirsium flodmanii	Flodman's thistle	NI	FACU?	PNF
Cirsium ochrocentrum	yellowspine thistle	UPL		BPNF
Cirsium spp.	thistles	FAC+*	NI	ABINF*
Cirsium undulatum	wavy-leaf thistle	FACU	FACU, FAC	BPNF
Cirsium vulgare	bull thistle	UPL	UPL, FAC	BIF
Comandra umbellata	umbellate bastard toad-flax	UPL, FACU	UPL	PN+F
Convolulus spp.	field bindweed	FAC*	NI	PNF*
Convolvulus arvense	field bindweed	FAC*	NI	PNF*
Conyza canadensis	Canada horseweed	FACU-	UPL, FAC	ANF
Conyza ramosissima	dwarf horseweed	FAC*	NI	AN F
Coreopsis tinctoria	golden tickseed	FAC	FACU, FAC	ANF
Crepis runcinata	hawksbeard dandelion	FAC	FACU, FACW	PNF
Cyclachaena xanthifolia	giant sumpweed			ANF
Cyperus acminatus	short-point flatsedge	OBL	OBL	ABPNGL
Cyperus aristatus	awned flatsedge	OBL	FACW+, OBL	ANGL
Cyperus erythrorhizos	redrooted cyperus	OBL	FACW+, OBL	APNEGL
Cyperus esculentes	chufa	FACW	FAC, FACW	PNGL
Cyperus lupulinus	Houghton flatsedge	FACU		PNG
Dactylis glomerata	orchard grass	UPL		PIG
Dalea candida	white prairie clover	UPL		PNF
Dalea purpurea	violet prairie clover	UPL		PNF
Dalea villosa	silky prairie clover	UPL		PNFHS
Delphinium carolinianum	Carolina larkspur	UPL		PNF
Delphinium virescens	prairie larkspur	UPL		PNF
Destination Destinatio Destination Destination Destination Destination Desti	prairie bundleflower	FACU	UPL, FAC	PNF
$Desmodium\ canadense$	showy tick-trefoil	FAC	FACU, FAC	PNF
$Desmodium\ illino ense$	Illinois tick-trefoil	UPL		PNF
Dianthus armeria	Deptford pink	UPL		PNF
${\it Dichantheliumacuminatum}$	panic grass	FAC, FACW	FAC	PNG
${\it Dichantheliumoligos anthes}$	Heller's witchgrass	FACU	FACU, FAC	PNG
Digitaria sanguinalis	hairy crabgrass	FACU	FACU–, FAC–	AIG
Digitaria spicata	saltgrass			PNG
Echinacea angustifolia	blacksamson echinacea	UPL		PNG
$E chinochloa\ crus-galli$	barnyard grass	FACW	FACU, FACW	AIG
$E chinochloa\ muricata$	rough barnyard grass	OBL	FAC, OBL	ANG
Elatine rubella	red waterwort			ANF

Scientific Name	Common Name	Region 5 Wetland Indicator	National Wetland Indicator	Habit
Eleusine indica	goosegrass			AIG
Eleocharis acicularis	least spikerush	OBL	OBL	PNEGL
Eleocharis compressa	flat-stem spikerush	FACW	FACW, FACW+	PNEGL
Eleocharis engelmannii	annual spikerush	OBL	OBL	ANGL
Eleocharis erythropoda	bald spikerush	OBL	OBL	PNGL
Eleocharis palustris	creeping spikerush	OBL	OBL	PNEGI
Elymus canadensis	nodding wild rye	FACU	FACU, FAC+	PNG
Elymus elongatus	tall wheatgrass			PIG
Elymus hispidus	intermediate wheatgrass	FACU	FACU, FAC+	PNG
Elymus repens	quackgrass			PIG
Elymus smithii	western wheatgrass	FACU		PNG
Elymus trachycaulus	slender wheatgrass	FACU		PNG
Elymus virginiana	Virginia wild rye	FAC	FAC, FACW	PNG
Eragrostis cilianensis	stinkgrass			AIG
Eragrostis hypnoides	teal lovegrass	FACU		ANG
Eragrostis pectinacea	Carolina lovegrass			ANG
Eragrostis spectabilis	purple lovegrass	FACU	UPL, FACU	PNG
Eragrostis spectabilis	purple lovegrass	FACU	UPL, FACU	PNG
Erigeron annuus	white-top fleabane	FACU	FACU, FAC	ANF
Erigeron philadelphicus	Philadelphia fleabane	FACU	FACU, FAC	ANF
Erigeron strigosus	prairie fleabane	FAC	FACU, FAC	ANF
Eriochloa contracta	prairie cupgrass			ANG
Eupatorium perfoliatum	common boneset	OBL	FACW+, OBL	PNF
Euphorbia cyathophora	fire-on-the-mountain	UPL		NAPF
Euphorbia esula	leafy spurge	UPL		PIF
Euphorbia glyptosperma		UPL		ANF
Euphorbia dentata	toothed spurge	UPL		AIF
Euphorbia maculata	spotted spurge	FACU-	UPL, FACU	ANF
Euphorbia marginata	snow-on-the-mountain	UPL, FACU	FACU	ANF
Euphorbia prostrata				ANF
Euphorbia nutans	eyebane broomspurge	FACU–, FACU	FACU-	AIF
Euphorbia serpens	round-leafed spurge			ANF
Euphorbia spathulata				ANF
Festuca arundinacea	Kentucky fescue	FACU	UPL, FACW-	PIG
Festuca saximontana	Rocky Mountain fescue			NPG
Fragaria virginiana	Virgina strawberry	UPL, FAC	FACU	PNF
Fraxinus pennsylvanica	green ash		FAC, FACW	NT
Gaillardia pulchella	blanket flower	UPL		PNF
Galium aparine	catchweed bedstraw	FACU	FACU, FAC-	ANF
Gaura coccinea	scarlet gaura	UPL		PNS/F
Gaura parviflora	velvet-leaf butterfly-weed	FACU?	NI	ANF
Gleditsia triacanthos	honey-locust	FAC	FACU, FAC	NTS
Glyceria striata	fowl mannagrass	OBL	OBL	PNEG
Glycine max	soybean	UPL*	NI	AI*

Scientific Name	Common Name	Region 5 Wetland Indicator	National Wetland Indicator	Habit
Glycyrrhiza lepidota	American licorice	FACU	UPL, FAC+	PNF
Grindelia squarrosa	curly-cup gumweed	FACU-	UPL, FACU	ABPNF
Gutierrezia sarothrae	broom snakeweed	UPL		PNS/F
Hedeoma hispida	rough false pennyroyal	UPL		ANF
Helianthus annuus	common sunflower	FACU	FACU, FAC	ANF
Helianthus grosseserratus	saw-tooth sunflower	FACW	FAC, FACW	PNF
Helianthus maximiliani	Maximilian's sunflower	UPL	UPL, FACU	PNF
Helianthus petiolaris	prairie sunflower	UPL		ANF
Helianthus rigidus	stiff sunflower	UPL		PNF
Hesperis matronalis	dame's rocket			IBPF
Heteranthera limosa	blue mud-plantain	OBL	OBL	ANEF
Heteranthera multiflora	bouquest mud-plantain	OBL		ANF
Heterotheca villosa	hairy goldaster	UPL		PNF
Hieracium longipilum	hairy hawkweed	FACU		PNF
Hordeum jubatum	fox-tail barley	FACW	FAC, FACW	PNG
Hordeum pusillum	little barley	FAC	FACU, FAC	ANG
Hypoxis hirsuta	eastern yellow stargrass	FAC, FACW	FACW	PNF
Ipomoea hederacea	ivyleaf morning-glory	FACU, FAC	FACU	AIV
Ipomoea leptophylla	bush morning-glory	UPL		PNF
Ipomoea pandurata	wild sweet-potato vine	FACU, FAC–	FAC-	PNF
Ipomoea purpurea	common morning-glory	UPL, FAC	FACU	AIV
Juncus dudleyi	Dudley rush			PNGL
Juncus interior	inland rush	FAC	FACU, FACW	PNGL
Juncus torreyi	Torrey's rush	FACW, FACW+	FACW	PNGL
Juniperus virginiana	eastern red cedar	FACU-	FACI–, FACU	NT
Kochia scoparia	Mexican summer-cypress	FACU	UPL, FAC	AIF
Koeleria macrantha	prairie Junegrass	UPL		PNG
Kuhnia eupatoriodes	false boneset	FAC, FACU*	NI	PNF*
Lactuca canadensis	tall yellow lettuce	FACU	FACU–, FAC+	ABNF
Lactuca ludoviciana	biannual lettuce	FAC	UPL, FAC	BPNF
Lactuca serriola	prickly lettuce	FAC	FACU, FAC	ABIF
Lactuca tatarica	blue lettuce	FAC		BPNF
Lamium amplexicaule	henbit			AIF
Leersia oryzoides	rice cutgrass	OBL	OBL	PNG
Lemna minor	lesser duckweed	OBL	OBL	PN/F
Lemna trisulca	star duckweed	OBL	OBL	PN/F
Lepidium densiflorum	common pepperweed	FAC		ABNF
Lepidium virginicum	Virginia pepperweed	UPL, FAC–	FACU	ABNF
Leptochloa fusca (fascicularis)	bearded sprangletop	OBL	FACW, OBL	ANG
Lespedeza capitata	round-head bushclover	UPL	UPL, FACU	PNF
Liatris punctata	dotted gayfeather	FACU		PNF
Liatris pycnostachya	cattail gayfeather	FAC	FACU, FAC+	PNF
Limosella aquatica	northern mudwort	OBL	OBL	APNEF
Lindernia dubia	yellowseed false pimpernel	OBL		ANF

Scientific Name	Common Name	Region 5 Wetland Indicator	National Wetland Indicator	Habi
Linum compactum	bushy flax			ANF
Linum rigidum	stiffstem flax	UPL, FAC	UPL	PNF
Linum sulcatum	grooved flax			ANF
Lippia cuneifolia	wedgeleaf fogfruit	FAC, FACW	FAC	PNF
Lippia lanceolata	northern fogfruit	FACW, OBL	OBL	PNF
Lithospermum incisum	narrow-leaved puccoon	UPL		PNF
Lolium arundinaceum	tall fescue	UPL		PIG
Lolium perenne	perennial ryegrass	UPL		PIG
Lomatium foeniculaceum	wild parsley	UPL		PNF
Lonicera morrowii	Morrow's honeysuckle			PIS
Lotus corniculatus	bird's-foot trefoil	FACU	FACU–, FAC	PIF
Lotus purshianus	prairie trefoil	FACU*	NI	ANF*
Lotus unifoliolatus	American bird's-foot trefoil			ANF
Ludwigia palustris	marsh seedbox	OBL	OBL	PNEF
Lycopus americanus	American bugleweed	OBL	OBL	PNF
Lygodesmia juncea	rush skeletonplant	UPL		PNF
Lythrum salicaria	purple loosetrife	FACW+, OBL	OBL	PIF
Marsilea vestita	hairy water fern	OBL	OBL	PNEP3
Medicago sativa	alfalfa			APIF
Melilotus alba	white sweetclover	FACU	FACU–, FACU+	ABIF
Melilotus officinalis	yellow sweetclover	FACU	FACU–, FACU+	ABIF
Mentha arvensis	field mint	FAC, FACW	FACW	PNF
Mirabilis linearis	narrowleaf four o'clock	,		PNFHS
Mirabilis nyctaginea	heartleaf four o'clock	UPL	UPL, FACU	PNF
Mollugo verticillata	green carpet-weed	FAC	FAC–, FAC	ANF
Monarda fistulosa	wild bergamot	UPL, FAC+	FACU-	PNF
Morus alba	white mulberry	UPL, FAC	FAC	IT
Morus rubra	red mulberry	FACU	FACU, FAC	NT
Muhlenbergia asperifolia	· · · · · · · · · · · · · · · · · · ·			PNG
Muhlenbergia mexicana	wirestem muhly	FACW	FAC, FACW	PNG
Muhlenbergia racemosa	green muhly	FACW	FACU, FACW	PNG
Myosurus minimus	tiny mouse-tail	FACW	FACW-OBL	ANF
Nepeta cataria	catnip	FACU	FACU-, FACW-	PIF
Oenothera biennis	common evening-primrose	FACU	FACU-, FACU+	BIF
Oenothera villosa	hairy evening-primrose	FAC	FACU, FACW	BPNF
Oligoneuron rigidum	goldenrod	UPL	11100,111011	PNF
Oxalis dillenia	gray-green woodsorrel	FACU*	NI	PNF*
Oxalis stricta	yellow woodsorrel	FACU*	-1-	PNF
Oxalis violacea	violet woodsorrel	UPL		PNF
Panicum capillare	witchgrass	FAC	FACU, FAC	ANG
Panicum dichotomiflorum	fall panic grass	FAC	FAC, FACW	ANG
Panicum oligosanthes	Scribner panicum			PNG
Panicum virgatum	switchgrass	FAC	FAC, FACW	PNG
Paspalum setaceum	paspalum		,	PNG

	Indicator	Indicator	Habit
Pennsylvania pellitory	FAC	FACU-, FACW-	ANF
large-flower beardtongue	UPL		PNF
reed canarygrass	FACW+	FACW, OBL	PI*G
timothy	FACU	FACU	PIG
australis reed	FACW-OBL		PNG
reed	FACW-OBL		PI*G
clammy groundcherry	UPL		PNF
longleaf groundcherry	UPL		PNF
Virginia groundcherry	UPL		PNF
tufted bluegrass	FACU, FACW-	FACU	AIG
Canada bluegrass	FACU	FACU–, FAC	PIG
	FACU	FACU, FAC-	PIG
white milkwort		,	PNF
knotweed	UPL*	NI	APNF*
pink smartweed	FACW+		ANEF
water smartweed	OBL		PNE/F
black-bindweed			AIVF
	OBL	OBL	PNEF
			PNEF
			ANF
			ANEF
			AIF
- •			APIF
		FACW, OBL	PNEF
			ANF
			PNVF
	FACW OBL	OBL	AIG
			NT
			ANF
			PNZF
*			PNZF
			PNF
-		,	ABPNF
			PNF*
			PNF
0			PIF
			NST
-			NST
*			PNF*
		111	PNF
			PNF
			PNF PNF
1 1		ODI	
			PNEF PNEF
	reed canarygrass timothy australis reed reed clammy groundcherry longleaf groundcherry Virginia groundcherry tufted bluegrass Canada bluegrass Kentucky bluegrass white milkwort knotweed pink smartweed	reed canarygrassFACW+timothyFACUaustralis reedFACW-OBLreedFACW-OBLclammy groundcherryUPLlongleaf groundcherryUPLtufted bluegrassFACU, FACW-Canada bluegrassFACUKentucky bluegrassFACUwhite milkwortVPL*knotweedUPL*pink smartweedOBLblack-bindweedOBLswamp smartweedOBLmild water-pepperOBLoptied ladysthumbOBLpygmy smartweedOBLotted smartweedOBLpygmy smartweedOBLotted smartweedOBLotted smartweedOBLpink smartweedOBLmild water-pepperOBLourlytop knotweedOBLoptied ladysthumbOBLotted smartweedOBLbushy knotweedFACW+spotted ladysthumbOBLoutgeaf pondweedOBLoutgeaf pondweedOBLlongleaf pondweedOBLlongleaf pondweedOBLsulphur cinquefoilFACU*glaucous rattlesnake-rootFACUsilver-leaf scurfpeaFACU*silver-leaf scurfpeaFACU*few-flowered scurfpeaUPLendewered scurfpeaUPLplancub redupOBLsilver-leaf scurfpeaFACU*few-flowered scurfpeaUPLplancub redupOBLsilver-leaf scurfpeaFACU*few-flower	reed canarygrassFACW+FACW, OBLtimothyFACUFACUaustralis reedFACW-OBLreedFACW-OBLelammy groundcherryUPLlongleaf groundcherryUPLtufted bluegrassFACU, FACW-Kathed bluegrassFACU, FACW-Canada bluegrassFACU, FACW-Kathed bluegrassFACUKathed bluegrassFACUKathed bluegrassFACUKathed bluegrassFACUKathed bluegrassFACUKathed bluegrassFACUKathed bluegrassFACUKathed bluegrassFACUKathed bluegrassFACW+Kathed bluegrassFACW+Kathed bluegrassFACW+Kathed bluegrassFACW+Kathed black-bindweedOBLSathed black-bindweedOBLSuther black-bindweedOBLsuther black-bindweedOBLsuther black-bindweedOBLcurlytop knotweedOBLcurlytop knotweedOBLpygmy smartweedOBLcurlytop knotweedOBLpygmy smartweedOBLpygmy smartweedOBLoblack-bindweedFACW+, OBLbushy knotweedFACFACW, OBLOBLeastern cottonwoodFACFACFACU, FACW, OBLolinglaf pondweedOBLoBLOBLlangleaf pondweedOBLoBLOBLlangleaf pondweedOBLoBLOBL

Scientific Name	Common Name	Region 5 Wetland Indicator	National Wetland Indicator	Habit
Ranunculus longirostris	white water buttercup	OBL	OBL	PNZ/F
Ranunculus pensylvanicus	Pennsylvania buttercup	FACW, OBL	OBL	APNEF
Ranunculus sceleratus	cursed buttercup	OBL	OBL	APNEF
Ratibida columnifera	upright prairie coneflower	UPL		PNF
Rhus glabra	smooth sumac	UPL		NT
Robinia pseudoacacia	black locust	UPL	UPL, FAC	IT
Rorippa palustris	bog yellowcress	OBL	FAC, OBL	ANEF
Rorippa sessiliflora	stalkless yellowcress	OBL	FACW+, OBL	ANEF
Rorippa sinuata	spreading yellowcress	FACW	FAC+, FACW	PNF
Rosa arkansana	wild prairie rose	NI	FAC?	NSH
Rosa multiflora	multiflora rose	UPL, FACU	UPL	IS
Rosa woodsii	Woods' rose	UPL, FAC-	FACU	NS
Rudbeckia hirta	black-eyed susan	FACU–, FACU	FACU	BPNF
Rumex altissimus	pale dock	FAC	FAC, FACW+	PNF
Rumex crispus	curly dock	FACW	FACU, FACW	PIF
Sagittaria brevirostra	shortbeak arrowhead	OBL	OBL	PNEF*
Sagittaria calycina	hooded arrowhead	OBL	OBL	PNEF
Sagittaria cuneata	arumleaf arrowhead	OBL	OBL	PNEF*
Sagittaria graminea	grassy arrowhead	OBL	OBL	PNEF
Sagittaria latifolia	broadleaf arrowhead	OBL	OBL	PNEF*
Sagittaria longiloba	longbarb arrowhead	OBL	OBL	PNEF
Sagittaria rigida	sessilefruit arrowhead	OBL	OBL	PNEF
Salix amygdaloides	peach-leaf willow	FACW	FACW	NT
Salsola kali	Russian thistle	FACU–, FACU+	FACU	AIF
Salvia azurea	blue sage	UPL		PNF
Schedonnardus paniculatus	tumblegrass			PNG
Schizachyrium scoparium	little bluestem	FACU	FACU–, FACU+	PNG
Schoenoplectus fluviatilis	river bulrush	OBL	OBL	PNEGL
Schoenoplectus heterochaetus	slender bulrush	OBL	OBL	PNEGL
Schoenoplectus pungens	three-square bulrush	FACW+, OBL	OBL	PNEGL
Scirpus acutus	hard-stem bulrush	OBL	OBL	PNEGL
Scirpus validus	soft-stem bulrush	OBL	OBL	PNEGL
Scutellaria parvula	small skullcap	UPL, FACU	FACU	PNF
Securigera varia	crown-vetch	UPL		PIF
Senecio plattensis	prairie groundsel	UPL, FACU	FACU	BPNF
Setaria pumila	yellow bristle grass	FAC	FACU, FAC	AIG
Setaria verticillata	bristly foxtail	FACU, FAC	FAC	AIG
Setaria viridis	green foxtail	FAC*	NI	AIG
Silene antirrhina	sleepy silene	UPL		ANF
Silphium integrifolium	wholeleaf rosinweed	UPL		PNF
Silphium laciniatum	compassplant	UPL		PNF
Silphium perfoliatum	cup-plant	FACU, FACW	FAC	PNF
Sinapis alba	white mustard	UPL		AIF
Sinapis arvensis	corn mustard			AIF

Scientific Name	Common Name	Region 5 Wetland Indicator	National Wetland Indicator	Habit
Sisyrinchium campestre	blue-eyed grass	UPL		PNF
Sisyrinchium montanum	strict blue-eyed grass	FACU, FACW	FAC	PNF
Solanum carolinense	Carolina nightshade	UPL, FACU	UPL	NSF
Solanum interius	inland nightshade			ANF
Solanum ptycanthum	black nightshade	FAC+*	NI	ANF*
Solanum rostratum	buffalobur nightshade	FAC*	NI	ANF*
Solidago canadensis	Canada goldenrod	FACU	FACU, FACU+	PNF
Solidago gigantea	giant goldenrod	FAC, FACW	FACW	PNF
Solidago graminifolia	flat-top goldenrod	UPL		PNF
Solidago missouriensis	Missouri goldenrod	FACU*	NI	PNF
Solidago rigida	stiff goldenrod	FACU	UPL, FACU	PNF
Sonchus arvensis	field sowthistle	UPL, FAC	FAC	PIF
Sonchus oleraceus	common sowthistle	UPL, FACU	FACU	AIF
Sorghastrum nutans	Indiangrass	FACU	UPL, FACW	PNG
Sorghum bicolor	milo	UPL*	NI	AIG*
Sparganium eurycarpum	giant burreed	OBL	OBL	PNEF
Spartina pectinata	prairie cordgrass	FACW	FACW, OBL	PNG
Sphaeralcea coccinea	false red mallow			BPNFHS
Sphenopholis obtusata	prairie wedgegrass	FAC–, FACW+	FACW	APNG
Spirodela polyrrhiza	greater duckweed	OBL	OBL	PNF
Sporobolus compositus (asper)	rough dropseed	UPL, FACU	FACU	PNG
Sporobolus cryptandrus	sand dropseed	FACU-	UPL, FACU	PNG
Sporobolus neglectus	poverty grass	FACU	UPL, FACU	ANG
Sporobolus vaginiflorus	poverty dropseed	FACU	UPL, FACU	ANG
Stachys palustris	marsh hedgenettle	FACW, OBL	OBL	PIF
Stipa comata	needle and thread	UPL		PNG
Stipa spartea	porcupine grass	UPL		PNG
Stipa viridula	green needlegrass	UPL		PNG
Strophostyles leiosperma	slickseed fuzzybean			ANFV
Symphoricarpos occidentalis	western snowberry			PNS
Symphoricarpos orbiculatus	coralberry	UPL, FAC-	FACU-	NS
Symphyotrichum divaricatum	annual saltmarsh aster	,		ABNF
Symphyotrichum ericoides	white heath aster	FACU	UPL, FACU	PNF
Symphyotrichum lanceolatum	panicled aster	FACW	FACW	PNF
Tamarix ramosissima	saltcedar	FAC, FACW	FACW	IT
Taraxacum officinale	common dandelion	FACU	FACU–, FACU+	PIF
Teucrium canadense	American germander	FACW	FAC+, FACW	PNEF
Thalictrum dioicum	early meadow-rue	FACU+, FACW	FAC	PNF
Thinopyrum intermedium	intermediate wheatgrass	UPL		PIG
Thlaspi arvense	field pennycress	FACU?	NI	AIF
Toxicodendron radicans	poison ivy	FACU, FACW	FACU	NWVS
Toxicodendron rydbergii	Rydberg poison ivy	FACU, FACW	FAC	NHS
Tradescantia bracteata	longbract spiderwort	UPL, FAC	FAC	PNF

Scientific Name	Common Name	Region 5 Wetland Indicator	National Wetland Indicator	Habit
Tragopogon dubius	goatsbeard	FACU*	NI	BIF*
Tribulus terrestris	puncturevine	UPL		AIF
Trifolium pratense	red clover	FACU	FACU–, FAC	BPIF
Trifolium repens	white clover	FACU	FACU–, FAC	PIF
Triodanis perfoliata	claspleaf Venus' looking-glass	UPL, FAC	FAC	ANF
Tripsacum dactyloides	eastern gamagrass	FAC, FACW	FAC	PNG
Triticum aestivum	wheat			AIG
Typha angustifolia	narrowleaf cattail	OBL	OBL	PNEF
Typha latifolia	broadleaf cattail	OBL	OBL	PNEF
Typha imes glauca	hybrid cattail	OBL	OBL	PNEF
Ulmus americana	American elm	FAC, FACW	FAC	NT
Ulmus pumila	Siberian elm	FACU*	NI	IT^*
Utricularia vulgaris	bladderwort	OBL	OBL	PNZF
Verbascum thapsus	common mullein	UPL		PNF
Verbena bracteata	prostrate vervain	FACU	UPL, FACW	APNF
Verbena hastata	blue vervain	FAC, FACW+	FACW	PNF
Verbena urticifolia	white vervain	UPL, FAC+	UPL	APNF
Verbena stricta	hoary vervain	FAC, FACU*	NI	PNF*
Vernonia baldwinii	Baldwin's ironweed	UPL, FACW-	FACW-	PNF
Vernonia fasciculata	prairie ironweed	FAC	FAC, FACW	PNF
Veronica peregrina	purslane speedwell	FACU–, OBL	OBL	ANEF
Vicia americana	American purple vetch	FAC?	NI	PNFV
Viola pedatifi da	prairie violet	UPL, FACU	FACU	PNF
Viola pratincola	blue prairie violet	FACU, FAC	FAC-	PNF
Vulpia octoflora	sixweeks-fescue	UPL		ANG
Wolffia columbiana	Columbian watermeal	OBL	OBL	PN/F
Xanthium strumarium	rough cocklebur	FAC	FAC-, FAC+	ANF
Yucca glauca	soapweed	UPL	NI	NT
Zea mays	corn	FAC	NI	AIF

Mammals

Scientific Name	Common Name
Blarina brevicauda	northern short-tailed shrew
Blarina brevicauda	short-tailed shrew
Canis latrans	coyote
Castor canadensis	American beaver
Chaetodipus hispidus	hispid pocket mouse
Corynorhinus townsendii	Townsend's big-eared bat
Cryptotis parva	least shrew
Cynomys ludovicianus	black-tailed prairie dog
Didelphis virginiana	Virginia opossum
Dipodomys ordii	Ord's kangaroo rat
Eptesicus fuscus	big brown bat
Geomys bursarius	plains pocket gopher
Lasionycteris noctivagans	silver-haired bat
Lasiurus borealis	eastern red bat
Lasiurus cinereus	hoary bat
Lepus californicus	black-tailed jackrabbit
Lepus townsendii	white-tailed jackrabbit
Lontra canadensis	northern river otter
Lynx rufus	bobcat
Marmota monax	woodchuck
Mephitis mephitis	striped skunk
Microtus ochrogaster	prairie vole
Microtus pennsylvanicus	meadow vole
Microtus pinetorum	woodland vole
Mus musculus	house mouse
Mustela frenata	long-tailed weasel
Mustela nivalis	least weasel
Mustela vison	American mink
Myotis ciliolabrum	western small-footed myotis
Myotis lucifugus	little brown bat
Myotis septentrionalis	northern myotis
Myotis thysanodes	fringed myotis
Myotis volans	long-legged myotis
Nycticeius humeralis	evening bat
Odocoileus hemionus	mule deer
Odocoileus virginianus	white-tailed deer
Ondatra zibethicus	muskrat
Onychomys leucogaster	northern grasshopper mouse
Oryctolagus cuniculus	European rabbit
Perognathus fasciatus	olive-backed pocket mouse
Perognathus flavescens	plains pocket mouse
Perognathus flavus	silky pocket mouse
Peromyscus leucopus	white-footed mouse
Peromyscus maniculatus	deer mouse
Pipistrellus subflavus	eastern pipistrelle

Mammals

Scientific Name	Common Name	
Procyon lotor	northern raccoon	
Rattus norvegicus	Norway rat	
Reithrodontomys megalotis	western harvest mouse	
Reithrodontomys montanus	plains harvest mouse	
Scalopus aquaticus	eastern mole	
Sciurus niger	eastern fox squirrel	
Sigmodon hispidus	hispid cotton rat	
Sorex haydeni	prairie shrew	
Sorex merriami	Merriam's shrew	
Spermophilus franklinii	Franklin's ground squirrel	
Spermophilus tridecemlineatus	thirteen-lined ground squirrel	
Spilogale putorius	eastern spotted skunk	
Sylvilagus floridanus	eastern cottontail	
Synaptomys cooperi	southern bog lemming	
Tadarida brasiliensis	Brazilian free-tailed bat	
Tamias minimus	least chipmunk	
Taxidea taxus	American badger	
Thomomys talpoides	northern pocket gopher	
Urocitellus elegans	Wyoming ground squirrel	
Vulpes velox	swift fox	
Vulpes vulpes	red fox	
Xerospermophilus spilosoma	spotted ground squirrel	
Zapus hudsonius	meadow jumping mouse	

Amphibians

Scientific Name	Common Name	
Spea bombirons	plains spadefoot toad	
Anaxyrus americanus	American toad	
Anaxyrus cognatus	Great Plains toad	
Anaxyrus woodhousii	Woodhouse's toad	
Acris crepitans	northern cricket frog	
Acris blanchardi	Blanchard's cricket frog	
Hyla chrysoscelis	Cope's gray treefrog	
Pseudacris maculata	Boreal chorus frog	
Gastrophryne olivacea	Great Plains narrowmouth toad	
Rana blairi	plains leopard frog	
Rana catesbeiana	bullfrog	
Ambystoma texanum	smallmouth salamander	
Ambystoma mavortium	eastern tiger salamander	

Reptiles

Scientific Name	Common Name
Apalone spinifera	spiny softshell turtle
Chelydra serpentina	common snapping turtle
Chrysemys picta	painted turtle
Kinosternon flavescens	yellow mud turtle
Terrapene ornata	western box turtle
Aspidoscelis sexlineatus	six-lined racerunner
Holbrookia maculata	lesser earless lizard
Ophisaurus attenuatus	slender glass lizard
Plestiodon fasciatus	five-lined skink
Plestiodon multivirgatus	many-lined skink
Plestiodon obsoletus	Great Plains skink
Plestiodon septentrionalis	prairie skink
Sceloporus consobrinus	prairie lizard
Coluber constrictor	eastern racer
Crotalus viridis	prairie rattlesnake
Diadophis punctatus	ringneck snake
Heterodon nasicus	western hognose snake
Heterodon platirhinos	eastern hognose snake
Lampropeltis calligaster	prairie kingsnake
Lampropeltis triangulum	milk snake
Liochlorophis vernalis	smooth green snake
Nerodia sipedon	northern water snake
Pituophis catenifer sayi	gopher snake
Storeria dekayi	brown snake
Storeria occipitomaculata	redbelly snake
Tantilla nigriceps	plains black-headed snake
Thamnophis proximus	western ribbon snake
Thamnophis radix	plains garter snake
Thamnophis sirtalis	common garter snake
Tropidoclonion lineatum	lined snake
Nerodia sipedon	northern water snake
Pituophis catenifer sayi	gopher (bull) snake
Regina grahamii	Graham's crayfish snake
Storeria dekayi	brown snake
Storeria occipitomaculata	redbelly snake
Tantilla nigriceps	plains black-headed snake
Thamnophis elegans	western terrestrial garter snake
Thamnophis proximus	western ribbon snake
Thamnophis radix	plains garter snake
Thamnophis sirtalis	common garter snake
Tropidoclonion lineatum	lined snake

Taxonomic List of Birds That Have Occurred in the Rainwater Basin

(Order follows the A.O.U. Check-list of North American Birds, 7th ed. Sept. 1998)

Birds of the Rainwater Basin Wetland Management District

After each species name, one space is entered, then the seasonal abundance codes. The letter "m" was used to indicate that the species is not present during a particular season. For example, "American coot *acar*" (abundant in spring, common in summer, abundant in fall, rare in winter) or "California gull *omom*" (occasional in spring, not present in summer or winter, occasional fall).

Nesting species documented in WPAs (waterfowl production areas) are marked with an asterisk (*) in front of the species name. Species accounts may indicate presence during the nesting season, but may not be marked as nesting. For example, frequent nesters in the area such as northern rough-winged swallow are not marked as nesters because WPAs do not provide preferred nesting habitat. For the most part, cavity nesters are excluded (the red-bellied woodpecker prefers mature, natural woodlands) due to the absence of mature or dying trees that typically provide cavities. The Rainwater Basin WPAs are managed as grassland-playa lake ecosystems. Non-native trees and shrubs have been removed on most WPAs. Due to remaining shelter belts on WPAs, a few woodland nesters are marked as nesting if they are known to use shelter belts.

Seasonal Abundance Definitions

Seasons are listed below. Seasonal abundance codes for some species such as shorebirds may be misleading because their fall migration starts in July or August (summer season). For example: "pectoral sandpiper *cccm*" (common in spring, common in summer due to peak migration occurring from mid-August through fall, not present in winter).

A. Seasons:	B. Seasonal Abundance:	
Spring (March–May)	a = abundant: occurring in large numbers	
Summer (June–August)	c = common: certain to be seen in suitable habitat	
Fall (September–November)	u = uncommon: present, but not certain to be seen	
Winter (December–February)	o = occasional: seen only a few times during the season	
	r = rare: seen at intervals of 2–5 years	
	h = hypothetical: within normal range, but never documented or has	
	been extirpated	
	x = outside normal range, but has been documented	

Updated May 4, 2011

Common Name	Scientific Name	$Seasonal\ Abundance$
Swans, Geese, and Ducks		
Black-bellied Whistling-Duck	Dendrocygna autumnalis	xxxm
Bean Goose	Anser fabalis	xmmm
Greater White-fronted Goose	Anser albifrons	arao
Emperor Goose	Chen canagica	xmmm
Snow Goose	Chen caerulescens	aoao
Ross' Goose	Chen rossii	crco
Canada Goose	Branta canadensis	auac
Brant	Branta bernicla	rmrm
Trumpeter Swan	Cygnus buccinator	hxmh
Tundra Swan	Cygnus columbianus	omrm
Wood Duck	Aix sponsa	cuem
Gadwall	Anas strepera	cuco
Eurasian Wigeon	Anas penelope	rmrm
American Wigeon	Anas americana	aoao
American Black Duck	Anas rubripes	rmrr
Mallard	Anas platyrhynchos	acac
Blue-winged Teal	Anas discors	acar
Cinnamon Teal	Anas cyanoptera	uoum
Northern Shoveler	Anas clypeata	acar
Northern Pintail	Anas acuta	auao

Common Name	Scientific Name	Seasonal Abundance
Garganey	Anas querquedula	xmmm
Green-winged Teal	Anas crecca	aoao
Canvasback	Aythya valisineria	umum
Redhead	Aythya americana	cuem
Ring-necked Duck	Aythya collaris	crum
Greater Scaup	Aythya marila	umrm
Lesser Scaup	Aythya affinis	cocm
White-winged Scoter	$Melanitta\ fusca$	xmmm
Black Scoter	Melanitta americana	xmmm
Bufflehead	Bucephala albeola	emem
Common Goldeneye	Bucephala clangula	omum
Barrow's Goldeneye	Bucephala islandica	mmxm
Hooded Merganser	Lophodytes cucullatus	urum
Common Merganser	Mergus merganser	omoo
Ruddy Duck	Oxyura jamaicensis	cucm
Gallinaceous Birds	· ·	
Ring-necked Pheasant	Phasianus colchicus	cccc
Sharp-tailed Grouse	Tympanuchus phasianellus	rhro
Greater Prairie-Chicken	Tympanuchus cupido	0000
Northern Bobwhite	Colinus virginianus	cece
Wild Turkey	Meleagris gallopavo	cece
Loons		
Common Loon	Gavia immer	omrm
Grebes		
Clark's Grebe	Aechmophorus clarkii	xmrm
Western Grebe	Aechmophorus occidentalis	rmrm
Pied-billed Grebe	Podilymbus podiceps	ccem
Horned Grebe	Podiceps auritus	uhrm
Red-necked Grebe	Podiceps grisegena	hmrm
Eared Grebe	Podiceps nigricollis	cocm
Pelicans		
American White Pelican	Pelecanus erythrorhynchos	cocm
Cormorants		
Double-crested Cormorant	Phalacrocorax auritus	cucm
Bitterns, Herons, and Egrets		
American Bittern	Botaurus lentiginosus	ucum
Least Bittern	Ixobrychus exilis	uuom
Great Blue Heron	Ardea herodias	cccr
Great Egret	Ardea alba	omom
Snowy Egret	Egretta thula	uuum
Little Blue Heron	Egretta caerulea	
Tricolored Heron		orrm
	Egretta tricolor Bubulcus ibis	hrrm
Cattle Egret		uoum
Green Heron	Butorides virescens	cucm
Black-crowned Night-Heron	Nycticorax nycticorax	cocm
Yellow-crowned Night-Heron	Nyctanassa violacea	rmrm

Common Name	Scientific Name	Seasonal Abundance
lbises and Spoonbills		
White Ibis	Eudocimus albus	hxxm
Glossy Ibis	Plegadis falcinellus	xmmm
White-faced Ibis	Plegadis chihi	uurm
Roseate Spoonbill	Ajaja ajaja	mxmm
New World Vultures	·	· ·
Black Vulture	Coragyps atratus	mxmm
Turkey Vulture	Cathartes aura	cucm
Osprey, Kites, Hawks, and Eagles	÷	·
Osprey	Pandion haliaetus	omom
White-tailed Kite	Elanus leucurus	xmxm
Mississippi Kite	Ictinia mississippiensis	xmxm
Bald Eagle	Haliaeetus leucocephalus	cmco
Northern Harrier	Circus cyaneus	cucu
Sharp-shinned Hawk	Accipiter striatus	uruu
Cooper's Hawk	Accipiter cooperii	umur
Northern Goshawk	Accipiter gentilis	rmrr
Red-shouldered Hawk	Buteo lineatus	mrrx
Broad-winged Hawk	Buteo platypterus	mxmm
Swainson's Hawk	Buteo swainsoni	cuur
Red-tailed Hawk	Buteo jamaicensis	cucu
Ferruginous Hawk	Buteo regalis	uxuo
Rough-legged Hawk	Buteo lagopus	uhuu
Golden Eagle	Aquila chrysaetos	omoo
Falcons and Caracaras	1 0	
American Kestrel	Falco sparverius	сссс
Merlin	Falco columbarius	umuo
Gyrfalcon	Falco rusticolus	mmmr
Peregrine Falcon	Falco peregrinus	omor
Prairie Falcon	Falco mexicanus	omou
Rails		
Yellow Rail	Coturnicops noveboracensis	rmrm
Black Rail	Laterallus jamaicensis	xxmm
King Rail	Rallus elegans	rrmm
Virginia Rail	Rallus limicola	uuum
Sora	Porzana carolina	cccm
Purple Gallinule	Porphyrio martinica	xmmm
Common Moorhen	Gallinula chloropus	uurm
American Coot	Fulica americana	acar
Cranes	1	I
Sandhill Crane	Grus canadensis	crum
Common Crane	Grus grus	xmmm
Whooping Crane	Grus americana	omom
Plovers	1	
Black-bellied Plover	Pluvialis squatarola	umum

Common Name	Scientific Name	Seasonal Abundanc
American Golden-Plover	Pluvialis dominica	umum
Snowy Plover	Charadrius alexandrinus	rrmm
Semipalmated Plover	Charadrius semipalmatus	umum
Piping Plover	Charadrius melodus	rhrm
Killdeer	Charadrius vociferous	cccm
Stilts and Avocets		
Black-necked Stilt	Himantopus mexicanus	rrrm
American Avocet	Recurvirostra americana	urum
Sandpipers and Phalaropes		
Greater Yellowlegs	Tringa melanoleuca	coem
Lesser Yellowlegs	Tringa flavipes	cuem
Solitary Sandpiper	Tringa solitaria	ccum
Willet	Tringa semipalmata	uoum
Spotted Sandpiper	Actitis macularius	cccm
Upland Sandpiper	Bartramia longicauda	uuum
Eskimo Curlew	Numenius borealis	hmhm
Whimbrel	Numenius phaeopus	omrm
Long-billed Curlew	Numenius americanus	rmrm
Hudsonian Godwit	Limosa haemastica	umxm
Marbled Godwit	Limosa fedoa	umrm
Ruddy Turnstone	Arenaria interpres	rmrm
Red Knot	Calidris canutus	xmrm
Sanderling	Calidris alba	omom
Semipalmated Sandpiper	Calidris pusilla	aucm
Western Sandpiper	Calidris mauri	room
Least Sandpiper	Calidris muuri Calidris minutilla	
	Calidris fuscicollis	cccm
White-rumped Sandpiper	Calidris bairdii	coom
Baird's Sandpiper	Calidris balrati Calidris melanotos	acum
Pectoral Sandpiper		cccm
Sharp-tailed Sandpiper	Calidris acuminata	mmxm
Dunlin	Calidris alpina	umum
Curlew Sandpiper	Calidris ferruginea	mxmm
Stilt Sandpiper	Calidris himantopus	accm
Buff-breasted Sandpiper	Tryngites subruficollis	uuum
Ruff	Philomachus pugnax	xmxm
Short-billed Dowitcher	Limnodromus griseus	uurm
Long-billed Dowitcher	Limnodromus scolopaceus	aucm
Wilson's Snipe	Gallinago delicata	cocm
American Woodcock	Scolopax minor	rmrm
Wilson's Phalarope	Phalaropus tricolor	aocm
Red-necked Phalarope	Phalaropus lobatus	rmrm
Red Phalarope	Phalaropus fulicarius	mxmm
Skuas, Jaegers, Gulls, and Terns		
Laughing Gull	Leucophaeus atricilla	xmmm
Franklin's Gull	Leucophaeus pipixcan	arcm

Common Name	Scientific Name	Seasonal Abundance
Bonaparte's Gull	Chroicocephalus philadelphia	rmrm
Mew Gull	Larus canus	rmmm
Ring-billed Gull	Larus delawarensis	acco
California Gull	Larus californicus	omom
Herring Gull	Larus argentatus	umuu
Common Tern	Sterna hirundo	umum
Forster's Tern	Sterna forsteri	cuem
Least Tern	Sternula antillarum anthalassos	rrrm
Black Tern	Chlidonias niger	acam
Pigeons and Doves		
Rock Pigeon	Columba livia	cccc
Eurasian Collared-Dove	Streptopelia decaocto	0000
White-winged Dove	Zenaida asiatica	mrmm
Mourning Dove	Zenaida macroura	aaao
Inca Dove	Columbina inca	mmxm
Cuckoos and Anis	1	
Black-billed Cuckoo	Coccyzus erythropthalmus	ooom
Yellow-billed Cuckoo	Coccyzus americanus	uuum
Barn Owls		
Barn Owl	Tyto alba	0000
Typical Owls	0	
Eastern Screech-Owl	Megascops asio	uuuu
Great Horned Owl	Bubo virginianus	cucu
Snowy Owl	Bubo scandiacus	mmmx
Burrowing Owl	Athene cunicularia	uuum
Barred Owl	Strix varia	rrrr
Long-eared Owl	Asio otus	0r00
Short-eared Owl	Asio flammeus	uruu
Boreal Owl	Aegolius funereus	mmxm
Nightjars	0 0	
Common Nighthawk	Chordeiles minor	cccm
Chuck-will's-widow	Caprimulgus carolinensis	mrmm
Swifts	1 0	
Chimney Swift	Chaetura pelagica	aacm
Hummingbirds		
Ruby-throated Hummingbird	Archilochus colubris	ooom
Broad-tailed Hummingbird	Selasphorus platycercus	hrrm
Rufous Hummingbird	Selasphorus rufus	mmrm
Kingfishers	4 0	I
Belted Kingfisher	Megaceryle alcyon	uuur
Woodpeckers		I
Lewis' Woodpecker	Melanerpes lewis	rmxm
Red-headed Woodpecker	Melanerpes erythrocephalus	ccco
Red-bellied Woodpecker	Melanerpes carolinus	uuuu
Downy Woodpecker	Picoides pubescens	

Common Name	Scientific Name	Seasonal Abundance
Hairy Woodpecker	Picoides villosus	cccr
Northern Flicker	Colaptes auratus	cccc
Tyrant Flycatchers		
Olive-sided Flycatcher	Contopus cooperi	omom
Eastern Wood-Pewee	Contopus virens	000m
Yellow-bellied Flycatcher	Empidonax flaviventris	rmrm
Acadian Flycatcher	$Empidonax\ virescens$	rmrm
Alder Flycatcher	Empidonax alnorum	rmrm
Willow Flycatcher	$Empidonax\ traillii$	orom
Least Flycatcher	Empidonax minimus	umum
Hammond's Flycatcher	Empidonax hammondii	mmxm
Eastern Phoebe	Sayornis phoebe	uuum
Say's Phoebe	Sayornis saya	urrm
Great Crested Flycatcher	Myiarchus crinitus	cocm
Western Kingbird	Tyrannus verticalis	ecem
Eastern Kingbird	Tyrannus tyrannus	ccem
Scissor-tailed Flycatcher	Tyrannus forficatus	rxrm
Shrikes	·	·
Loggerhead Shrike	Lanius ludovicianus	cccc
Northern Shrike	Lanius excubitor	mmuu
Vireos	· · ·	
White-eyed Vireo	Vireo griseus	rmmm
Bell's Vireo	Vireo bellii	uoum
Yellow-throated Vireo	Vireo flavifrons	rxrm
Warbling Vireo	Vireo gilvus	cucm
Philadelphia Vireo	Vireo philadelphicus	umum
Red-eyed Vireo	Vireo olivaceus	urum
Crows, Jays, and Magpies	·	
Blue Jay	Cyanocitta cristata	cccc
Pinyon Jay	Gymnorhinus cyanocephalus	mmmx
Black-billed Magpie	Pica hudsonia	uuuu
American Crow	Corvus brachyrhynchos	aoac
Larks	•	
Horned Lark	Eremophila alpestris	acaa
Swallows	·	
Purple Martin	Progne subis	cucm
Tree Swallow	Tachycineta bicolor	cocm
Violet-green Swallow	Tachycineta thalassina	xmmm
Northern Rough-winged Swallow	Stelgidopteryx serripennis	cccm
Bank Swallow	Riparia riparia	uuum
Cliff Swallow	Petrochelidon pyrrhonota	ccam
Barn Swallow	Hirundo rustica	aaam
Titmice and Chickadees		
Black-capped Chickadee	Poecile atricapillus	cccc
Tufted Titmouse	Baeolophus bicolor	xxxm

Common Name	Scientific Name	Seasonal Abundance
Nuthatches		
Red-breasted Nuthatch	Sitta canadensis	mxmo
White-breasted Nuthatch	Sitta carolinensis	000U
Creepers		
Brown Creeper	Certhia americana	mooo
Wrens		
Carolina Wren	Thryothorus ludovicianus	roor
Bewick's Wren	Thryomanes bewickii	xmmm
House Wren	Troglodytes aedon	cccm
Winter Wren	Troglodytes troglodytes	rmro
Sedge Wren	Cistothorus platensis	rurm
Marsh Wren	Cistothorus palustris	uuur
Kinglets		
Golden-crowned Kinglet	Regulus satrapa	umur
Ruby-crowned Kinglet	Regulus calendula	omom
Old World Warblers	0	I
Blue-gray Gnatcatcher	Polioptila caerulea	orom
Thrushes		
Eastern Bluebird	Sialia sialis	cucr
Mountain Bluebird	Sialia currucoides	omor
Townsend's Solitaire	Myadestes townsendi	rmro
Veery	Catharus fuscescens	rmmm
Gray-cheeked Thrush	Catharus minimus	umrm
Swainson's Thrush	Catharus ustulatus	cmum
Hermit Thrush	Catharus guttatus	rmrm
Wood Thrush	Hylocichla mustelina	rmrm
American Robin	Turdus migratorius	acac
Mimic Thrushes	Turaus migraiorius	acac
Gray Catbird	Dumetella carolinensis	uuur
Northern Mockingbird	Mimus polyglottos	uuum
Brown Thrasher	Toxostoma rufum	
		cccr
Starlings	Sturnus vulgaris	
European Starling Wagtails and Pipits	Sturnus vulgaris	aaac
· ·	Anthus rubescens	
American (Water) Pipit		emer
Sprague's Pipit Waxwings	Anthus spragueii	omom
	Bombycilla garrulus	
Bohemian Waxwing		mmmr
Cedar Waxwing	Bombycilla cedrorum	cucu
Wood Warblers	17	
Golden-winged Warbler	Vermivora chrysoptera	rmmm
Tennessee Warbler	Vermivora peregrina	emem
Orange-crowned Warbler	Vermivora celata	emem
Nashville Warbler	Vermivora ruficapilla	umum
Northern Parula	Parula americana	umrm

Common Name	Scientific Name	Seasonal Abundance	
Yellow Warbler	Dendroica petechia	cccm	
Chestnut-sided Warbler	Dendroica pensylvanica	umum	
Magnolia Warbler	Dendroica magnolia	umum	
Black-throated Blue Warbler	Dendroica caerulescens	rmrm	
Yellow-rumped Warbler	Dendroica coronata	emem	
Black-throated Gray Warbler	Dendroica virens	xmmm	
Black-throated Green Warbler	Dendroica virens	omom	
Townsend's Warbler	Dendroica townsendi	rmrm	
Blackburnian Warbler	Dendroica fusca	omom	
Yellow-throated Warbler	Dendroica dominica	rmrm	
Pine Warbler	Dendroica pinus	hmrm	
Prairie Warbler	Dendroica discolor	rmrm	
Palm Warbler	Dendroica palmarum	omrm	
Bay-breasted Warbler	Dendroica castanea	omom	
Blackpoll Warbler	Dendroica striata	cmrm	
Black-and-white Warbler	Mniotilta varia	emum	
American Redstart	Setophaga ruticilla	cocm	
Prothonotary Warbler	Protonotaria citrea	rmrm	
Ovenbird	Seiurus aurocapilla	umum	
Northern Waterthrush	Seiurus noveboracensis	umum	
Louisiana Waterthrush	Seiurus motacilla	rmhm	
Kentucky Warbler	Oporornis formosus	rmhm	
Connecticut Warbler	Oporornis agilis	rmxh	
Mourning Warbler	Oporornis philadelphia	rmhm	
MacGillivray's Warbler	Oporornis tolmiei	omrm	
Common Yellowthroat	Geothlypis trichas	cccm	
Hooded Warbler	Wilsonia citrina	rmrm	
Wilson's Warbler	Wilsonia pusilla	umum	
Canada Warbler	Wilsonia canadensis	rmrm	
Yellow-breasted Chat	Icteria virens	ooom	
Tanagers	•	I	
Summer Tanager	Piranga rubra	rmxm	
Scarlet Tanager	Piranga olivacea	omom	
Sparrows and Towhees		I	
Green-tailed Towhee	Pipilo chlorurus	rmrm	
Spotted Towhee	Pipilo maculatus	uoum	
Eastern Towhee	Pipilo erythrophthalmus	umum	
Cassin's Sparrow	Peucaea cassinii	xmmm	
American Tree Sparrow	Spizella arborea	aoaa	
Chipping Sparrow	Spizella passerina	aoar	
Clay-colored Sparrow	Spizella pallida	cher	
Brewer's Sparrow	Spizella breweri	rmrm	
Field Sparrow	Spizella pusilla	cucr	
Vesper Sparrow	Pooecetes gramineus	cocx	
ark Sparrow Chondestes grammacus		cccm	

Common Name	Scientific Name	Seasonal Abundance	
Lark Bunting	Calamospiza melanocorys	ouom	
Savannah Sparrow	Passerculus sandwichensis	cmch	
Grasshopper Sparrow	Ammodramus savannarum	cccm	
Baird's Sparrow	Ammodramus bairdii	umum	
Henslow's Sparrow	Ammodramus henslowii	rrrm	
Le Conte's Sparrow	Ammodramus leconteii	umem	
Nelson's Sharp-tailed Sparrow	Ammodramus nelsoni	rmum	
Fox Sparrow	Passerella iliaca	omor	
Song Sparrow	Melospiza melodia	eucu	
Lincoln's Sparrow	Melospiza lincolnii	erem	
Swamp Sparrow	Melospiza georgiana	uoum	
White-throated Sparrow	Zonotrichia albicollis	cour	
Harris' Sparrow	Zonotrichia querula	cocu	
White-crowned Sparrow	Zonotrichia leucophrys	cruo	
Golden-crowned Sparrow	Zonotrichia atricapilla	rmrm	
Dark-eyed Junco	Junco hyemalis	cmca	
McCown's Longspur	Rhynchophanes mccownii	rmrm	
Lapland Longspur	Calcarius lapponicus	amaa	
Smith's Longspur	Calcarius pictus	omur	
Chestnut-collared Longspur	Calcarius ornatus	omom	
Snow Bunting	Plectrophenax nivalis	rmro	
Cardinals, Grosbeaks, and Allies	·	÷	
Northern Cardinal	Cardinalis cardinalis	cccc	
Rose-breasted Grosbeak	Pheucticus ludovicianus	uurm	
Black-headed Grosbeak	Pheucticus melanocephalus	crem	
Blue Grosbeak	Pheucticus ludovicianus	uuum	
Lazuli Bunting	Passerina caerulea	xmxm	
Indigo Bunting	Passerina cyanea	uuum	
Painted Bunting	Passerina ciris	rmxm	
Dickcissel	Spiza americana	cacm	
Blackbirds and Orioles	·		
Bobolink	Dolichonyx oryzivorus	cccm	
Red-winged Blackbird	Agelaius phoeniceus	acao	
Eastern Meadowlark	Sturnella magna	uuuo	
Western Meadowlark	Sturnella neglecta	acac	
Yellow-headed Blackbird	Xanthocephalus xanthocephalus	aocr	
Rusty Blackbird	Euphagus carolinus	cour	
Brewer's Blackbird	Euphagus cyanocephalus	cuco	
Common Grackle	Quiscalus quiscula	aaao	
Great-tailed Grackle	Quiscalus mexicanus	cccr	
Brown-headed Cowbird	Molothrus ater	acar	
Orchard Oriole	Icterus spurius	cccm	
Baltimore Oriole	Icterus galbula	cccm	
Scott's Oriole	Icterus parisorum	mxmm	

Common Name	Scientific Name	Seasonal Abundance
Finches		
Pine Grosbeak	Pinicola enucleator	xmxm
Purple Finch	Carpodacus purpureus	umuo
House Finch	Carpodacus mexicanus	cccc
Red Crossbill	Loxia curvirostra	mrmo
Common Redpoll	Acanthis flammea	ormo
Pine Siskin	Spinus pinus	uouu
American Goldfinch	Spinus tristis	cccc
Evening Grosbeak	Coccothraustes vespertinus	rmrr
Old World Sparrows	^	
House Sparrow	Passer domesticus	aaaa

Appendix C

Environmental Assessment

SECTION 1 — PURPOSE OF AND NEED FOR ACTION

The Rainwater Basin was once covered by native prairie and was largely isolated from streams and natural drainages. Heavy rains or snow melts would fill the numerous shallow depressions scattered throughout the region. Its geographic location in the mid portion of the central flyway made the Rainwater Basin an oasis of food and rest for millions of birds making their northward migration to their breeding grounds. Waterfowl, shorebirds, and grassland birds would dominate the skies, with raptors following the migration.

Today, the landscape is dramatically changed. The expansive grasslands and numerous wetlands have been replaced with fields of corn and soybeans. Roads traverse the landscape at 1-mile intervals, and small rural communities are scattered within a 10-mile radius of one another. Many of the wetlands have been filled or drained, and their numbers have been reduced to only about 16 percent of their historical level.

The remaining wetlands play an increasingly important role in providing resting and feeding areas for the millions of birds that continue to use the central flyway each spring and fall. However, their function as wetlands has been diminished by sedimentation, nutrient runoff, and reduced water runoff within the watersheds. Waterfowl and shorebirds are forced to crowd into fewer areas and compete for the limited amount of natural food provided by the wetlands.

The proposed Rainwater Basin Expansion Project (Rainwater Basin Wetland Management District Expansion Project) would contribute to the conservation efforts described in such plans as the North American Waterfowl Management Plan, the United States Shorebird Conservation Plan, Partners in Flight, the North American Waterbird Conservation Plan, and the Nebraska Natural Legacy Plan.

Proposed Action

The Service (U.S. Fish and Wildlife Service) is proposing the Rainwater Basin Expansion Project to expand the number of acres in Nebraska's Rainwater Basin that it can own in fee title or hold in easements. Currently, the Service has been authorized to purchase 24,000 acres of wetland habitat within the Rainwater Basin region. To date, 22,023 acres have been acquired. An additional 4,505 acres have been gifted, primarily from other Federal agencies including the Farmers Home Administration. Although the Service owns and manages these gifted properties, they were not acquired under the authority of the National Wildlife Refuge System and therefore are not considered part of the total acreage.

The Service proposes to strategically acquire an additional 9,177 acres in fee title and 5,000 acres in conservation easements (table 1). All purchases would be from voluntary sellers. These 14,177 acres represent 0.36 percent of the total land area of the Rainwater Basin.

Fee-title acquisition would focus on lands that meet one of two criteria: wetland portions that adjoin properties already partially held in fee title by the Service and larger semipermanent wetlands located within a wetland complex of smaller seasonal wetlands. These properties would be managed as WPAs (waterfowl production areas). Management practices would include prescribed burning, livestock grazing, limited haying, and periodic resting (USFWS 2007). The areas would be open to public recreation, including hunting, wildlife viewing, photography, and environmental interpretation and education.

Conservation easements would be purchased on privately owned property containing smaller wetlands. The easements would protect the wetlands from being drained or filled. Surrounding upland buffer areas under easement would be planted with native grasses and protected from commercial and residential development, although haying and grazing would be allowed.

Table 1. Wetland Acquisition Authority within the Rainwater Basin Wetland Management District

	Prior Authorization Acres*	Additional Acres Approved	New Authorization Acres
Fee	24,000	9,177	33,177
Wetland		6,500	
Upland		2,677	
Easement		5,000	5,000
Wetland		2,500	
Upland		2,500	
			38.177

* Current authorization does not distinguish between feetitle and easement acquisition

Project Area

The Rainwater Basin is located near the center of the Great Plains. It encompasses approximately 6,100 square miles, covering portions or all of 21 counties in south-central Nebraska (figure 1) (LaGrange 2005). At its widest, it is 160 miles across, extending from Gosper County to central Seward County. The northern edge parallels the central Platte River, and the southern edge lies about 10 miles north of the Kansas border.

The topography ranges from flat to gently rolling loess plains that historically supported a tallgrass and mixed-grass prairie ecosystem. The area is geologically new and has not developed a complete system of streams to drain surface water. The shallow depressions, formed predominately by wind scouring, are quickly filled with runoff following spring snow melts and heavy rains—thus the name Rainwater Basin. The size of the depressions or wetlands ranges from a few acres to more than 1,000 acres.

The climate is semiarid, with annual precipitation ranging from 21 to 28 inches (west to east). Annual evaporation for small bodies of water averages 46 inches, and about 77 percent of that amount is lost from May through October. Most of the precipitation occurs in the spring and summer. Heavy rains fill the wetlands, but they dry out in a matter of a few weeks. Wind scouring of dry wetland basins has caused the finer silts and loam soils to be removed, while the heavier clays remain in the wetland bottoms. In some wetlands, the impervious clay layer that has formed extends as deep as 72 inches.

The region lies in the center of the central flyway. Migratory birds from the gulf coast states, Mexico, and areas further south funnel through the Rainwater Basin before spreading outward toward the Prairie Pothole Region and areas further north. The flight pattern of the migration resembles the shape of an hourglass, with the Rainwater Basin and the central Platte River being at the narrowest part (figure 2). Prominent wetland areas to the south include the Playa Lakes of Texas, New Mexico, Oklahoma, and Kansas. To the north is the Prairie Pothole Region. The prominence of the constriction emphasizes the importance of the Rainwater Basin as a resting and feeding stopover for millions of migratory birds.

The nearby Platte River complements the value of the Rainwater Basin. In years when drought or spring snowstorms make the wetlands unavailable, many of the birds move to the river.

The Rainwater Basin lies over the Ogallala aquifer, which provides water for irrigated agriculture, primarily corn and soybeans. Waste grain provides food for migrating waterfowl and cranes.

Purpose of and Need for Proposed Action

Recognizing the importance of the Rainwater Basin as stopover and breeding habitat for millions of migratory birds, the Service began protecting wetlands with fee-title acquisition in 1962. NGPC (Nebraska Game and Parks Commission) took the same approach. All properties were purchased from voluntary sellers.

In most situations, it was the owners of the deeper, wetter portions of the individual wetland basins who were willing to sell. Many surrounding owners of the remaining portion of a wetland chose to retain ownership and farm their portion during drier years. This split ownership greatly reduced the effectiveness of the publicly owned portion of the wetland. This is because if a drained wetland has only a small portion in private ownership, the wetland cannot be effectively restored without purchasing the privately held portion. For example, a 200-acre drained wetland with 180 acres in public ownership and 20 acres in private ownership remains effectively drained until the last 20 acres are purchased. These generally small, privately owned tracts that are connected to publicly owned wetlands are referred to as "roundouts."

Now, nearly 50 years after the Service began protecting wetlands with fee-title acquisition, only 8.5 percent (18,067 acres) of the historical wetland acres are in public ownership. Public wetland areas (State and Federal) are represented by 90 distinct properties containing all or portions of 168 wetlands, or 1.5 percent of the 11,000 historical wetlands (USFWS, Grand Island GIS Shop, unpublished).

The partners of the Rainwater Basin Joint Venture (see Related Actions and Activities) examined those wetland acres in private ownership that may hamper

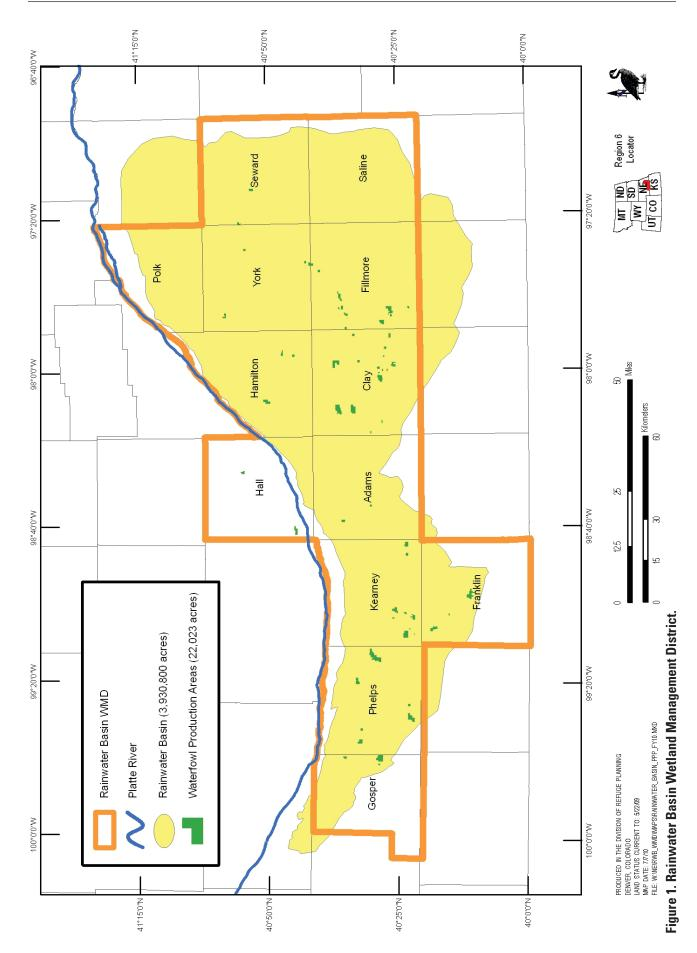




Figure 2. Central flyway's spring migration route.

the ability to manage wetlands owned by the Service or NGPC. The partners also examined the nutritional and energetic needs of all waterfowl while staging in the region. The number of total additional acres needing protection in the Rainwater Basin is based on this collaborative work.

FEE TITLE

Taking into consideration the factors described above, the Rainwater Basin Joint Venture projected that an additional 7,790 wetland acres need to be purchased in fee title by all partners. The Service would strive to acquire 6,500 of these wetland acres. The required upland buffer around these wetlands is estimated to be 2,677 acres. Ownership of properties purchased with the authorization of this proposal would be held by the Service as part of the National Wildlife Refuge System. The properties would be managed as WPAs.

Fee-title acquisition would focus on two types of wetland properties. The primary focus would be on portions of privately owned wetland roundouts that share a boundary with wetlands already owned by the Service. The secondary focus would be on large wetlands that can serve as a core wetland within a complex of smaller, privately owned wetlands.

Currently, 38 WPAs need additional acquisition to complete ownership of the properties' hydric or wetland soil. Adjoining roundout property, which represents a significant portion of the total wetland area, would need to be purchased in fee title to allow full management of the wetland. Adjoining wetland portions that represent a small portion of the wetland and do not significantly impact management on the Service's portion could be protected with conservation easements. Most properties that could serve as core wetlands within a wetland complex are currently drained and would be more difficult to purchase. Both of these acquisition approaches would have a positive effect on bird use within the local area.

CONSERVATION EASEMENTS

The Joint Venture determined that an additional 9,239 acres of wetlands need to be protected by perpetual easements (Andy Bishop, coordinator, Rainwater Basin Joint Venture, Nebraska; personal communication; May 12, 2010). The Service would strive to acquire 2,500 wetland acres and 2,500 upland buffer acres through conservation easements.

Easements purchased by the Service would be grassland-wetland easements that would require the upland to be in permanent grassland. The easement would restrict commercial and residential development, but would allow the landowner to use the property for haying, grazing, and recreation. Allowing access to the property will remain a landowner's right.

The Rainwater Basin Wetland Management District has administered 31 conservation easements within the region since before 2009. Eight of these easements are within the Rainwater Basin, but only one has significant wetland habitat for migratory birds. Since 2009, the Service has acquired five additional grassland-wetland conservation easements within the Rainwater Basin. Those easements, acquired under the current land acquisition authority, follow the same guidelines proposed in this document.

The NRCS (Natural Resources Conservation Service) is expected to be the dominant partner with the Service in obtaining perpetual easements under its WRP (Wetlands Reserve Program). In 2010, the WRP launched a pilot project that allows landowners to sell a WRP easement, with the buyer retaining the right to graze the property with only minimal restrictions. The reason for allowing grazing is that it helps to keep wetlands in an early successional, seed-producing state, making it more valuable to migrating birds.

WATERFOWL NUTRITIONAL NEEDS

The Rainwater Basin is internationally recognized for its importance as a migration stopover. Birds in migration have additional nutrient demands, not only for the actual migration but to reach a body condition needed for egg production (Devries et al. 2008).

Historically, the Rainwater Basin has provided migrating birds with natural foods from thousands of shallow wetlands. It is impossible to estimate how much food these wetlands provided for waterfowl hundreds of years ago, but recent research into the nutrient value of common native wetland plants documents their high value.

The Rainwater Basin Joint Venture has used data on energetic needs and the number of bird-use days in

the Rainwater Basin to estimate that migratory waterfowl need a total of 15.6 billion Kcal (kilocalories) during their stay in the region from both natural and agricultural sources (Rainwater Basin Joint Venture, unpublished report, 2010).

The conversion of wetlands and grassland to cropland has caused migrating waterfowl to feed heavily on waste grain (top chart in figure 3). Although waste grain meets the caloric requirements of waterfowl, it does not provide the amino acids and minerals required in their diet.

One of the goals of the Rainwater Basin Joint Venture is to increase the amount of available energy for waterfowl from natural, nonagricultural foods to 4.4 billion Kcal, or 28 percent of their diet (Rainwater Basin Joint Venture, unpublished report). A 2004 GIS (geographic information system) assessment of available wetland habitat and food indicated that, given their current number and condition, the region's wetlands are capable of only providing 13.6 percent of the birds' dietary needs (USFWS, Grand Island GIS Shop, unpublished).

In addition to loss of wetlands, remaining wetlands with altered hydrology or no active management for wildlife are more prone to developing dense stands of late-successional plants such as reed canary grass, cattail, and bulrush. Research suggests that wetlands dominated by late-successional plants can provide only about one-tenth of the kilocalories (0.025 million Kcal/acre) of wetlands in an early-successional stage (USDA, NRCS 2008).

The proposed action would contribute to meeting the nutritional needs of migratory birds determined by the Rainwater Basin Joint Venture. Better vegetation management in existing wetlands and an increase in the number of wetlands providing natural foods are required. The bottom chart in figure 3 shows where future wetland foods will come from. Acquisition and management of additional wetlands would increase the projected contribution from public wetlands from 5.8 to 21.3 percent. This action would provide the greatest amount of increased nutrition with the fewest number of acres.

Easement purchases and associated management would need to be increased to provide 10.2 percent of needed calories. Short-term wetlands are those that have less than 99-year easements or land use contracts. These wetlands would be expected to provide almost 5 percent of needed calories. Privately owned wetlands that have no protection would be expected to continue to provide 6 percent of the wetland foods.

Decisions to Be Made

The Service's planning team (see appendix B) will complete an analysis of the alternatives. Based on the analysis documented in this environmental assessment, the Service's Regional Director of Region 6, with the concurrence of the Director of the U.S. Fish and Wildlife Service, may make two decisions:

- Determine whether the Service should expand the acquisition authority for the Rainwater Basin Wetland Management District; and,
- If yes, determine whether the selected alternative would have a significant impact on the quality of the human environment. The National Environmental Policy Act of 1969 requires this decision. If the quality of the human environment would not be significantly affected, a finding of no significant impact will be signed and made available to the public. If the alternative would have a significant impact or impacts, completion of an environmental impact statement would be required in order to address those impacts.

Issues Identified and Selected for Analysis

Two public scoping meetings were held in Clay Center and Holdrege, Nebraska, in January 2011. Public comments were taken at these scoping meetings to identify issues to be analyzed for the proposed action. Approximately 33 landowners, citizens, and elected representatives attended the meetings. Additionally, 16 letters providing comments and identifying issues and concerns were received.

The Service's field staff contacted local government officials, other public agencies, and conservation groups that have expressed an interest in and a desire to provide a sustainable future for wetlands in the Rainwater Basin region. Approximately 170 fact sheets were mailed out, and project information was also made available at the Rainwater Basin Wetland Management District and regional planning Web sites.

Many of the comments were related to the biological needs of waterfowl and socioeconomic issues. Comment topics are summarized below.

BIOLOGICAL ISSUES

- Concern about past and future loss of wetlands within the Rainwater Basin
- Concern about providing adequate habitat for spring migration

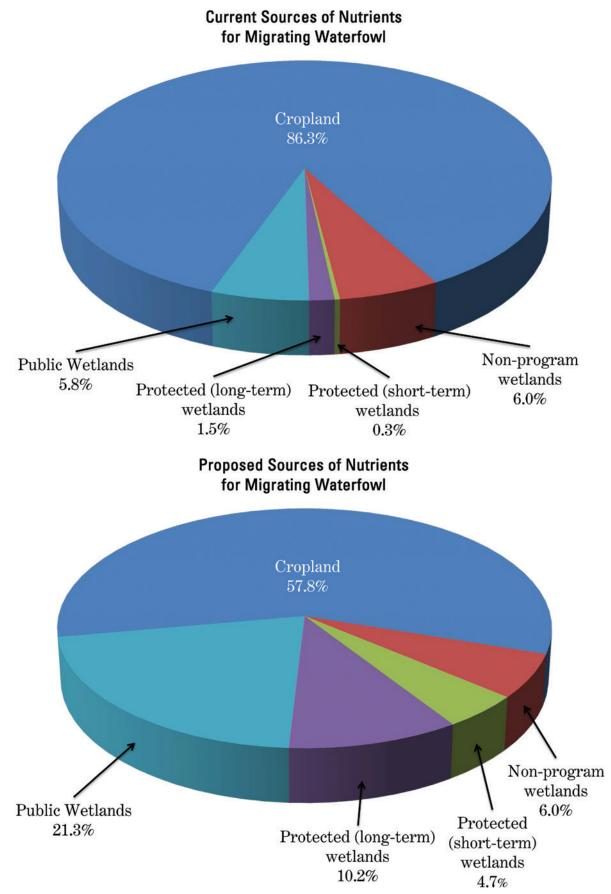


Figure 3. Sources of nutrients for migrating waterfowl.

- Concern about the value of the region for migrating birds and the need to protect declining species
- Concern that farm programs and increased interest in biofuels may cause loss of the remaining unprotected wetlands
- Concern that the energetics model used to determine the number of proposed acquisition acres is not a valid or accurate model
- Concern that wetlands in public ownership are not being managed for the benefit of all wildlife, including pheasants

SOCIOECONOMIC ISSUES

- Concern that land protection discourages or negatively affects economic activity in the area
- Concern about the loss of taxes paid to the county, and that these lost taxes will place a greater burden on local taxpayers
- Concern that acquisition may drive up land prices
- Concern that transition from privately owned farmland to public ownership will decrease the human population and support for schools, roads, and other services
- Concern that local governments should be given more authority to approve or disapprove land acquisitions and to determine the use of public property
- Concern that funding should be made available to compensate landowners for their privately owned wetlands
- Concern that the Service should work with landowners to enhance wetlands on private property

Issues Not Selected for Detailed Analysis

At one of the scoping meetings, the accuracy of the energetics models was called into question. No detailed analysis of this issue was performed for this environmental assessment. This model clearly assumes that the data used to estimate the energetic needs of waterfowl within Rainwater Basin came from a large amount of research not specific to this area. For example, the energetic value (Kcal) of a particular wetland plant studied in another part of the country is assumed to have an energetic value similar to that of the same plant species within the Rainwater Basin. The validity of this assumption is currently unknown and would require site-specific research. The energetic value given to plants in the Rainwater Basin, however, represents the best information available. Information from the energetic model has helped the Service better understand the importance of the Rainwater Basin for migratory waterfowl, not just as a resting area but also as a source of amino acids and minerals.

The issue of land management on WPAs is addressed only in general terms in this document. Land management actions depend on a large number of variables, including existing vegetative conditions, sitespecific objectives, past management actions, seasonal weather conditions, and other planned management actions. In addition, the wetland management district in 2007 developed a CCP (comprehensive conservation plan) (USFWS 2007) for Service lands within the Rainwater Basin that outlined and analyzed land management actions.

A common concern expressed by the public pertains to wetland grazing and pheasant habitat. The Rainwater Basin Wetland Management District commonly receives comments that the Service does not do as much as it could to increase pheasant populations. Although pheasants are recognized as part of the diversity provided by WPAs, the pheasant is a State-managed species and not a Service responsibility. The purpose of the wetland management district, as described in the Migratory Bird Hunting and Conservation Stamp Act, is to manage migratory birds.

National Wildlife Refuge System and Authorities

The mission of the National Wildlife Refuge System is to administer a national network of lands and waters for the conservation, management, and, where appropriate, restoration of fish, wildlife, and plant resources and their habitats within the United States for the benefit of present and future generations of Americans.

Lands acquired under the proposed action would be administered as part of the Refuge System in accordance with the National Wildlife Refuge System Administration Act of 1966 and other relevant legislation, Executive orders, regulations, and policies.

Conservation of additional wildlife habitat in the Rainwater Basin region would also continue to be consistent with the following laws, policies, and management plans:

- Migratory Bird Treaty Act (1918)
- Migratory Bird Conservation Act (1929)
- Migratory Bird Hunting and Conservation Stamp Act (1934)
- U.S. Fish and Wildlife Act (1956)
- Land and Water Conservation Fund Act (1965)
- North American Wetlands Conservation Act (1968)
- Endangered Species Act (1973)

- North American Waterfowl Management Plan (1994)
- National Wildlife Refuge System Biological Integrity, Diversity, and Environmental Health (2001)
- Migratory Non-Game Birds of Management Concern in the U.S. (2002)

Related Actions and Activities

The Service is working with other public and private entities to maintain wildlife habitat within the Rainwater Basin region. Many organizations in Nebraska have recognized the ecological significance of the region and the need to promote conservation in concert with production agriculture. Wetland acquisition and restoration in the area have been done by the NGPC, NRCS, Ducks Unlimited, and The Nature Conservancy. Local natural resource districts have worked closely with conservation partners to maintain a balance between wetland habitats and agriculture.

In 2007, the wetland management district developed a CCP (Comprehensive Conservation Plan) (USFWS 2007) for Service lands within the Rainwater Basin. The document identifies land management activities planned by the Service through 2022. The need for additional land acquisition was identified as important in the draft CCP sent out for public comment and the subsequent final document.

RAINWATER BASIN JOINT VENTURE

The Rainwater Basin was identified as a habitat of major concern by the North American Waterfowl Management Plan, establishing it as a focus area for a joint venture (NAWMP 1986). Partners involved in the formation of the joint venture included the Service, the NGPC, Ducks Unlimited, the NRCS, Little Blue Natural Resource District, and the National Audubon Society. Its current partners include many of these same organizations as well as other natural resource districts, The Nature Conservancy, and private landowners.

The Rainwater Basin Joint Venture is currently in the process of rewriting its Implementation Plan (Gersib et al. 1992). The newer version is expected to identify a need to acquire an additional 20,000 acres (about 60 percent of which would be perpetual easements). One proposed strategy is developing working landscapes, which would involve the purchase and restoration of wetlands and grasslands, with the property being resold to the private sector once a conservation easement has been established. The easement would allow livestock grazing and dryland haying, but no farming. The right to allow public access would also remain with the landowner. This approach would protect wetlands, restore grasslands, and provide agricultural income to the landowners.

PARTNERS FOR FISH AND WILDLIFE PROGRAM

PFW (Partners for Fish and Wildlife Program) is administered by the Service; it provides financial and technical assistance, and works cooperatively with landowners to voluntarily restore and enhance wildlife habitat on private land. The program was implemented in Nebraska in 1991 and has been growing ever since. Since the early 1990s, approximately 400 projects have been accomplished statewide, resulting in a substantial amount of habitat restored for Federal trust species such as migratory birds and threatened and endangered species. In Nebraska, the predominant wetland restoration and enhancement techniques involve restoring the natural hydrology through the blocking of drains, breaking tiles, filling in concentration pits, removing sediment, installing grass buffers, installing fences along stream corridors, and addressing problems throughout the watershed. Wetland enhancement activities include working with the landowners to better manage the wetland through the use of grazing, having, discing, and burning. Upland and riparian areas are restored and enhanced through installing cross fencing, providing alternative sources of water, and developing grassland/grazing management plans. Prairie restoration along the central Platte River involves the conversion of cropland to a high-diversity mixture ranging from 100 to 200 species of locally harvested native grasses and forbs.

DUCKS UNLIMITED

Ducks Unlimited has long recognized the Rainwater Basin as a focus area for wetland conservation efforts. Its goal is to secure a base of wetland complexes to restore the region's function for waterfowl. In 2002, it began acquiring the Verona Complex in the central portion of the Rainwater Basin. Much of the property, including both the wetland and the surrounding upland, has required restoration. Ducks Unlimited's Rainwater Basin initiative uses multiple approaches, consisting of land acquisition, wetland restoration, wetland management, and affecting public policy. The land acquisition portion involves the purchase of land containing existing or restorable wetland habitat. Once Ducks Unlimited has restored the wetlands, the property may be sold to a public agency or to a private buyer with a conservation easement in place. The proceeds from the sale are then used to repeat the process.

NEBRASKA GAME AND PARKS COMMISSION

NGPC continues to work toward acquisition, restoration, and management of Rainwater Basin wetlands. Currently, it owns approximately 6,700 wetland acres. Its philosophy of acquisition, restoration, and management of its lands mirrors that of the Service. NGPC also faces the problems of split ownership and is working toward acquiring roundouts to improve the functionality of its wetlands.

NGPC developed the Nebraska Legacy Plan (Schneider et al. 2005), which is Nebraska's "Comprehensive Wildlife Conservation Strategy." Such plans are required by Congress for all States. The plan was developed by a partnership team made up of 20 Federal and State agencies, nongovernmental organizations, and the Ponca Tribe of Nebraska. This document has become the guiding document for conservation groups throughout the State.

The plan identifies the Rainwater Basin as a biologically unique landscape. Key concerns identified for this region include the spread of invasive species, conversion of natural habitats, alteration of grazing and burning regimes, and drainage and sedimentation of existing wetlands.

NATURAL RESOURCES CONSERVATION SERVICE

The NRCS is one of the major partners in wetland conservation in the region. Most of its recent work has been associated with the national Wetlands Reserve Program, a voluntary program to restore wetlands. The program has three options for landowners: permanent conservation easements, 30-year conservation easements, or a simple cost-share restoration agreement. Lands enrolled in a conservation easement have both the wetlands and the surrounding upland restored. Within the Rainwater Basin, Wetlands Reserve Program contracts scattered across the Rainwater Basin Wetland Management District have restored and protected approximately 7,077 acres (Randy Epperson, program manager, Natural Resource Conservation Service, Nebraska; personal communication; 2011).

Recently, the NRCS granted a variance to the Wetlands Reserve Program within Nebraska. The variance will allow the sellers of conservation easements to retain grazing rights. The basis of the variance is that grazing is a critical, natural process in sustaining shallow, playa wetlands.

In addition, because of the intense agriculture and history of wetland drainage within the Rainwater Basin, the Nebraska office of NRCS in 2010 approved an application that requested a variance to allow center pivot irrigation equipment to traverse portions of wetlands and uplands protected under the Wetlands Reserve Program. However, numerous wetlands remain drained and without conservation protection because farmers need to run one or more pivot wheels across a wetland, which is generally not allowed under the Wetlands Reserve Program.

The Farm Service Agency, with technical assistance from the NRCS, administers the CRP (Conservation Reserve Program), which emphasizes support for working livestock-grazing operations, enhancement of plant and animal biodiversity, and protection of grassland under threat of conversion to other uses for 10 to 15 years. Participants voluntarily limit future development and cropping uses of the land. At the same time, participants retain the right to conduct common livestock-grazing practices and operations related to the production of forage and seeding, subject to certain restrictions during nesting seasons of bird species that are in significant decline or are protected under Federal or State law.

NEBRASKA ENVIRONMENTAL TRUST

By a vote of the people, the Nebraska Environmental Trust was established in 1992 to use 44.5 percent of the State's lottery proceeds for the purpose of conserving, enhancing, and restoring natural physical and biological environments across the State. During its 19-year existence, millions of dollars have been provided toward conservation of wetlands within the Rainwater Basin region. The projects funded by the trust have included fee and easement acquisition, restoration, research, monitoring, and public outreach projects.

TRI-BASIN NATURAL RESOURCE DISTRICT

The Tri-Basin Natural Resource District, located in the western portion of the Rainwater Basin, currently owns and manages a large wetland and two conservation easements that protect privately owned wetlands. In addition, an imposed moratorium on groundwater development has prompted the district to begin exploring ways to reduce groundwater use and to increase groundwater recharge. One such program would be water banking, in which water allocation in one area would be transferred to another area. This type of program leads the way to having drained wetlands restored as marginal farm lands are taken out of irrigation. Other natural resource districts within the Rainwater Basin are also looking at ways to better manage groundwater use for agriculture.

Habitat Protection and the Acquisition Process

Wetland habitat protection would occur through the purchase of fee-title and conservation easements. It is the long-established policy of the Service to acquire minimum interest in land from willing sellers to achieve habitat acquisition goals.

The acquisition authorities for the proposed expansion are the Migratory Bird Hunting and Conservation Stamp Act of 1934, also known as the Duck Stamp Act (16 U.S.C. 718-718h; 48 Stat. 51, as amended); the North American Wetlands Conservation Act (16 U.S.C. Sec. 4401); and the Land and Water Conservation Fund Act of 1965 (P.L. 88-578, Title 16). The Migratory Bird Hunting and Conservation Stamp Act money used to acquire property is received from Federal Duck Stamp revenue. The North American Wetlands Conservation Act funds are from congressional appropriations, Migratory Bird Treaty Act fines, and various Federal accounts. The Land and Water Conservation Fund is derived primarily from oil and gas leases on the Outer Continental Shelf, motorboat fuel tax revenues, and sale of surplus Federal property.

There could be additional funds to acquire lands, waters, or interest therein for fish and wildlife conservation purposes through congressional appropriations, donations from nonprofit organizations, and other sources.

The basic considerations in acquiring interest in property are the biological significance of a wetland, the feasibility of restoring wetland habitat, and landowner interest in the program. Fee-title acquisition would focus on two areas: wetland portions that adjoin properties in fee title by the Service, and larger semipermanent wetlands located within a wetland complex of smaller seasonal wetlands. These properties, once acquired, would be managed as WPAs.

Conservation easements would be purchased in perpetuity on privately owned property containing smaller wetlands located in cropland and grassland. The easements would protect the wetlands from being drained or filled. Surrounding upland buffer areas under easement would be planted and remain in grass. All other property rights, including grazing, haying, and public access, would remain with the landowner.

Purchases would occur from willing sellers only and would be subject to available funding.



A waterfowl production area in late spring.

SECTION 2 — ALTERNATIVES, INCLUDING THE PROPOSED ACTION

This section describes the two alternatives identified for this project that were developed according to NEPA (National Environmental Policy Act) § 102(2) (E) requirements to "study, develop, and describe appropriate alternatives to recommended courses of action in any proposal which involves unresolved conflicts concerning alternative uses of available resources." In addition, alternatives that were eliminated from detailed study are briefly discussed, including the reasons they were not further examined. The following alternatives were analyzed:

- the no-action alternative
- the proposed action, which gives the Service the authority to expand its acquisition authority from its current level of 24,000 acres to 38,177 acres

The alternatives consider the effects of expanding land acquisition within the wetland management district boundary identified in this environmental assessment.

Alternative A (No Action)

Under alternative A, wetland acquisition would continue until the Service has reached its current authorization of 24,000 acres. After the authorization level has been reached, any additional acres that would come under Service ownership within the Rainwater Basin would come from donations or gifts from landowners, conservation organizations, and other government agencies. Wetland habitat management and restoration would continue on lands owned by the Service to help meet the needs of migratory birds. Refuge revenue sharing payments would continue to be made to counties with Service lands.

Under this alternative, many of the privately owned wetlands that are vulnerable to drainage or other destruction may be lost. The burden to protect wetlands without compensation would lie more heavily on private landowners, and a majority of marginal cropland would not be restored.

Alternative B (Proposed Action)

Under alternative B, the Service would increase its land acquisition goal from 24,000 acres to 38,177 acres within the Rainwater Basin Wetland Management District. All lands would be acquired from willing sellers, with acquisition occurring over as many years as necessary to reach the new goal.

The Service would seek to purchase an additional 9,177 acres in fee title and 5,000 acres in conservation easements over the existing goal. Lands targeted for acquisition would be according to a prioritization system established by the Rainwater Basin Joint Venture. This system was developed by biologists from different agencies and organizations to identify and ensure protection of those wetlands that best meet the biological needs of migratory waterfowl and shorebirds.

Within the rating system, fee-title acquisition will meet one of two criteria: privately owned portions of wetlands adjoining existing WPAs and large wetlands that are part of a complex of numerous small wetlands. Conservation easements purchased from willing sellers would focus on small wetlands that are part of a large complex of wetlands.

Lands purchased in fee title would be managed as WPAs and be open to public use.

Conservation easements purchased from willing sellers would prohibit destruction of wetland habitat. In addition, the surrounding upland included in the easement would be required to be maintained as grassland. The landowner would retain access, grazing, and haying rights. Easements would be managed by the Watershed Management District. Monitoring would include periodic reviews of land status through correspondence and meetings with landowners or land managers to ensure that the stipulations of the conservation easement are being met. Photographs would be taken at the time the easements are established in order to document baseline conditions.

Refuge revenue sharing would be paid to counties for Service lands in fee-title ownership. Taxes on lands containing a conservation easement would continue to be paid by the landowner.

Alternatives Considered but Not Studied

There was no further analysis conducted for the following two alternatives for the reasons described below.

WETLAND PROTECTION AND ENHANCEMENT THROUGH PARTNERSHIPS

One alternative that was considered was developing a program similar to CRP that would pay landowners for protecting their wetlands from being altered or destroyed for a period of 10 years. The contract would be available for renewal every 10 years. This alternative would not ensure the protection of wetlands for the long term. Like CRP lands, wetlands would become vulnerable to drainage when crop prices make it profitable to convert such wetlands to cropland. Furthermore, the Service has an active Partners for Fish and Wildlife Program in the area, which can be used if selling the land is not an option for a landowner.

COUNTY ZONING

In a traditional approach used by counties and municipalities, the local government would use zoning as a means of designating what type of development could occur in an area. Nebraska law grants cities and counties the authority to regulate land use, and engaging in planning and zoning activities is therefore optional. However, zoning may be subject to frequent changes and would not ensure the long-term protection of wetlands.

SECTION 3 — AFFECTED ENVIRONMENT

Biological Environment

CLIMATE

The region's climate is semiarid, with annual precipitation ranging from 21 to 28 inches (west to east). Annual evaporation for small bodies of water averages 46 inches; about 77 percent of that amount is lost from May through October. Most of the precipitation occurs in the springtime and during summer thunderstorms. Heavy rains fill the wetlands, but quickly dry in a matter of a few weeks. Wind scouring of wetland bottoms has removed the finer silts and loam soils, while the heavier silt clays remain in the wetland bottoms. In some wetlands, the impervious clay layer that has formed extends as deep as 72 inches.

CLIMATE CHANGE

Current climate change projections for the Great Plains are for warmer temperatures and increased precipitation. The increase in precipitation is expected to be quite variable across the Great Plains, but will be less than what is needed to offset the increase in temperatures. The result will likely be warmer, drought-like conditions. Intense precipitation events are projected to increase, causing more runoff, pollution, and soil erosion problems. Droughts and floods are expected to occur more frequently. The problems caused by climate change will be further compounded by invasive species that will be able to adapt quickly to fluctuating extreme water conditions.

ADAPTATION, MITIGATION, AND ENGAGEMENT

The Service's strategic response to climate change involves three core strategies: adaptation, mitigation, and engagement (USFWS 2009). Through adaptation, the impacts of climate change on wildlife can be reduced by conserving habitats that are expected to be resilient. The Rainwater Basin Expansion Project would provide an anticipatory, rather than a reactive, response. As preserving migratory corridors becomes increasingly important, the Rainwater Basin will continue to provide a stopover area for shorebirds and waterfowl within the central flyway.

Under the expected changes in climate, waterfowl use of the area may increase significantly because most precipitation occurs in early spring and because precipitation events are expected to be more intense in the future. Another factor that may play a significant role in bird use will be the anticipated decline in precipitation and wetlands in other portions of the country.

Carbon sequestration forms one of the key elements of mitigation. The Rainwater Basin Expansion Project

would have a mitigating effect on climate change by capturing carbon. Wetlands that are currently drained and being farmed at the time of purchase would be restored to wetland habitat. Surrounding upland buffer areas would be restored to native warm-season grasses and forbs. Prairie vegetation stores carbon in its deep fibrous roots, with approximately 80 percent of the plant biomass located below ground. Since the land would no longer be farmed, a large amount of carbon is expected to be sequestered.

Engagement involves cooperation, communication, and partnerships to address the conservation challenges presented by climate change (USFWS 2009). The Rainwater Basin Expansion Project would serve as a model for engagement by working with farmers and landowners; nongovernmental organizations such as The Nature Conservancy, Ducks Unlimited, and Pheasants Forever; State and local agencies such as the NGPC and local natural resource districts; and Federal agencies including the NRCS.

GEOLOGIC RESOURCES

The Rainwater Basin lies in the flat to gently rolling, mixed-grass, loess plains of south-central Nebraska. This area is geologically new and has not developed a complete system of streams to drain surface water. It is from this characteristic that the area received its name: Rainwater Basin.

Wind-deposited Peorian Loess occurs extensively across the basin and has been stable for about 10,000 years (Keech and Dreezen 1959). Upland soils that formed in wind-deposited material include Crete, Hastings, Holdrege, Hord, and Uly (Kuzila 1984). The soils are suitable for farming, with about 80 percent of the land being planted with crops. The shallow, flat depressions formed predominantly by wind scouring are often referred to as playa wetlands because of their formation process and ephemeral (water levels lasting for a brief time) nature. Radiocarbon dating indicates that the wetlands were created near the end of the ice age, 20,000 to 25,000 years ago. Some depressions may have been enlarged and new ones created as recently as 3,000 years ago (Farrar 1996). Over thousands of years, minute clay particles accumulated in the bottoms of the depressions, allowing water to pond above the soil surface. The impervious clay layers are 6 to 72 inches thick. The wetland soils are predominantly Butler, Fillmore, Scott, and Massie (Kuzila and Lewis 1993, Kuzila 1994).

HABITAT

History of Land Development

In contrast to the thick clay in the depressions, the upland soils are very productive silts and loams used for agriculture. At the end of the 1800s, the rich soil was being cultivated, and by the 1910s, larger wetlands were being converted to cropland. In the 1950s, irrigation canals and large-volume wells expanded gravity-flow irrigation, causing smaller wetlands to be filled and their watersheds to be reshaped.

Water concentration pits were constructed to collect irrigation runoff at the lowest parts of the fields in areas that would normally be wetlands. The pits were an effective way to both drain a wetland and gain excavated material to fill the remaining portion of the wetland. The use of concentration pits was extensive. The Service identified 11,859 concentration pits totaling 7,506 acres within the Rainwater Basin in 2004 (USFWS, Grand Island GIS Shop, unpublished). Their water storage capacity is estimated to be about two-thirds of the region's historical wetland storage capacity.

A 1984 (Schildman and Hurt 1984) wetland survey estimated that approximately 4,000 wetlands once existed that covered over 100,000 acres. More recent soil surveys, however, estimate that the original number of wetlands was much higher and covered about twice that number of acres.

In the early 1970s, the loss of wetlands further increased with the development of center pivot irrigation technology. Pasture ground containing wetlands was broken up, drained, and combined with other cropland to form large (160-acre) fields that would support center pivots. The 2004 assessment estimated that only 16 percent (1,693) of the historical wetlands retained some wetland function. Those wetlands total about 38,500 acres.

Many of the former wetlands were intentionally leveled or have been filled with culturally accelerated sediment. Nearly all the remaining wetlands have been affected by surrounding land use. The greatest effect has been the reduction of the watershed's ability to provide enough water to allow the wetlands to function naturally. As more upland has been converted to cropland, sedimentation caused by runoff has increased. In the last 40 years, the use of chemicals and fertilizers in crop production has brought pesticides and high levels of nutrients into the wetlands.

Wetlands in larger watersheds used to retain water on a semipermanent basis. Now with the reshaping of the landscape, creation of roads and ditches, sedimentation, and cultivation practices, even unaltered wetlands cannot function properly and most of them have become more ephemeral.

The loss of pastureland not only affected water quality from runoff, it effectively reduced livestock

available for grazing remaining wetlands. Wetlands that once supported livestock grazing and remained open for waterfowl became choked with cattail and bulrush.

Past Wetland Protection and Land Use within Watersheds

Many of the problems that are affecting the wetlands go beyond what is actually happening within each wetland to the surrounding land uses. These problems include intense cultivation, land leveling, large livestock confinement areas, and lack of grazing livestock.

Cultivation of upland areas increases soil erosion and sedimentation of wetlands, a process that has been going on in some areas for more than 150 years. Runoff and erosion also transport pesticides and excessive levels of nutrients to the wetlands. In some larger watersheds, seasonal heavy rains are known to occur with enough intensity that residual cornstalks are transported to ditches and waterways. Restoration work on these wetlands often includes sediment removal, especially near the fluvial area of waterways.

Land leveling, as discussed earlier, began with the conversion from dryland farming to gravity flow irrigation. Effective gravity-flow irrigation requires a uniform, gentle slope across the field to allow water released on the upper end of the field to flow gently down toward the lower end. Any wetland or depression in the middle of the field that pooled water was filled. The common practice was to dig large water concentration pits to collect any water that reached the lower end of the field. Soil material removed from the pit was used to fill the remaining portion of the wetland to allow more area to be farmed. The result of this practice was that only the larger wetlands that could not be economically filled or drained remained as wetlands.

Both economic conditions and the availability of cheap corn for feed encouraged large livestock confinement facilities. Many of these were built on poorer, steeper land—often in close proximity to a wetland. Although State regulations control most of the contaminant concerns, large runoff events and operator violations sometimes place these contaminants in wetlands.

The ability of many of the remaining wetlands to function has deteriorated. Sedimentation has resulted in reduced water depth, loss of portions of the watershed's runoff has shifted wetlands toward more seasonal water retention, aquatic vegetation has increased, and, with the absence of grazing livestock, the wetlands have become choked with monotypic stands of cattail, bulrush, and reed canarygrass.

Wetland drainage and conversion is the main threat to the Rainwater Basin wetlands. Over the past decade, wetland loss from drainage and filling has been extensive. Wetland drainage was widespread even before efforts were made to determine the number of wetlands that existed in the region.

Estimates of the number of historical wetlands are based primarily on soils maps, which show the extent of hydric soils on the landscape. That estimate is 11,000 historical wetlands totaling 204,000 acres (USFWS, Grand Island GIS Shop, unpublished). GIS analysis and high-resolution aerial photography allow for an accurate measure of wetland acres. Current estimates are that 38,500 acres of wetlands remain. The number of functional wetlands has declined to 1,693 (2004 data, USFWS, Grand Island GIS Shop, unpublished). This is about 16 percent of the historical number.

Each year, the slow degradation of wetlands continues. Shallow depressions that are being farmed are slowly filling with sediment from the adjacent upland. Years of farming and pesticide application have adversely affected native vegetation and invertebrates. Farming practices such as no-till farming reduce the amount of soil erosion, but may also reduce the amount of water runoff reaching the depression.

Most of the larger wetlands have been fully or partially drained. Those that have retained some functionality are slowly being subjected to the same forces as the smaller depressions: sedimentation, agricultural chemical runoff, and decreased surface water running into the wetland. Years of no farming or grazing encourages invasion by reed canarygrass, cattail, bulrush, and trees. In general, lack of grazing, burning, and disturbance greatly reduces the value of the wetland for migratory birds. Wetlands that retain a higher level of functionality still capture enough of the watershed's runoff to provide aquatic vegetation, invertebrates, and water for migrating birds, but these remaining wetlands are being subjected to the same adverse effects as the more disturbed wetlands.

An additional threat to some of the wetlands is nutrient and waste runoff from large livestock confinement areas. Animal waste in feedlots is hauled to surrounding fields. Although State regulations are in place to control runoff, heavy rain events can cause rapid runoff carrying waste and chemicals that reach wetlands. Since the wetlands are within a closed drainage, the nutrients and pollutants are not flushed out but accumulate within the wetlands.

There are many factors driving the continued conversion of wetlands within the Rainwater Basin. The assumption is that the wetlands that were easy and economically feasible to drain have already been drained and converted. Each year, however, additional wetlands are lost. Some of the common causes for the continuing loss of wetlands are changes in Farm Bill regulations, commodity prices, increased crop insurance subsidies, and new irrigation and farming technologies. Commodity prices and crop insurance serve as a safety net for farming the more risky lands. New irrigation technologies allow for chemigation, control of water delivery, and easier access across wet areas and steeper slopes. No-till farming allows for more economical farming in more arid areas than were possible in years past. In recent years, impending moratoriums on groundwater development have stimulated developers and producers to convert more land to cropland.

Property taxes, low livestock prices, and low production rates from dryland farming cause landowners to continually look for ways to make every acre financially productive, reducing the incentive to keep a privately owned wetland.

The conversion of wetlands and grassland has also caused birds to concentrate into fewer areas, increasing the risk of disease outbreaks and competition for natural foods. Waste grain has replaced much of the natural foods in waterfowl diets. Although corn meets the caloric requirements, it is deficient in many of the nutrients found in natural foods (Baldassare and Bolen 1994, Krapu et al. 2004).

Current Protection Status

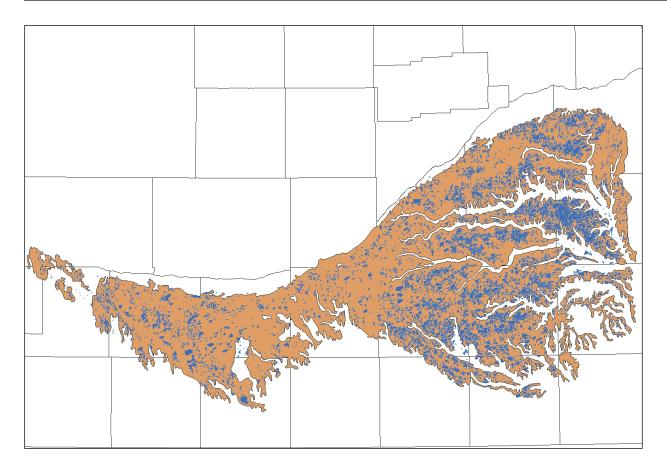
Service acquisition has focused on purchase and protection of the larger wetlands. Over the decades, as the smaller surrounding wetlands have been lost, the wetlands purchased by the Service have become isolated. In some portions of the Rainwater Basin, acquisition needs to focus on protecting the smaller wetlands that make up a complex, while in other portions, a larger core wetland needs to be restored to create a complex. Figure 4 shows the change in spatial distribution of wetlands throughout the region (US-FWS, Grand Island GIS Shop, unpublished).

From 2000 to 2008, aerial surveys were conducted every spring by the station biologist to document the amount of migratory bird habitat available. A total of 17,984 acres of public wetlands was surveyed. Of that total, the average amount of suitable habitat (described as any habitat containing water) was 5,582 acres. This means that an average of 32 percent of the public wetland acres was suitable migration habitat. Some of those wetlands were supplemented with groundwater pumped by the Rainwater Basin Wetland Management District and the NGPC.

Groundwater

Most of the groundwater in the Rainwater Basin area has little or no influence on maintaining wetland water levels. The majority of the groundwater is located more than 50 feet underground, and in some areas the groundwater is more than 400 feet deep. One area east of the Tri-County canal has groundwater levels that are less than 50 feet deep due to artificial groundwater mounds that have developed near the surface (Ekstein and Hygnstrom 1996).

The development of center pivot irrigation in the last third of a century has placed a great demand on the groundwater underlying Rainwater Basin. Irrigation, compounded by extensive drought, has caused



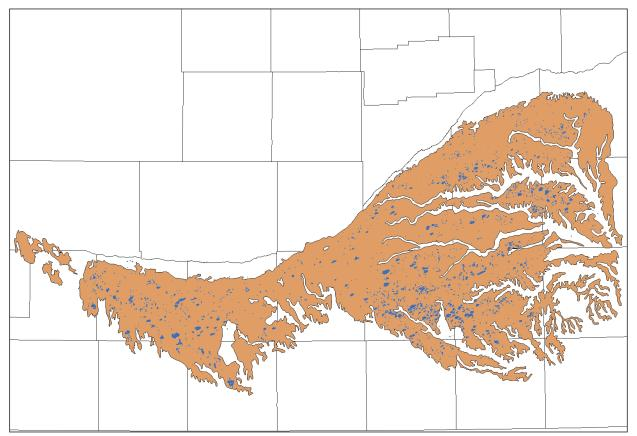


Figure 4. Historical (top) and current (bottom) wetland distribution and abundance (blue area) within the Rainwater Basin.

the State legislature to pass legislation to help control groundwater declines. Only the extreme western edge of the Rainwater Basin Wetland Management District lies within an over-appropriated natural resource district. Some of the natural resource districts located within the Rainwater Basin, however, have placed a moratorium on new wells and are requiring stricter monitoring of pumping.

There is some groundwater recharge below Rainwater Basin wetlands. Percolation occurs as macropore flow through desiccation cracks that form during dry conditions (Wilson 2010). However, soil percolation decreases as clays expand and fill the desiccation cracks (Wood 2000, Wilson 2010). Research from playa lakes in Texas and New Mexico has shown similar recharge characteristics (Wood 2000).

Artificially pumping groundwater into the wetlands has made a dramatic difference in amount of habitat on WPAs. The average suitable habitat for WPA wetlands not pumped was 22 percent of the total wetland acres. For WPA wetlands pumped, the average suitable habitat was 39 percent of the total wetland acres.

WILDLIFE

Rainwater Basin serves as a critical resting and feeding stopover area for millions of waterfowl during spring migration. It is estimated that waterfowl using the area each spring include 7.5 million ducks and 2.1 million geese. Gersib et al. (1989) documented that 50 percent of the mid-continent mallards and 30 percent of the continental northern pintails migrate through during spring migration. Nearly 90 percent of the midcontinent population of greater white-fronted geese has been documented to use this region during their spring migration.

A total of 329 species of birds have been observed within the Rainwater Basin, including 41 species of shorebirds and 35 species of waterfowl. Between 200,000 and 300,000 shorebirds migrate through in the spring. Common grassland species include northern harrier, northern bobwhite, ring-necked pheasant, greater prairie-chicken, dickcissel, western meadowlark, bobolink, field sparrow, and grasshopper sparrow.

Spring migration usually starts with a buildup of Canada geese on the Platte River until the Rainwater Basin wetlands begin to thaw. Snow geese, greater white-fronted geese, and mallards begin to peak by mid- to late February. In early March, northern pintail numbers peak, followed by Ross's geese and greenwinged teal. The remaining divers and puddle ducks usually peak during mid- to late March.

Most shorebirds pass through between April 15 and May 15. According to Jorgensen (2004), the most common spring shorebird migrants are black-bellied plover, American golden-plover, semipalmated plover, greater yellowlegs, lesser yellowlegs, willet, upland sandpiper, Hudsonian godwit, dunlin, white-rumped sandpiper, Baird's sandpiper, semipalmated sandpiper, least sandpiper, stilt sandpiper, short-billed dowitcher, long-billed dowitcher, buff-breasted sandpiper, Wilson's snipe, and Wilson's phalarope. Rainwater Basin has the largest known concentration of buff-breasted sandpipers during spring migration (Jorgensen 2007). Common late-summer migrants are greater and lesser yellowlegs, solitary sandpiper, upland sandpiper, pectoral sandpiper, semipalmated sandpiper, least sandpiper, stilt sandpiper, long-billed dowitcher, and Wilson's snipe.

Rainwater Basin is identified as a landscape of hemispheric importance by the Western Hemisphere Shorebird Reserve Network. It also lies within the Geographic Framework of Bird Conservation Region #19.

Peregrine falcons frequent wetlands during peak shorebird migration periods. Prairie falcons, on the other hand, are most numerous in late winter when horned larks and meadowlarks are common. Merlin are primarily winter visitors and spring migrants (Johnsgard 1997). Bald eagles are most common during peak waterfowl migration. Burrowing owls nest on isolated prairie dog towns.

Threatened and Endangered Species

Three species listed under the Federal Endangered Species Act and the Nebraska Nongame and Endangered Species Conservation Act use the Rainwater Basin wetlands during migration: the State and Federally endangered whooping crane and least tern, and the State and Federally threatened piping plover.

Forty-two percent of confirmed whooping crane observations in Nebraska have been at Rainwater Basin wetlands (Richert 1999). Most of these sightings occur during the first 2 weeks of April or from late October through mid-November. Piping plovers are rarely seen on Rainwater Basin wetlands due to their size and the number of other shorebirds that would be using mudflat habitats in late April through mid-May (Johnsgard 1997). Least terns have been documented at some wetlands, although their occurrence in the Rainwater Basin is rare.

Other species that are proposed or are candidates for listing under the State and Federal Endangered Species Acts or are species of concern that use the Rainwater Basin include northern harrier, Swainson's hawk, ferruginous hawk, long-billed curlew, black tern, short-eared owl, and Sprague's pipit.

Mammals

Large mammals common to the region are those associated with grasslands of the Great Plains. They include white-tailed deer, coyote, raccoon, striped skunk, eastern cottontail, American badger, and Virginia opossum. Mule deer have occasionally been seen in the western portion. Muskrat and mink may occur during wetter years but their populations have dropped dramatically with changes in land use and wetlands. Isolated prairie dog towns are scattered throughout the region, with most of them smaller than 40 acres and located on public lands. Common small mammals include thirteen-lined ground squirrel, northern and plains pocket gopher, Ord's kangaroo rat, meadow jumping mouse, meadow vole, northern grasshopper mouse, and white-footed mouse. Less common mammals are red fox, black-tailed jackrabbit, woodchuck, Franklin's ground squirrel, and eastern fox squirrel.

Reptiles and Amphibians

Semipermanent wetlands provide habitat for painted and snapping turtles. Ornate box turtles may be found in grassland areas. Western garter snakes, bull snakes, and eastern yellowbelly racers are fairly common. Western hog-nosed snakes are less common and prefer dry sandy prairies. Smooth green snake and redbelly snake are rare in the region. The lesser earless lizard may occur in open sandy soil with sparse vegetation, while the six-lined racerunner can be found in both lowland and upland sites.

Amphibians that occur in the Rainwater Basin include plains spadefoot toad, Woodhouse's toad, Great Plains toad, Blanchard's cricket frog, boreal chorus frog, bullfrog, gray treefrog, plains leopard frog, and tiger salamander.

Fisheries

Due to the hydrologic nature of the wetlands within the Rainwater Basin, there currently are no viable fisheries. Two native Missouri River basin cyprinids, the shoal chub and plains minnow, are of concern but have no legal protected status in Nebraska. Catfishes, sunfishes, darters, catastomids, and other minnows are part of the fish communities in this region that are also of concern and of interest to the National Fish Habitat Action Plan partnerships.

Cultural Resources

Archaeological and Native dwelling remains representing 12,000 years of human occupation have been found in the Rainwater Basin. Although there have been few formal investigations done in the area, evidence from the earliest paleo-Indian occupation through the rural and agricultural development of the early 20th century has been located in a variety of geographical settings. Although these sites exhibit a wide range of artifacts and features, definite trends in site types and changes through time are apparent.

Current archaeological evidence indicates that the earliest humans, called paleo-Indians, migrated to the region near the close of the ice age approximately 12,000 years ago. These people had a highly mobile lifestyle that depended on the hunting of big game, including mammoths and a species of huge, now-extinct bison. The hallmark of most paleo-Indian sites are the beautiful but deadly spear points that are generally recovered from animal kill and butchering sites and small temporary camps. Three late paleo-Indian sites in Frontier County, just to the west of the Rainwater Basin, date from 10,000 to 8,000 years ago and have provided the best evidence of actual living areas. Another well-known paleo-Indian site, the Meserve site, dating to approximately 9,400 years ago, is located in Hall County within the Rainwater Basin.

There was a gradual but definite shift in the pattern of human use of the area beginning about 8,000 years ago. The changes were due to a combination of climatic fluctuations and an increasing population, coupled with tremendous social change and technological innovation. This stage is referred to as the Archaic stage and it lasted until about 1,500 years ago. Although the Archaic stage is better represented in the archaeological record than the preceding paleo-Indian stage, interpretation of the remains is difficult. Evidence of a greater diversity of tools and increased use of native plants is found on many sites, but the remains also suggest a more localized and less mobile population.

By 2,000 years ago, the populations of the area became increasingly influenced by the woodland cultures to the east. This period, referred to as the Plains Woodland period (2,000 to 1,000 years ago), brought great changes and innovation, including the advent of pottery, the bow and arrow, and semipermanent dwellings. Small villages began to be established, and evidence of early agriculture has been found along some of the waterways.

Evidence of an increasingly sedentary population from approximately 1,000 years ago until approximately 400 years ago is found at many of the sites. This adaptation is referred to as the Central Plains village tradition and amplifies many of the trends began during the Plains Woodland period. Small villages of earthen structures with associated agricultural fields became more common. The increased use of pottery in conjunction with the construction of food storage pits reflect a population that was spending increasing amounts of time in one location.

Early postcontact occupation of the area (400 to 100 years ago) included the Pawnee with the Arikara, Arapaho, Cheyenne, Lakota, Oto, and Kansas peoples. Their settlements tended to be large villages with extensive agricultural fields and were often located along the major waterways. Bison hunting, fishing, and Euro-American trade were also primary components of the economy. Beginning in the early 1700s, Euro-American explorers began to make incursions into the area and by the mid-1800s, there was a regular stream of emigrants passing through on the way west. Many of these travelers chose to stay and settle in the area referred to today as the Rainwater Basin.

Socioeconomic Environment

LANDOWNERSHIP

The project area includes all or portions of 13 counties: Adams, Clay, Fillmore, Franklin, Gosper, Hall, Hamilton, Kearney, Phelps, Polk, Saline, Seward, and York. The total population of these counties is almost 182,000 people, or roughly 10 percent of Nebraska's population (U.S. Census Bureau 2010). Numerous small communities of less than 1,000 people exist throughout the area. The five largest commercial hubs are Grand Island, Hastings, York, Holdrege, and Minden. The city of Kearney lies outside the Rainwater Basin immediately north of Kearney County.

The population trend within the Rainwater Basin follows the trends seen throughout the State. From 1980 to 2002, the number of farms in the Rainwater Basin region dropped from 4,585 to 3,280, representing a 28.5 percent decline, with the farms becoming larger (Nebraska Agricultural Statistics Service 2003). Between 2002 and 2007, the number of farms within the 13 Rainwater Basin Wetland Management District counties dropped by 6.3 percent, and the average farm size increased by 195 acres (USDA 2007).

During the years 2000 to 2010, the collective population of the counties in the Rainwater Basin increased by 1.0 percent (U.S. Census Bureau 2010). The increase, however, was not uniform. Counties without a large commercial hub (9 of the 13 counties) showed significant declines. Fillmore and Franklin Counties each experienced about an 11 and 10 percent decline, respectively. Hall County, containing the city of Grand Island, showed nearly all of the gain (figure 5).

The well-being and stability of the small communities have depended on the farming economy, primarily irrigated corn and soybeans. As land becomes more concentrated in larger farm operations, fewer families remain in small communities to support businesses, schools, and churches. The trend is for people to move to larger nearby commercial hubs.

Approximately 1.6 percent of land in Nebraska is in either State or Federal ownership (U.S. Census Bureau, 1991). Only Iowa and Kansas have less government ownership by percentage. Within the Rainwater Basin, agriculture (79.9 percent cropland and 10.5 pasture or CRP) is the dominant land use (US-FWS, Grand Island GIS Shop, unpublished). Roads or communities make up 5.4 percent of the land area. Fish and Wildlife Service lands within the region total 23,855 acres, representing about 0.6 percent of the region. Clay County, with the U.S. Department of Agriculture's 35,000-acre Roman L. Hruska Meat Animal Research Center, has a higher percentage of Federal ownership than the other Rainwater Basin counties. Located west of Clay Center, Nebraska, the research center is the largest Federally owned property in the project area. Nonfarmed wetlands represent 1 percent of the land use. See the Habitat

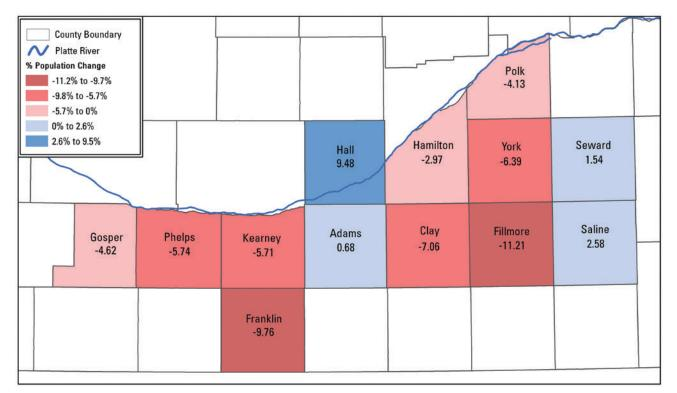


Figure 5. Change in county population size in the Rainwater Basin from the 2000 to 2010 census.

section in section 3 for additional information about agricultural development.

PROPERTY TAX

Property tax is assessed on each property owner within each county. The amount is derived from the value of each parcel of land, based on the reasonable highest and most probable use. The assessed value of agricultural land is no more than 75 percent of market value (NEDOR 2011).

The inflation in land value in recent years has caused taxes on agricultural land to go up disproportionately compared with nonagricultural property, such as homes within communities. For counties with low populations and few commercial properties, agricultural lands may represent well over half of the county's total assessed value. As costs in low-population counties continue to go up, populations go down, and because no new industries are being created, agricultural land claims a higher percentage of the county's total assessed value, placing more of the burden of financing the county on the shoulders of farmers.

The Refuge Revenue Sharing Act provides for payments to counties by the Service in lieu of taxes. Revenues for these payments are derived from the sale of products from refuges, including animals, timber, and minerals, or from leases and other privileges. If there is not enough money in the National Wildlife Refuge Fund to cover payments, Congress is authorized to appropriate money to make up the difference. If the amount that Congress appropriates is not enough, the units of local government receive a pro-rata share. Payment is calculated three different ways, with the amount due being the highest of the three methods. The three methods are 0.75 percent of the appraised property value, 25 percent of the net receipts produced on the property, or \$0.75 per acre. If the funds in the special Treasury account fall short of 100 percent payment, each county receives payment at a lower percentage. In 2009, refuge revenue-sharing payment to Rainwater Basin counties averaged only 32.3 percent (\$90,983) of full payment.

PUBLIC USE AND WILDLIFE-DEPENDENT RECREATIONAL ACTIVITIES

For much of the past century, access to private property was relatively easy to obtain. Most of Nebraska's population was somehow connected to the land, either by family or by acquaintances. Hunting was seen as recreation that provided little opportunity for revenue to the landowner, and access was freely granted as a neighborly gesture. In the past few decades, this trend has changed. Urban populations are no longer closely connected to the land, and access to private land is more commonly being denied or allowed only on a fee basis.

The result is that the public is relying more on public lands for wildlife-dependent recreation. Within Rainwater Basin, 32 wildlife management areas are managed by the NGPC, and the Service manages 59 WPAs. A total of 31,823 acres is available for public use (USFWS, Grand Island GIS Shop). Pheasant hunting is the most common recreational activity, followed by waterfowl hunting and birdwatching. It is estimated that 81,880 use-days are spent annually on waterfowl and upland bird hunting on State and Federal properties in the Rainwater Basin (Mark Vrtiska, biologist, NGPC; personal communication; May 12, 2010).

SECTION 4 — ENVIRONMENTAL CONSEQUENCES

This section assesses the environmental impacts expected to occur from the implementation of alternatives A and B, as described in section 2. Environmental impacts are analyzed by issues for each alternative and appear in the same order as discussed in section 2.

Effects on the Biological Environment

This section describes the effects on wildlife habitat and water and soil resources of carrying out alternatives A and B.

WILDLIFE HABITAT—ALTERNATIVE A (NO ACTION)

Under alternative A, land acquisition by the Service would continue until the original authorization level of 24,000 acres is reached. At that time, future wetland acquisition would depend on other conservation agencies and nongovernmental organizations. Since the existing authorization limits only the purchase of property, the Service would continue to accept gifts from other entities. For example, the Service could enter into an agreement with a donor to accept ownership of a piece of property to be managed as part of the Refuge System.

Most of the Rainwater Basin wetlands have been determined to be nonjurisdictional wetlands under the Clean Water Act as it is currently being administered. The U.S. Department of Agriculture's Swampbuster Act does not prohibit alteration of wetlands, but it withholds Federal farm program benefits from any person who plants a commodity crop in a wetland that has been converted. Changes in agricultural economics will continue to influence the existence of privately owned wetlands. Over a period of time, total wetland acres and quality are expected to decline under alternative A.

Migratory waterfowl use the numerous shallow, temporary wetlands for feeding and resting, but prefer the larger nearby wetlands for roosting. As the presence of temporary wetlands declines, the value of larger wetlands located in a wetland complex would decline due to fewer food resources.

Wetlands with ownership split between the Service and private landowners would likely remain unrestored because complete restoration would be less likely due to conflicting land uses. These wetlands could also be undermanaged, because in many cases the portion of wetlands in private ownership would remain idle and become dominated by late-successional wetland plants that provide little to no benefit to migratory waterfowl. The Service would continue to work with neighboring landowners to manage these areas for waterfowl. Participation level, however, would be expected to remain low.

Waterfowl nutritional needs derived from natural wetland foods would remain unmet. As little as 14 percent of the waterfowl diet, as estimated by the Rainwater Basin Joint Venture, would come from wetlands under this alternative. The remainder would continue to come from waste grain, which does not provide needed amino acids and minerals. Over time, as more wetlands are lost, the percentage of natural foods in waterfowl diets would be expected to decline even further.

Because any decline in roosting areas would cause bird populations to become more concentrated on the remaining wetlands, the potential for a major avian disease outbreak would remain high and would be expected to increase over time. Groundwater pumping would be expected to play a more critical role in keeping birds dispersed throughout the region.

WILDLIFE HABITAT—ALTERNATIVE B (PROPOSED ACTION)

Under alternative B, the expansion of land acquisition across the Rainwater Basin would ensure that critical wetlands are protected in perpetuity. It would allow the Service greater flexibility to consider fee-title or easement acquisition as potential land management strategies. GIS modeling would help to identify wetlands with key biological characteristics that are best suited for fee-title and easement acquisition. This approach would help to ensure that funding is directed to where it can provide the most benefit to priority species.

Purchase of roundout properties would in many ways multiply the benefits of the wetlands beyond what they currently provide in split ownership. It would be easier to use management strategies such as grazing, prescribed burning, restoration, and water management. The Service would continue to partner with neighboring landowners to enhance privately owned wetlands for the benefit of migratory birds.

Natural foods from wetlands would increase, bringing the Rainwater Basin Joint Venture closer to its goal of having 28.2 percent of waterfowl energetic needs met by natural foods rather than waste grain. Birds would be expected to leave the Rainwater Basin region in better body condition, which would in turn mean better production on their northern nesting grounds.

The potential for a major avian disease outbreak would be reduced as more wetlands would be better managed for waterfowl migrations. Pumping and other forms of water management would remain as management options.

Acquisition and protection of wetlands within the Rainwater Basin would indirectly provide improved water quality to the headwaters of several streams, such as the Big Blue and Little Blue rivers, that currently provide fish habitat.

WATER AND SOIL RESOURCES—ALTERNATIVE A (NO ACTION)

Under alternative A, water quality and quantity would decline and sedimentation would increase over time. It is expected that future wetland loss would increase agricultural and sediment runoff. Runoff flowing out of watersheds would increase, thereby increasing erosion and nutrient loading. The ability of altered wetlands to contribute to groundwater recharge would also decline.

WATER AND SOIL RESOURCES—ALTERNATIVE B (PROPOSED ACTION)

Under alternative B, wetlands that are protected in perpetuity would exist for the long term, providing many of the benefits attributed to wetlands, including entrapment of agricultural fertilizers, chemicals, and sediment. Wetland plants would help convert fertilizers and other farm chemicals into nonpolluting forms. The preserved wetlands would continue to provide groundwater recharge to a currently declining groundwater table.

Alternative B, which would increase the land base of the Service in the Rainwater Basin, would likely reduce long-term management costs; therefore, shortterm acquisition costs would likely be made up over the long term by reducing the cost of per acre management. Having management control of a full wetland would allow the Service to restore natural hydrologic function, thereby reducing management costs by allowing the wetland to flood and dry out on its own. In addition, full management of a wetland would reduce potential conflict with neighbors who could have different management plans for use of that wetland.

Effects on the Socioeconomic Environment

The socioeconomic impact of land acquisition within the Rainwater Basin counties is hard to measure with a high degree of certainty. What is known is that there would be reduction in agricultural production and tax revenue associated with Federal acquisition. What is poorly determined or immeasurable are the environmental and social benefits provided by wetlands, especially those located in close proximity to each other or near a community. Economists often refer to these benefits as nonexcludable (available to all) goods that have a value to the public that exceeds their value to the landowner. For Rainwater Basin wetlands, this value extends beyond the local residents to a much larger area. For example, the birds that use the Rainwater Basin during spring migration are of international value for birdwatching and hunting.

Some local residents perceive themselves as having to unfairly shoulder the burden of maintaining these wetlands for the benefit of others. Their concerns are expressed in the belief that Service acquisition of wetlands contributes to declining county populations, leading to increased land prices and taxes.

POPULATION DECLINE

A review of population changes within counties located in the Rainwater Basin between 2000 and 2010 shows that the greatest decline has been in counties with low (<10,000) populations (U.S. Census Bureau 2010).

Fillmore County, which does not have a large commercial hub, showed the greatest reduction in population (11 percent), declining by 744 people from 2000 to 2010. In contrast, those counties with a larger commercial hub showed an increase in population. Hall County, which includes the community of Grand Island, showed over a 9 percent increase during the same period, increasing by 5,073 people. This trend in population shift among counties was common throughout the State, where counties with small populations and small commercial hubs showed a decrease while counties with larger populations and larger commercial hubs showed an increase.

Even though some residents are concerned that Federal acquisition may lead to a decrease in population, there does not appear to be a correlation between the two. Clay County, for example, showed a population decline of over 7 percent between 2000 and 2010. During that period of time, only 32.5 acres were acquired by the Service. A comparison of Clay County with a nearby county of similar population without Federal lands would help determine if Service ownership may be a contributing factor to population declines. Antelope County, which is comparable to Clay County, does not have a large commercial hub or Federal lands, and it showed a decline of 11 percent. Other Nebraska counties that met the same criteria as Antelope County showed similar trends.

RISING LAND PRICES

Regarding the concern that Service acquisition drives up land prices, a 2010 UNL (University of Nebraska, Lincoln) survey reported that agricultural land values in the Rainwater Basin region increased an average of 2.6 percent annually between 2005 and 2010 (Johnson et al. 2010). During those same 5 years, only 513 acres were acquired in fee title by the Service. In 2009, 74 percent of agricultural lands sold in the Rainwater Basin region were purchased by active farmers, 21 percent were purchased by nonfarming Nebraska residents, and 5 percent were purchased by nonfarming out-of-state buyers.

UNL's survey asked 150 land-market observers to rank the importance of 16 factors in determining land prices. The top three factors listed were purchasing for farm expansion, the limited amount of land offered for sale, and the financial health of the current owners. Property tax levels were ranked 15th out of 16.

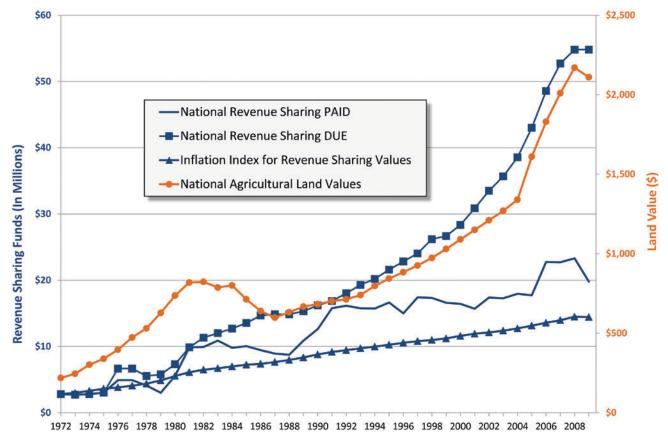
In 2009, 68 percent of land purchases in the Rainwater Basin area were cash purchases and 27 percent involved a mortgage; 5 percent of ownership changes involved other types of transactions (e.g., gift, inheritance, etc.). During the last decade, the average rate of return on assets of agricultural land in the Rainwater Basin region dropped from 5.5 to 4.9 percent.

Nationally, farmland values rose throughout much of the post-World War II period, and from 1969 to 1978, farmland prices increased 73 percent as agricultural producers responded to high returns and various Federal policies that increased incentives for investing in agriculture. In 1980, farmland prices began to decline in response to Federal monetary policy that raised interest rates to help resolve high inflation. In addition to rapidly rising interest rates, higher energy prices contributed to a significant financial crisis in the farm sector during the 1980s, leading to farm bankruptcies and bank failures. Since the farm crisis of the mid-1980s, farmland real estate values (including land and buildings) have been rising in both nominal and real (i.e., inflation-adjusted) terms. Between 1994 and 2004, real values increased between 2 and 4 percent annually (figure 6) and in 2005 and 2006 experienced sharp annual increases of 16 percent and 11 percent, respectively, before slowing to 7 percent and 6 percent annual growth in 2007 and 2008 (USDA 2011).

INCREASING PROPERTY TAXES

Tax increases are a very contentious issue across the State, including in the Rainwater Basin. While land brought into Federal ownership is no longer on the tax roll, it does not result in an increase in personal property taxes paid to the counties.

For counties with low populations and no commercial hub, agricultural lands represent well over half of the county's total assessed value (Johnson et al. 2006). When county costs continue to go up, populations go down, and no new industries are being created, agricultural land claims a higher percentage of the county's total assessed value, shifting the burden



Year

Figure 6. Funds distributed from the National Revenue Sharing program in comparison to national land values, 1972–2009.

of financing the county to the shoulders of farmers. A contrast that demonstrates this concept is that 57 percent of the total assessed value in Clay County is agricultural land, but it is only 22 percent in adjoining Adams County.

The Refuge Revenue Sharing Program has increased payments made to local governments over the long-term; these rates have actually increased at a faster rate than inflation (figure 6). However, payments due to the local governments have risen substantially more, primarily due to increasing land prices, as described in the prior section. This is particularly evident in the period from 2004 to 2008, when land prices rose approximately 10 percent annually, but receipts from the National Wildlife Refuge Fund rose at a substantially lower rate (figure 6). However, the difference between what is paid by the revenue sharing program and what is due does result in lower revenue for local governments. Nonetheless, substantive social benefits are provided by public lands to local communities and economies (see below).

SOCIAL BENEFITS

Although Service lands do not provide the same property tax revenue to the counties that the land would generate in private ownership, there are goods and services produced by these lands that benefit the general public. Some benefit the local community directly in terms of flood control, groundwater recharge, increased water quality, and sediment or fertilizer entrapment. Recreation, aesthetics, and health and production of wildlife may serve the local community as well as a much larger society. Other benefits include reduced need for water and sewer services and increased law enforcement in the local area, thereby reducing costs to local communities.

It is difficult to assign dollar values to these public benefits. The social and environmental benefits provided by the wetlands have very little economic value to an individual buyer; in comparison, the assessed value reflects the land's value for agricultural production. In addition, each wetland provides a specific level of benefits, depending on its unique characteristics, location in the watershed, and proximity to larger communities. For example, WPAs located in the more populated eastern portion of the Rainwater Basin receive much more use, and therefore provide a greater recreational benefit to the local area, than those in the western portion.

Studies exist, however, that suggest some of the value wetlands provide to the public. In 1978, the Little Blue Natural Resources District hired an engineering firm to provide a cost-benefit analysis of a watershed plan in Clay County. The analysis reported that a 650-acre impoundment would have an estimated annual benefit value of \$97.37 per acre. This value was based on only three benefits: \$52.75 per acre for groundwater

recharge, \$41.14 per acre for flood control, and \$3.46 per acre for recreation. The \$97.37 in 1978 is equivalent to approximately \$320 in today's economy. The estimate did not include the value of other services provided, such as capturing and transforming agricultural runoff or sustaining migratory bird populations.

A limited amount of agricultural benefit is provided by WPAs. In 2009, approximately 12,600 animal-unit months of grazing were provided. An additional 1,150 acres were hayed.

Publicly owned wetlands within the Rainwater Basin bring many hunters and birdwatchers to the region. The 2006 National Survey of Fishing, Hunting, and Wildlife-Associated Recreation reports that the average hunter in Nebraska spends about \$25 per day on trip expenses (food, lodging, and fuel). For birdwatchers, that number is \$31.50 per day. The Service estimates that there are approximately 80,000 visitor-days within basin WPAs each year. Using the \$25 per visitor-day figure, that number of visitor-days brings \$2 million of commerce to the region. NGPC estimates that upland game and waterfowl hunting provides \$2,374,520 of economic activity to the Rainwater Basin (Mark Vrtiska, biologist, NGPC; personal communication; 2011).

These figures demonstrate that the value of benefits provided by WPAs is significant.

LANDOWNERSHIP AND LAND USE— ALTERNATIVE A (NO ACTION)

Under alternative A, many of the wetlands targeted for acquisition under this proposal would remain in private ownership and on the county tax rolls. An unknown number of them would be converted to cropland during drier conditions, but there could be significant variations in production between wet and dry years.

LANDOWNERSHIP AND LAND USE— ALTERNATIVE B (PROPOSED ACTION)

Under alternative B, 14,177 additional acres of land (0.36 percent of the Rainwater Basin region) would be permanently protected. The adjoining upland and drained portions of wetlands would be converted from cropland back to grassland and wetlands. Agricultural income from the 5,000 acres of easements would be derived from livestock grazing and haying.

The 9,177 acres purchased in fee title would be taken off the county tax rolls with the counties receiving refuge revenue sharing funds to help compensate for the loss of tax money.

Lands with a conservation easement would remain on the tax rolls, and the taxes would be paid by the landowner. Land use on these properties would be limited to the terms of the easement, which would allow haying, grazing, and control of public access.

PUBLIC USE—ALTERNATIVE A (NO ACTION)

Under alternative A, public use would remain relatively unchanged. Public access to wetlands targeted for acquisition under this proposal would be limited, with the property owner deciding the level of access. Public pressure on those wetlands currently in public ownership would increase, potentially affecting wildlife use of wetland areas.

PUBLIC USE—ALTERNATIVE B (PROPOSED ACTION)

Under alternative B, additional fee-title properties would be open to public recreation, including hunting, birdwatching, and environmental education. An increase in direct and indirect revenue from recreation would increase. Public pressure on and wildlife disturbance to individual wetlands would lessen as more areas would be available for use.

Properties with conservation easements would remain in private ownership. Access to the property would be at the discretion of the landowner since the easement would not include public use.

VALUE OF THE RAINWATER BASIN ECOSYSTEM— ALTERNATIVE A (NO ACTION)

Under alternative A, the level of wetland protection would remain relatively unchanged. Wetlands with split ownership between the Service and private landowners would continue to have limited benefits, especially for waterfowl. Over time the number of wetlands regionwide would be expected to continue to decline both in numbers and functionality.

VALUE OF THE RAINWATER BASIN ECOSYSTEM— ALTERNATIVE B (PROPOSED ACTION)

Alternative B would not completely restore the Rainwater Basin ecosystem, but it would help to reduce the threat of further wetland losses in the area. Nearly 90 percent of the region's wetlands would remain lost. Wetlands that are permanently protected would help ensure that the region continues to play a critical role in the migration of millions of ducks, geese, shorebirds, and other birds. The wetland values of the acquired areas would continue to provide better water quality, quality of life, and wildlife habitat for many generations.

Unavoidable Adverse Impacts

Any adverse effects that may be unavoidable while carrying out alternatives A and B are described below.

ALTERNATIVE A (NO ACTION)

Under alternative A, the adverse impact of habitat degradation and fragmentation would be expected to be more widespread and prevalent.

ALTERNATIVE B (PROPOSED ACTION)

Under alternative B, the expansion of land acquisition would cause a direct decline in taxes paid to counties.

Irreversible and Irretrievable Commitments of Resources

Any commitments of resources that may be irreversible or irretrievable as a result of carrying out alternatives A and B are described as follows.

ALTERNATIVE A (NO ACTION)

Under alternative A, there would be no additional commitment of resources by the Service. Wetlands converted to cropland, especially irrigated cropland, would be irretrievable because their natural function would be lost, contributing to the overall loss of migration habitat.

ALTERNATIVE B (PROPOSED ACTION)

Under alternative B, there would be an irretrievable and irreversible annual commitment of funds to protect and manage these lands. The potential for properties to be used for crop production by private landowners would be removed in perpetuity, unless the Service divested interest in such lands in the future.

Short-Term Use versus Long-Term Productivity

This section describes the effects of short-term use versus long-term productivity of alternatives A and B.

ALTERNATIVE A (NO ACTION)

Under alternative A, landowners would be able to convert wetlands to cropland, which would boost agricultural production but would also have a long-term negative effect on migratory bird habitat.

ALTERNATIVE B (PROPOSED ACTION)

Under alternative B, land acquisition would preserve wetlands and adjoining grasslands in perpetuity. The loss of direct tax revenue to the affected counties would have a long-term impact.

Cumulative Impacts

Cumulative impacts are defined by NEPA as the impacts on the environment that result from the incremental impact of the action when added to the other past, present, and reasonably foreseeable future actions regardless of what agency (Federal or non-Federal) or person undertakes such other actions (40 CFR § 1508.7)

PAST ACTIONS

Past land acquisition by the Service and the NGPC has included 31,823 acres of wetland and grassland. The Wetlands Reserve Program administered by NRCS has added 7,077 acres in conservation easements. The total of these acres represents approximately 1.0 percent of the Rainwater Basin. These lands are managed primarily for the social benefits that wetlands provide, especially habitat for wetland and grassland birds.

PRESENT ACTIONS

The Service's proposed action to expand land acquisition authority to 38.177 acres would add an additional 14,177 acres to the Refuge System, 5,000 of which would be conservation easements. Land acquisition by NGPC is limited and is driven by available funds and willing sellers. The Wetland Reserve Program continues to be an active program. The Wetlands Reserve Program areas, however, are not open for public use. Ducks Unlimited is actively seeking willing sellers and is obtaining both fee-title and easement properties. Its acquisitions are directed toward purchasing property, restoring the wetland and upland, protecting the property with a conservation easement, and then selling the property. Present actions by conservation groups support the goals of the Service and the Rainwater Basin Joint Venture.

REASONABLY FORESEEABLE FUTURE ACTIONS

Reasonably foreseeable actions are actions and activities that are independent of the proposed expansion addressed in this document. They are anticipated to occur regardless of which alternative is selected. Increased production of ethanol and demand for corn and soybeans are expected to encourage increased acreage of, and production from, farmland. A significant portion of that increased acreage can be expected to come from the conversion of wetland to farmland. Future wetland conservation will be done primarily by the U.S. Department of Agriculture and nongovernmental conservation organizations.

Wind energy development is currently being considered for the region. The potential for this development is speculative at this time.

Development—Alternative A (No Action)

Much of the development within the Rainwater Basin has been and would continue to be related to agriculture. Since 90 percent of the historical wetlands have already been converted or lost, the number of wetlands that would be affected by additional development would be small, but would significantly affect the wetlands that remain. For example, over 2,300 acres of grassland were converted to cropland in just four counties within the basin in 2009. The long-term, cumulative effect would likely be the continuation, and possible acceleration, of the decline in waterfowl, shorebird, and other migratory bird populations.

Development—Alternative B (**Proposed Action**)

The proposed action would restore and protect an additional 14,177 acres of wetland and grassland areas for the benefit of the public and wildlife.

Conservation Efforts— Alternative A (No Action)

Under alternative A, current Service programs such as Partners for Fish and Wildlife would continue. The Service would continue to work cooperatively with landowners to voluntarily improve habitat on private land through various conservation means, such as prescribed fire or native plantings. Landowners wishing to sell off unproductive wetland acres would have fewer options for selling.

Conservation Efforts— Alternative B (Proposed Action)

Alternative B would allow for the protection of an additional 14,177 acres of wetland and grassland habitats. These acres would be added to the 23,855 acres currently owned and managed by the Service. The action would have a long-term positive impact on wildlife habitat, significantly add to the management capability for existing wetlands, and help the Service meet the goals in the North American Waterfowl Plan.

SECTION 5 — COORDINATION AND ENVIRONMENTAL REVIEW

Agency Coordination

The Service has discussed the proposal to expand land acquisition in the Rainwater Basin with landowners; conservation organizations; other Federal agencies; tribal, State, and county governments; and other interested groups and individuals.

The Service held two public meetings, in Holdrege and Clay Center, Nebraska, in January 2011 to provide information and discuss the proposal with landowners and other interested citizens. Information on the proposal has been made available to county commissioners in each of the 13 counties included in the project area.

The Service released the draft EA and LPP on May 31, 2011, for a 30-day public review period. This period was extended 2 weeks until July 15, 2011, allowing a 45-day public review period. In total, the Service received 7 letters from agencies, organizations, and other entities; 58 general public comments; and 3 phone calls. After all comments were received, each was reviewed and incorporated into the administrative record (appendix D). A separate request for further discussion with the Clay County Board of Supervisors was met on August 16, 2011.

At the Federal level, information was provided to the Congressional delegation, as well as to representatives from the U.S. Department of Agriculture (NRCS). At the State level, information was provided to Governor Heineman's staff and Nebraska's State senators. Information was also provided to tribes within the State.

Nongovernmental conservation groups are vital to the success of the proposed project. Service staff has coordinated with partner organizations such as The Nature Conservancy, natural resource districts, and Ducks Unlimited.

Contaminants and Hazardous Materials

Surveys for contaminants would be conducted before any land interests are acquired. Field work for the preacquisition surveys would be conducted on a tractby-tract basis. Any suspected problems or contaminants requiring additional surveys would be referred to a contaminant specialist located in the Service's Ecological Services office in Grand Island, Nebraska.

National Environmental Policy Act

As a Federal agency, the Service must comply with the provisions of NEPA. An EA is required under the act to evaluate reasonable alternatives that will meet stated objectives and to assess the possible impacts to the human environment. The EA serves as the basis for determining whether implementation of the proposed action would constitute a major Federal action that would significantly affect the quality of the human environment and the need for an environmental impact statement.

The analysis for, and development of, this EA facilitated the involvement of government agencies and the public in the decision-making process.

Strategic Habitat Conservation and Landscape Conservation Cooperatives

SHC (strategic habitat conservation) is a means of applying adaptive management across large landscapes. LCCs (landscape conservation cooperatives) facilitate strategic habitat conservation (USFWS 2008).

STRATEGIC HABITAT CONSERVATION

The Rainwater Basin expansion proposal would apply the SHC framework outlined in the National Ecological Assessment Team report (National Ecological Assessment Team 2006). SHC involves an ongoing cycle of biological planning, conservation design, conservation delivery, outcome-based monitoring, and assumptionbased research (figure 7). It is the process by which the Service continues to develop and apply science in a way that is focused on improving the ability to apply conservation delivery actions and create landscapes that are capable of supporting populations of priority species at desired levels. Additionally, SHC provides the framework by which the Service develops and applies science to inform and continually improve conservation delivery by addressing landscape-level population-limiting factors in an adaptive manner.

The Service's Region 6 Refuges Program has established a GIS office in Grand Island that works closely with the Rainwater Basin Joint Venture and the Rainwater Basin Wetland Management District



Figure 7. The elements of strategic habitat conservation.

to provide support for the biological planning, conservation design, conservation delivery, and monitoring/ research elements of SHC necessary to implement the proposed action. This EA addresses the four key SHC elements: planning, design, delivery, and monitoring and research.

BIOLOGICAL PLANNING

Priority resources were described in earlier sections of this document. Biological planning requires the identification of priority species, development of population objectives, and identification of landscape-level limiting factors that keep the populations of priority species below desired levels. Initial biological planning was done using dabbling ducks and a subset of goose populations as focal species. This approach was based on the assumption that protection and management of wetlands in a manner that meets the biological needs of the focal species will also adequately meet the needs of other wetland species.

Conceptual and quantitative models have been developed to identify specific wetlands and wetland complexes. Priority species would continually be defined and updated throughout the implementation of the proposed action, and additional landscape models would be developed for priority species. Biological planning will continue into the future, engaging partners in the population objectives and developing biological models that will be directly linked to conservation delivery actions.

CONSERVATION DESIGN

Land acquisition is most effectively completed using biologically driven, spatially explicit models. During

the past decade, the Service, in cooperation with the Rainwater Basin Joint Venture, has used GIS to extensively map the Rainwater Basin region. This modeling has enabled the Service to identify and rank each hydric soils area, including both drained and existing wetlands. Key spatial and biological characteristics of each area were scored to determine which wetlands are cost effective to acquire and restore. The analysis considered the impacts of geographic features, such as the proximity of other wetlands, roads, and power lines to individual wetlands. Color-coded maps reflect an individual wetland's priority for fee-title acquisition, easement, and other types of conservation programs.

The information obtained from the models was also used in conjunction with the management history of existing WPAs to identify where roundout acquisition is most needed.

CONSERVATION DELIVERY

The Rainwater Basin Wetland Management District has worked with neighboring landowners, conservation organizations, and government agencies for almost 5 decades to preserve and enhance wetlands throughout the region. Beginning in the early 1990s, Partners for Fish and Wildlife biologists have worked with the same partners to bring conservation programs to wetland owners regardless of their proximity to existing Service properties. Application of the SHC framework will build on existing partnerships and support the development of new partnerships for delivering conservation throughout the region.

It is recognized that the past practice of opportunistic acquisition will not result in the best use of conservation dollars. The function of some wetlands can best be used or enhanced by short-term conservation programs. Computer modeling of waterfowl energetic needs as well as wetland priority mapping allow for greater flexibility, increased responsiveness, and improved efficiency in meeting Service and partner conservation delivery needs.

Conservation design will continue to involve the development of spatially explicit decision support tools for targeting conservation delivery actions. Research and monitoring will help update the modeling parameters used to develop conservation priorities.

MONITORING AND RESEARCH

The success of the proposed action would depend on its ability to adapt to new and better information gathered through monitoring and research. Currently, monitoring and research are being done on a variety of subjects to provide for better decision making in the future. At the end of each growing season, wetlands are examined to assess the response of plant communities and seed production to different management actions. This information is being used to develop a strategic decision-making matrix to guide future management. Bird use associated with wetland juxtaposition is being analyzed to confirm if our current understanding of wetland complexes aligns with what occurs in the field. A study of the relationship between groundwater recharge and wetland characteristics was recently completed. Research related to grazing intensity and its impact on the control of reed canarygrass is beginning its final year. Information from these studies and future work on landscape ecology will be incorporated into the SHC process to further refine biological planning.

LANDSCAPE CONSERVATION COOPERATIVES

The Service will use LCCs as a means of implementing strategic habitat conservation. LCCs will be formal scientific and management partnerships between the Service, the U.S. Geological Survey, other Federal agencies, States, tribes, nongovernmental organizations, universities, and others to increase the capacity for applied conservation science in support of fish and wildlife management in specific landscapes (Secretarial Order Number 3289). The tools developed by the LCCs will allow Service offices, and our many partners, to implement on-the-ground actions in the most effective locations to meet conservation goals.

The Rainwater Basin Expansion Project is part of the Great Plains LCC, which was recently developed. The project meets the criteria of the LCC initiative: cooperation among private landowners and other agencies (Federal, State, local, and nongovernmental organizations). In addition to fostering partnerships, the LCCs provide science support to managers.

The Secretary of the Interior recently outlined the importance of LCCs as a response to climate change (USFWS 2009). LCCs reach across broad landscapes, involve many partners, and function at a scale necessary to address wildlife adaptation in response to climate change. The Rainwater Basin Expansion Project would contribute to the wetland protection projects of Ducks Unlimited, NGPC, natural resource districts, and the U.S. Department of Agriculture.

These cooperatives will continue to grow as a means of delivering strategic habitat conservation. The Service and the U.S. Geological Survey have signed a memorandum of understanding to strengthen the science-management relationship in landscape-level conservation. This further commitment to strategic habitat conservation improves the basis for the type of landscape conservation being proposed.

Distribution and Availability

Copies of this EA were sent to Federal and State legislative delegations, tribes, agencies, landowners, private groups, and other interested individuals.

Additional copies of the document are available from the following offices and Web sites:

U.S. Fish and Wildlife Service Rainwater Basin Wetland Management District P.O. Box 8 Funk, Nebraska 68940 308 / 263 3000 http://rainwater.fws.gov

U.S. Fish and Wildlife Service Region 6, Division of Refuge Planning Branch of Land Protection Planning P.O. Box 25486–DFC Denver, Colorado 80225 303 / 236 4345 303 / 236 4792 fax http://mountain-prairie.fws.gov/planning/lpp.htm

Appendix D

Comments and Responses

Summary

The Service released the draft Environmental Assessment (EA) and Land Protection Plan (LPP) on May 31, 2011, for a 30-day public review period. This period was extended 2 weeks until July 15, 2011, allowing a 45-day public review period. In total, the Service received 7 letters from agencies, organizations, and other entities; 58 general public comments; and 3 phone calls. After all comments were received, each was reviewed and incorporated into the administrative record. A large majority of comments received were supportive (>88 percent) and highlighted the importance of the Rainwater Basin to migrating birds and secondary uses such as hunting and bird watching. One letter requested further information and discussion with the local county government. That request was honored by the Service on August 16, 2011.

Comments were reviewed for substantive information that should be incorporated into the analysis. Comments were considered substantive if they met one of the following criteria:

- 1. Questions, with reasonable basis, the accuracy of information in the EA;
- 2. Questions, with reasonable basis or facts, the adequacy of, methodology of, or assumptions used for the environmental analysis;
- 3. Presents reasonable alternatives other than those presented in the EA;
- 4. Or prompts the Service to consider changes or revisions in one or more of the alternatives.

The following numbered comments were considered substantive comments from the general public; letters from agencies or organizations containing comments follow the letters from the general public. All comments received on the Service's NEPA documents become part of the official public record. Requests for information contained in comments are handled in accordance with the Freedom of Information Act, NEPA (40 CFR § 1506.6(f)), and other Department of the Interior and Service policies and procedures. In compliance with Service policy about disclosure of personal information, the Service will not publish in this document the name, address, or other personal information about an individual who commented unless that information was spoken in a public meeting; this non-disclosure policy does not apply to agencies or organizations.

Public Comments and Service Responses

Comment 1.1. "From what I understand the goal of the increased land base is to focus on "rounding out" existing WPAs so the WMD can have full management control of the wetland. Obtaining full management control over entire wetland footprints through ownership or easements will allow the WMD to better manage the properties for waterfowl, shorebirds, and whooping cranes. This plan increases the land base of the WMD but will likely reduce long term management costs therefore short term acquisition costs will likely be made up over the long term by reducing the cost of per acre management. Having management control of a full wetland will allow the WMD to restore natural hydrologic function, therefore letting the wetland help manage itself by naturally flooding and drying out on its own. Also, without having to work around neighbors, remnant hydrologic modifications, and other management impediments the entire wetland can likely be managed with the same staff time and management cost as a partially controlled & unrestored wetland."

Response 1.1. The Service agrees with this comment and has modified the EA (Section 4 – Water and Soil Resources) to reflect this point.

Comment 1.2. "The WMD owning the entire wetland footprint will likely help improve public relations with local residents and the general public. Owning the entire wetland may help reduce potential conflict with neighbors that may have different management/use priorities of the wetland. The general public will see a more aesthetically pleasing and better managed property. Hunters will have more and better public access."

Response 1.2. The Service agrees with your analysis and has modified the EA (Section 4 - Social Benefits) to reflect this point.

Comment 1.3. "The economic impact the acquisitions may have on the local tax base should be minimal. Wetlands

likely targeted for expansion are not productive agricultural land likely do not currently contribute much in the way of local tax revenue due to the land being classified as marginal, pasture, or waste land. Using easements on the more productive land and acquisition of the least productive could help keep as much land on the tax roles. Increasing local government aid payments on FWS owned land would go a long way to help improve relations with local government entities and offset the minimal economic loss."

Response 1.3. The Service has developed prioritization models in partnership with the Rainwater Basin Joint Venture and uses those models in connection with the Strategic Habitat Conservation model outlined in section 5 of the EA.

Comment 2. "My only specific comment is about "Irreversible and Irretrievable Commitments of Resources". I'm not sure either alternative result in absolutely irreversible consequences. Under Alternative A, No action, though unlikely, wetlands converted to cropland may still be restorable by a future owner if the hydrology alteration would be a rather simple ditch, pipe, and/or pit that could be closed. Wetlands obliterated by earth fill are much more irreversibly gone. Under Alternative B, Proposed Action, you assume management of these lands as habitat is perpetual. Availability for use as cropland would be changed, but not capability. The designation of land as habitat is a paper exercise of ownership and easements that could change in the distant future, if priorities in our society change. The land is not physically changed, therefore capable of possible conversion to cropland any time in the future if made available. Rather than irreversible habitat designation, I see this as passing choices to future generations in hopes that keeping some of these special habitat areas will remain a priority for them."

Response 2. The Service agrees that hydrology of a disturbed wetland can be restored in certain circumstances, which were identified. Language in the EA (section 4 – Irreversible and Irretrievable Commitments of Resources) has been modified to reflect this point. In regards to easement terms, it is the Service's policy that easement terms and conditions cannot be modified without coordination and just compensation to the private landowner.

Comment 3.1. "The gifted acres (4,505) are not listed in the accounting of the land owned or its type. How are these acres used and why aren't they part of the accounting?"

Response 3.1. The Service has added clarification to section 1 of the EA regarding gifted acres. The management of these properties was transferred from other Federal agencies, primarily the Farmers Home Administration. Although the Service owns and manages these properties, there were not acquired under the authorities of the National Wildlife Refuge System and therefore are not considered part of the total acreage.

Comment 3.2. "I agree that wetland habitat is important, TOO important to delay management of wetlands as in this example 90% of the wetland is owned by US-FWS. Management of land already owned should be first priority. Find a way to do it. Turn over a new leaf and figure out how it CAN be done. Acquiring more property is not the answer, when you cannot find a way to manage what you already have."

Response 3.2. Waterfowl production areas are currently managed according to the Rainwater Basin Wetland Management District Comprehensive Conservation Plan (CCP) that was approved in 2007. This plan, which incorporated public input and ideas, guides the direction and management of all properties within the District. The CCP identified land acquisition as one of the implementation strategies to properly manage wetlands in the Rainwater Basin.

Comment 3.3. "I am concerned about the ability and commitment of owners (local and absentee) to provide future management. Arranging for haying or grazing, fencing, control of weedy species and other invasive species and overall management. What happens when the money is all gone? Will taxes continue to be paid? Will management be done? Will it become a burden to the county? I see too many examples of owners who do not control noxious weeds. Who is going to monitor these properties for compliance with their contract? Who is going to pay the costs of this monitoring? Those who own the easements would like to turn those responsibilities over to the local government, but make no mention of paying the costs."

Response 3.3. The Service assumes this comment is directed toward purchase and future management of conservation easements. Conservation easements purchased by the Service typically prohibit the alteration of wildlife habitat and/or wetland hydrology. Property taxes remain a responsibility of the private landowner, and landowners defaulting on property taxes would be handled by the appropriate agency. The Service monitors each easement for compliance with easement terms on an annual basis. If a situation such as a noxious weed invasion is documented, the Service will attempt to work with that landowner through the Partners for Fish and Wildlife Program to enhance the easement property. However, the Service can only legally enforce the terms set forth in the easement contract.

Comment 3.4. "Meeting wildlife nutritional needs. What practices need to be implemented? Improved management is a pretty broad term, and I use it myself

without defining my intentions. The only identifiable action suggested, is the acquisition of more wetlands. If we don't understand the practices needed on current wetlands, how do we know what to do in the future? Are there practices that I could apply to my wetland? How does current management score in a critical review of implementation and success of practices being applied? Is USFWS meeting management goals on all properties now under its control?"

Response 3.4. The CCP mentioned in Response 3.2 outlines the detailed management direction, implementation strategies, and course to monitor the effectiveness of those strategies. The CCP outlines various actions outside of wetland acquisition to improve wetland condition and health. In regards to the commenters question about what can be done on the commenter's wetland, the CCP and the Partners for Fish and Wildlife Program offer several management scenarios that can be developed for a particular wetland. The Service has recently expanded its Inventory and Monitoring Program to look at refuge management practices across the nation and effectiveness of various techniques.

Comment 3.5. "This draft downplays the opportunities that exist through shorter contracts. In short USFWS wants ownership or permanent easements. It misses the opportunity to get a landowner started on the right path to wetland improvement. It may or may not be successful for long term protection. But not starting to protect the wetland is worse. If the landowner had enough interest in habitat to enter the initial contract, there is a chance he will be willing to continue. It will depend on his experience with the contract. That landowner will be responsible for ongoing management and taxes, in return he will receive annual payment."

Response 3.5. The LPP developed for this project is designed to be one of several options for willing private landowners. The Service's Partners for Fish and Wildlife Program is a private lands program that works with landowners to evaluate the many different conservation projects that are available, some of which have term contracts. Conservation easements or fee-title acquisition are just one of the tools that are available to willing landowners in the Rainwater Basin.

Comment 3.6. "Does Antelope County have a government owned facility comparable to the U.S. Meat Animal Research Station?"

Response 3.6. No, the purpose of comparing Antelope County to Clay County was to illustrate that many rural areas in Nebraska are unfortunately showing population declines, even without the presence of Federal land ownership such as Antelope County.

Comment 3.7. A comment was received showing an analysis of taxes paid by private landowners in Clay County versus the Refuge Revenue Sharing Act. To paraphrase, their analysis showed that \$99,882 in taxes was made up by Clay County taxpayers in 2009, versus that land being in private ownership. The commenter further states that \$1,200,000 is lost in agricultural production and that the Refuge Revenue Sharing funds are inadequate to meet obligations as landowners.

Response 3.7. The Service understands that the Revenue Sharing Act does not typically provide funds similar to those that private landowners would pay. Refuge revenue sharing funds are obtained from the net income the Service receives from products or privileges like timber sales, grazing fees, and right-ofway permit fees, which are deposited in the National Wildlife Refuge Fund for revenue sharing payments. If there is not enough money in the National Wildlife Refuge Fund to cover payments, Congress is authorized to appropriate money to make up the difference. If the amount Congress appropriates is not enough, the units of local government receive a pro-rata share. The Service is also mandated to provide habitat for and protect migratory bird species for the greater human environment. Although agricultural lands may produce more economic revenue than wildlife habitat, section 4 of the EA (Social Benefits) outlines the social benefits of wildlife habitat, many of which are difficult or impossible to assign dollar amounts to. These include groundwater recharge, flood control, increased water quality, sediment and nutrient entrapment, recreation, aesthetics, and health and production of wildlife, all of which are important and necessary for the American public.

Comment 4.1. "There is no scientific proof which documents a 'need.' "

Response 4.1. The Service respectfully disagrees with this comment and encourages the commenter to thoroughly review section 1 (Purpose and Need for the Proposed Action) of the EA. This section outlines extensive waterfowl energetic models that show energy sources are highly dependent upon agricultural fields. The proposed action attempts to reduce the heavy use of agricultural fields by waterfowl by shifting them to public wetlands. Furthermore, the EA identifies a large loss in wetland numbers and function that are extremely important for migrating birds.





2550 Morth Diers Avenue, Suite L Grand Island, NE 68803 Coll: (208) 333-6075 Fax (308) 332-3688 www.ducks.org

June 26, 2011

Mr. Ronnie Sanchez U.S. Fish and Widdife Service Rainwater Basin Wetland Management District P.O. Box 8 Funk, NE 68940

Dear Mr. Sanchez

Ducks Unlimited fully supports expansion of the Rainwater Basin Wetland Management District. Nebraska's Rainwater Basin provides some of the most important migratory bird habitat in the Central Flyway. Millions of ducks, geese, shorebirds, wading birds and other migratory birds depend on this habitat, particularly during spring migration. Unfortunately, the vast majority of wetlands in this landscape have been drained or severely altered. It is imperative that the Wetland Management District's ability to acquire and protect wetlands be expanded to ensure that adequate wetland habitat exists to meet the needs of migratory birds not only today, but also in the future. Data available today clearly indicates that the remaining wetlands in this landscape do not, and simply can not, provide the energy demands needed by the millions of pirds that stop here each spring. It is clear that additional wetlands needed by the millions of pirds that stop here each spring. It is clear that additional wetlands needed by the millions of pirds that stop here each spring. It is clear that additional wetlands needed by the millions of pirds that stop here each spring. It is clear that additional wetlands needed by the millions of pirds that stop here each spring. It is clear that additional wetlands needed with sufficient habitat to maintain healthy populations. Ducks Unlimited is supportive of this effort and will remain committed to assisting the U.S. Fish and Wildlife Service in achieving this important goal.

Sincerely,

anora Stere (

Steve Donovan Manager of Conservation Programs, Ducks Unlimited, Inc.

LEADER IN WETLANDS CONSERVATION

Service Response to Letter #1

Thank you for your comments.

loma
a
9
$\mathbf{\mathbf{x}}$
ō
d,
<u> </u>
Ð
9
-
ធ
2
- 5
0
_
2
-
E
÷.
Ð



R.R. I, Box 721 Perkins, Oklahoma 74059 (405) 547-2402 Fax: (405) 547-1032

lowa Tribe of Oklahoma

July 12, 2011

United States Department of the Interior Attn: Nick Kaczor PO Box 25486, DFC Denver, CO 80225

Mr. Kaczor,

The Jowa Tribe of Oklahoma has completed the review of the draft environmental assessment (EA) of the Rainwater Wetland Management District in Nebraska.

After review, we found nothing wrong with the proposed EA for that expansion. As a federally recognized tribe, we have worked diligently to ensure the protection of our natural resources, with respect to migration patterns for birds. Our Tribe has worked with USFNS for several years in the rebabilitation and release of injured eagles. The tribe has also ensured the safety and quality of our wetlands and water resources to allow for the movement of this through the migration corridons in Central Oklahoma. One of our goals is to improve the environment to make it more suitable for wildlife, both flora and fauna, not only for our generation; but for generations to come.

We respect the work that you are trying to accomplish and feel that the expansion would be beneficial to wildlife and the environment as a whole.

Thank you for the work that you are doing for the proliferation of our natural resources.

Sincerely,

Dure Hure anice Rowe-Kurak

Janice Rowe-Kurak Chairman Iowa Tribe of Oklahoma

Service Response to Letter #2

Thank you for your comments.

_
Nature Conservancy (page 1 of 2)
f
bage 1
a
ä
\sim
5
Conservar
e e
Ĕ
0
0
Ģ
at
Nature
ĥ
F.
с М
stter #3-
-
te

Service Response to Letter #3					3.1 Thank you for your comments.	
	The Nature Conservancy Protecting nature. Preserving life.	Ronnie Sanchez, District Manager Rainwater Basin Wetland Management District 73746 V Road, P.O. Box 8 Funk, NE 68940	June 30,2011	Re: Rainwater Basin Wetland Management District Proposed Expansion	Thank you for the opportunity to comment on the draft Environmental Assessment and Land Protection Plan for the proposed expansion of the Rainwater Basin Wetland Management District. These comments are submitted on behalf of The Nature Conservancy in Nebraska. The Nature Conservancy is an international, non-profit conservation organization working around the world to protect ecologically important lands and waters for nature and people. The Conservancy's mission is to preserve the plants, animals and natural communities that represent the diversity of life on Earth by protecting the lands and waters for nature and people. The Conservancy has helped conserve nearly 15 million acres of fland in the United States and Canada and more than 102 million acres with local partner organizations globally. We have been actively conserving important habitats in Nebraska for more than 30 years. The Nature Conservancy (TNC) supports Alternative B (the proposed action), increasing the District's land acquisition goal from 24,000 acres to 38,177 acres. This would be done by adding 9,177 acres in fee title and 5,000 acres in perpetual conservation easements. Overall, these increases represent only 0.36 of the Rainwater Basin Region's total area. Nebraska's Rainwater Basin wetlands supply habitat for a diverse range of avian and terrestrial wildlife: 422 wetland plant species, 329 bird species, 68 mmmals, 13 amphibians, and 42 reptile species have been documented within the District. For a number of bird species, large	

Letter #3---The Nature Conservancy (page 2 of 2)

percentages of their mid-continental populations critically depend on District habitats during their annual migrations. The region's designation in 2009 as a Landscape of Hemispheric Importance by the Western Hemisphere Shorebird Reserve Network attests to its global value to migratory birds. Historical and continued loss of these critical habitats due to anthropogenic causes has heightened the need to increase public land acquisition and preservation, as documented in the draft environmental assessment. Currently only 16% of historical wetlands retain some function and only 8.5% are in public ownership.

The Nature Conservancy in Nebraska has previously assisted partnering agencies in acquiring and protecting wetland habitats within the District. We fully support the goal of conserving this region's unique and globally important ecological landscape by maintaining and enhancing the hydrology, flora, and fauna of wetlands within the District. By expanding the lands owned, restored, and managed in perpetuity by the District. as well as placed under perpetual conservation easement, increased acres of high-quality habitat will be available to support the region's full biological diversity in a more sustainable manner.

If Alternative B is approved and implemented, TNC would recommend the following actions:

- Use of the prioritization model developed by the Rainwater Basin Joint Venture to inform the selection of those acres to be acquired in fee title and those placed under conservation easement.
 - Payment in lieu of property taxes on any new acres acquired in fee title.
 Management of acquired lands not just for migratory waterfowl but also for species

3.3 3.4

3.2

3.5

 listed as Tier I and II conservation priorities in Nebraska's Natural Legacy Plan.
 Development and implementation of monitoring protocols to test, and improve as needed, current management practices for maximizing wetland resilience and biological

Thank you again for the opportunity to provide our comments.

diversity.

Mace Hack, Ph.D.

Mace Hack, Ph.D. State Director The Nature Conservancy 1007 Laavenworth Street Omaha, NE 68102 <u>mhack@tnc.org</u>

102-342-0282

Service Response to Letter #3

- **3.2** The Service agrees with action 1 and will coordinate with the Rainwater Basin Joint Venture on prioritization of land acquisitions.
- **3.3** Refuge revenue sharing funds are obtained from the net income the Service receives from products or privileges like timber sales, grazing fees, and right-of-way permit fees, which are deposited in the National Wildlife Refuge Fund for revenue sharing payments. If there is not enough money in the National Wildlife Refuge Fund to cover payments, Congress is authorized to appropriate money to make up the difference. If the amount Congress appropriates is not enough, the units of local government receive a pro-rata share
- 3.4 Management of existing lands and acquired lands will be administered under the Rainwater Basin Wetland Management District's Comprehensive Conservation Plan. This plan was approved in 2007 with a 15-year revision timeframe.
- **3.5** The Strategic Habitat Conservation model outlined in Chapter 5 of the EA provides a framework for biological planning, conservation design, conservation delivery, and monitoring and research.

Comments on the USFWS's Rainwater Basin Wetland Management District Preliminary Project Proposal

Submitted by the Nebraska Game and Parks Commission June 30, 2011

Contact person: Jim Douglas, Deputy Director P.O. Box 30370 Lincoln, NE 68503 Phone: (402) 471-5436 e-mail: j<u>im.douglas@nebraska.gov</u> The Nebraska Game and Parks Commission ("Commission") appreciates the opportunity to comment on the U.S. Fish and Wildlife Service's Draft Environmental Assessment and Land Protection Plan for the proposed Rainwater Basin Wetland Management District Expansion dated August 2011.

4.1

Our Agency recognizes the international importance of Rainwater Basin wetlands in supporting millions of migratory waterfow, shorebirds, and other waterbirds, including Whooping Cranes and Buff-breasted Sandpipers, both designated as Tier I species by the Nebraska Natural Legacy Project. Many of the bird species using Rainwater Basin wetlands are also indentified as being in need of conservation in the North American Waterfowl Management Plan, United States Shorebird Conservation Plan, North American Waterbird Conservation Plan, or the North American Landbird Conservation Plan. Rainwater Basin wetlands and their surrounding uplands also provide important habitat for resident wildlife and overall regional bio-diversity. These wildlife resources attract many hunters and wildlife watchers who spend time and money in the Rainwater Basin. In addition, Rainwater Basin wetlands have recently been demonstrated to provide important ground-water recharge and water quality benefits. The Commission, along with the U.S. Fish and Wildlife Service, is a partner in the Rainwater Basin Joint Venture (RWBJV) that is working to achieve landscape conservation objectives for the Rainwater Basin. We have signed the existing RWBJV Implementation Plan, and are working closely with the RWBJV in updating the existing plan. We recognize the need to provide enough habitat in the right places and condition in order to meet plan objectives. The acreage targets proposed in the Draft Environmental Assessment are in line with the conservation needs of the Rainwater Basin. We believe that the focus on "round-out" acquisitions is appropriate and that this has the potential to increase management efficiency and capabilities. In addition, we recognize that numerous tools are needed to achieve conservation, and that both fee-title and easement acquisition are tools that should be available, along with other tools such as private lands projects and improved management, to meet both conservation and landowner needs.

Service Response to Letter #4

4.1 Thank you for your comments. Your letter confirms that, together with our State partners, we are working in concert to protect those resources necessary for the use, benefit, and enjoyment of the people within these states and to those well beyond our borders.

We recognize local concerns about the amount of land under federal ownership in some counties, and the impact that this may have on local property taxes. We are willing to assist the Service in exploring ways to address this issue, as we have experience making in lieu of property tax payments to the local counties for Commission owned properties. However, the value that the conservation of wetlands can provide toward the overall quality of life, in generating tourism dollars, and contributing to groundwater recharge and water quality improvement should not be overlooked. Finally, we recognize the need for intensive management of Rainwater Basin wetlands to achieve migratory waterbird habitat benefits. The Commission also supports management of associated uplands to benefit grassland songbirds and upland game birds, which also require periodic and at times intensive management activities. We will continue to partner with the Service and the RWBJV in the future to evaluate management effectiveness, and to make recommendations on ways to improve management of the wetlands and associated uplands.

-Nebraska Farm Bureau Federation (page 1 of 2) Letter #5-

5.1 Thank you for your comments. 5.2 5.1 1 am writing on behalf of the members of the Nebraska Farm Bureau Federation (NEFB) to provide comment on the draft Environmental Assessment (EA) and Land Protection Plan (LPP) for the Rainwater nebraska farm Bureau federation° 5225 S. 16th St., P.O. Box 80299, Lincoln, NE 68501 Phone: (402) 421-4400 FAX: (402) 421-4427 Wetland Management District in Nebraska as proposed by the U.S. Fish and Wildlife Service (USFWS). Rainwater Basin Wetland Management District Wetland Management District Manager U.S. Fish and Wildlife Service P.O. Box 8

Dear Mr. Sanchez, Funk, NE 68940

Ronnie Sanchez July 15, 2011

affecting the financial and social well-being of Nebraska farm and ranch families and the rural communities supported by agricultural activities. For those reasons, our members located within the Rainwater Basin area have expressed great interest in the proposed expansion of the Rainwater Wetland NEFB is Nebraska's largest general farming organization and our members take great interest in issues From a fundamental standpoint, NEFB policy opposes the basic tenants of the USFWS proposal to Management District in Nebraska.

acres of land via fee title acquisition. NEFB's organizational policy clearly opposes further expansion of expand the Rainwater Basin Management District outlined in "Alternative B," the management alternative favored by USFWS. Under this alternative, USFWS is seeking to acquire an additional 9,177 federal land ownership. Alternative B also proposes that USFWS seek to secure another 5,000 acres of land through securing permanent conservation easements. NEFB policy also opposes conservation easements that extend into perpetuity.

the type of agriculture that can occur can have a major impact on the greater public good. This broader social consideration appears to be absent in the USFWS proposal but is of major concern to food producers. For this reason, many of the concerns that were raised by rural and agricultural interests about and concerns for farmers, ranchers, and other rural landowners residing within and outside the Rainwater Basin Wetland Management District. It is widely estimated that by 2050 agriculture will need to produce 100 percent more food than is grown today to feed a growing world population. Taking viable agricultural land out of production or limiting the land's food raising capacity by placing restrictions on The two methods proposed for expanded protection and restoration of wetlands pose multiple problems this USFWS proposal at the scoping meetings are valid.

5.2

Local Economy Taking land out of agriculture production or changing the agriculture use does not equate to protection for local economies. While the proposal suggests that upland game and waterfow hunting provides significant economic activity in the Rainwater Basin (roughly \$2.3 million annually), it is a relatively significant economic activity in the Rainwater Basin (roughly \$2.3 million annually), it is a relatively pedestrian amount when compared to the use of such land for agriculture, particularly in comparisons of scale. The \$2.3 million figure would appear to be equated across the roughly 22,000 acres of wetlands cres of wetland to generate \$2.3 million in economic activity, but only 3,000 acres of working farmland currently acquired by USFWS. Using simple math, 3,000 acres of dryland corn yielding 100 bu/acre at 57.00/bu corn prices would generate roughly a \$2.1 million local economic impact. If it takes 22,000

Service Response to Letter #5

- direct the continued growth of the System in a manner this is best designed to accomplish the mission of the icipation from conservation partners and the public." The Service agrees that agricultural production is vitally important to the nation, and feels conservation easements provide a viable partnership where agricultural production and wildlife conservation can coexist. The National Wildlife Refuge System Improvement Act provides clear direction to the Service to "plan and System, and to increase support for the System and par-
- The Service understands and recognizes the importance of agricultural production not only in local communities but the nation as a whole. The Service is mandated to provide habitat for and protect migratory bird species for the greater human environment. Although agricultural lands may produce more economic revenue than wildlife habitat, chapter 4 of the EA (Social Benefits) outlines the social benefits of wildlife habitat, many of which are difficult or impossible to assign dollar amounts to. These include groundwater recharge, flood control, increased water quality, sediment and nutrient entrapment, recreation, aesthetics, and the health and production of wildlife, all of which are important and necessary for the American public. 5.3

5.3

Letter #5—Nebraska Farm Bureau Federation (page 2 of 2)

to generate \$2.1 million in economic activity, it is difficult to argue that taking or converting agricultural land to wetands creates a better socioeconomic environment for local communities and economics. The USFWS proposal would obviously stifle this economic opportunity for an estimated 14,000 additional acres in the Rainwater Basin Wetland Management District.

Property taxes

5.4

Taking land off the local tax roll reduces revenues for local political subdivisions and can impact property taxes paid. USFWS notes that in 2009, the Refuge revenue-sharing payment to Rainwater Basin counties averaged only 32.3 percent of the full payment that would have been generated if such lands had been under private ownership. These reductions are meaningful to local counties and schools and should not simply be dismissed as acceptable loses associated with offsetting the social benefits related to wetland protection. To claim that land acquisition is beneficial in that it reduces the need for water and sewer services, local law enforcement and other local government costs associated with local communities demonstrates a lack of understanding of Nebraska's fundamental needs for economic govth and development in rural areas. Furthermore, the shortfall in property taxes paid due to government ownership most certainly falls back on rural property tax payers where political subdivisions are already ownership most certainly falls back on rural property tax payers where political subdivisions are already areas, namely roads and schools. For these reasons NEFB opposes USFWS proposed "Alternative B" that would place an additional 14,000 acres under ownership and control of the federal government. Having said that, we do believe culter is merit in protection of wetlands that enhance watefowl habitat. There are better ways to work collaboratively with local landowners that could accomplish wetland protection and enhancement without further federal landowners that could accomplish wetland protection and enhancement without further federal land acquisition or the use of permanent conservation easements. As noted in the Draft Environmental Assessment, USFWS considered, but opted not to further study the concept of "Wetland Protection and Enhancements Through Partnerships." This proposal suggested development of a program similar to CRP that would pay landowners for protecting their wetlands from being altered or destroyed for a period of 10-years, with an opportunity for renewal. While USFWS dismissed this concept as not could present acsement. Flexibility in land management is key not only for today. but into the future. USFWS would be well served to forego "Alternative B" and seek an alternative that protects acquisition and permanent eservents. Flexibility in land management is bey not only for today. but into the future. USFWS would be well served to forego "Alternative B" and seek an alternative that protects agricultures as the foundation of the local economies, does not harm local tax bases or place greater tax burdens on local citizens, does not lock in "forever" type decisions about land management, and keeps land in the hands of privice citizens.

We greatly appreciate your consideration of these comments.

Please feel free to contact Craig Head, NEFB State Director of Governmental Relations, at 402-421-4435, with any questions you may have.

Sincerely,

Feith R Open

Keith Olsen President CC: Senator Ben Nelson, Senator Mike Johanns, and Congressman Adrian Smith

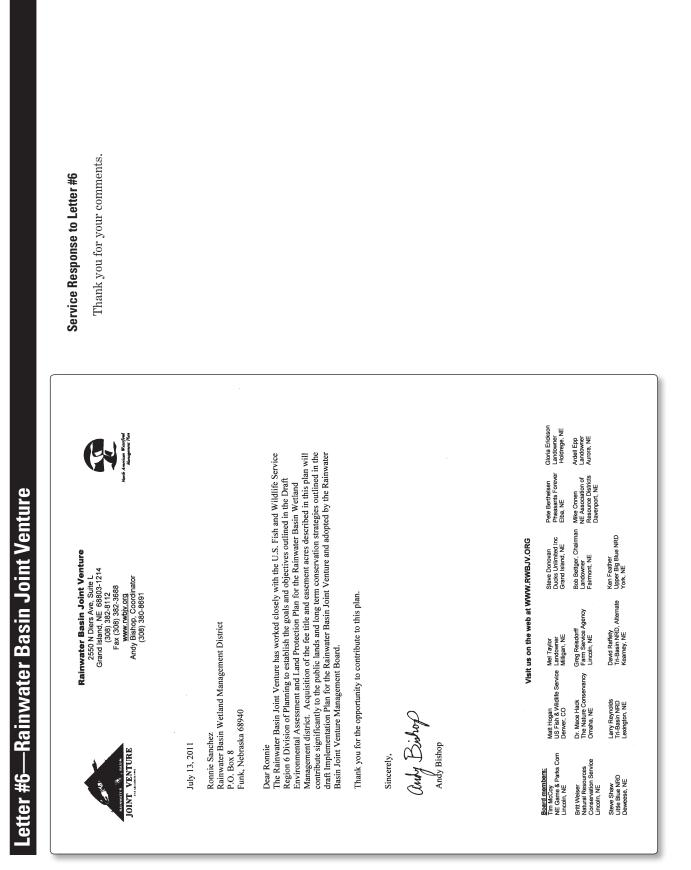
Service Response to Letter #5

income the Service receives from products or privileges like which are deposited in the National Wildlife Refuge Fund for revenue sharing payments. If there is not enough money in the National Wildlife Refuge Fund to cover payments, Congress is authorized to appropriate money to make up the difference. If the amount Congress appropriates is not enough, the units of local government receive a pro-rata share. The Service respectfully disagrees that economic tion and determine if significant impacts to the human environment exist. This analysis was explained thoroughly Refuge revenue sharing funds are obtained from the net timber sales, grazing fees, and right-of-way permit fees, The NEPA process is designed to analyze a proposed acimpact to local communities has been dismissed in the EA. n Chapter 4 (Environmental Consequences) of the EA. 5.4

5.5

5.6

- 5.5 Thank you for your comments.
- 5.6 The Service does have a Partners for Fish and Wildlife Program that is active in the Rainwater Basin and can provide technical assistance and funding to landowners for conservation projects. This program is open to any willing landowner if acquisition is not an option for that landowner. Conservation easements (part of the proposed action) do keep land in the hands of private citizens and land on the local tax roles.



Nebraska Chapter, The Wildlife Society
Et l
15
6
S
D
σ
5
Ð
F
E
đ
ອ
L.
X
S
Б Б
q
Ð
etter #7
etter #7
E E
et



Nebraska Chapter, The Wildlife Society Excellence in Wildlife Stewardship Through Science and Education

June 30, 2011

Ronnie Sanchez U.S. Fish and Wildlife Service Rainware Basin Wetland Management District P.O. Box 8 Funk, NE 68940

Dear Mr. Sanchez,

The Nebraska Chapter of The Wildlife Society is submitting the following comments concerning the expansion of protection of wetlands in the Rainwater Basin Wetland Management District. The Nebraska Chapter is a professional organization of wildlife biologists that strives to develop and promote sound stewardship of wildlife nesources and environments upon which wildlife and humans depend. One of our goals is to conserve the natural resources of Nebraska through advocacy based on scientific principles. The Nebraska Chapter is in strong support of the proposed action of Alternative B which would increase the land acquisition goal currently at 24,000 acres to 38,177 acres within the Rainwater Basin Wetland Management District. We support the Service acquiring an additional 9,177 acres through fee title and 5,000 acres in conservation easements by working why willing landowners to restore and/or enhance wetland habitat within the basins. Managing upland grassland habitat adjacent to wetland acres is vital to wetland habitat within the basins. Managing upland grassland habitat adjacent grasslands to wetland babitat within the basins. Managing unlaw exupport the inclusion of adjacent grasslands to wetlands obtained through fee title or conservation easement.

The wetlands within the Rainwater Basin Wetland Management District are well known as critical staging habitat for migrating cranes, waterfowl and shorebirds necessary for them to gain nutritional needs before continuing their journey to the breeding grounds. It has been documented that 329 species of but have been sighted in the basins, including 41 species of shorebirds and 35 species of waterfowl. Protecting these wetland acress externely important in sustaining these polulations along their migration routes and ameliorating further threats of production agriculture and drainage to these wetlands.

Thank you for allowing the Nebraska Chapter to provide feedback during the planning process on this very important issue. The Rainwater Basin is very important to the natural resources of Nebraska and the wildlife species that depend upon the region.

The Mar Sincerely,

Lucas Negus, Pesident Nebraska Chapter-The Wildlife Society 86502 Grow Lake Road Royal, NE 68773-0044 (402) 893-2559

Service Response to Letter #7

Thank you for your comments.

Appendix E

Finding of No Significant Impact

U.S. Department of the Interior FISH AND WILDLIFE SERVICE Region 6, Denver, Colorado

FINDING OF NO SIGNIFICANT IMPACT

Rainwater Basin Wetland Management District Expansion

Adams, Clay, Fillmore, Franklin, Gosper, Hall, Hamilton, Kearney, Phelps, Polk, Saline, Seward and York Counties, Nebraska

The U.S. Fish and Wildlife Service has completed the Environmental Assessment and Land Protection Plan, Rainwater Basin Wetland Management District Expansion. The Environmental Assessment evaluated two alternatives, including a No Action Alternative, and the subsequent environmental consequences of establishing the Rainwater Basin Expansion project.

Alternative B, the preferred alternative, was selected for implementation because it bests meets the Service's mission goal to sustain fish and wildlife populations and to conserve a network of lands that provide their habitats. The Rainwater Basin Expansion project has been proposed to help protect wetlands and surrounding uplands from alteration or destruction. This proposal also would benefit the American public by providing wildlife, recreation, water quality, and flood control.

The following is a summary of anticipated environmental effects from implementation of the preferred alternative:

1. The Rainwater Basin Expansion project would provide for the protection, in perpetuity, of 14,177 additional wetland and upland areas within the Rainwater Basin Region of Nebraska. The Project would compliment the conservation work of the Rainwater Basin Joint Venture, Nebraska Game and Parks Commission, Natural Resource Conservation Service, National Fish and Wildlife Foundation, Ducks Unlimited, Pheasants Forever, The Nature Conservancy and several other partners.

2. Waterfowl Production Areas having portions of their hydric footprint in private ownership would be increased in size to include the entire wetland, allowing for management of the hydrology and vegetation. This improved management should reduce overall management costs and provide increased benefits to many migratory bird species and their habitats.

3. Waterfowl nutritional needs will be better met when more wetlands with full Service ownership can be managed to provide natural foods. When fully implemented, migrating birds will receive approximately 43% of the caloric needs from natural foods, versus the 14% they are currently receiving.

4. The potential and extent of avian disease outbreaks such as avian influenza will decrease as more wetlands with suitable wetland habitat are available to disperse high populations of birds over a larger area. This provides benefits not only to wildlife populations but overall human health as well.

5. Ownership will allow altered or destroyed wetlands to be restored, increasing the acres of wildlife habitat, public recreation, and environmental services—include flood control and water quality.

6. The Service would manage the acquired lands as Waterfowl Production Areas, with the wetland managed for migratory waterfowl and shorebirds and the upland for grassland nesting birds.

7. Conservation easements purchased on private land would not change the landowners' rights to manage public access to their properties. Private landowners would retain full control over their property access rights, including allowing or restricting hunting and fishing on their lands, under the proposed easement program.

8. The proposed action would affect the location and distribution, but not the rate or density, of human population growth. Positive effects may occur from increased public wildlife viewing and hunting opportunities. Open space consisting of native prairie may enhance property values on adjoining lands as people begin to seek undeveloped lands in the future.

9. Approximately 9,177 acres will be removed from local property tax roles. The Refuge Revenue Sharing Act will provide some economic relief to local governments. However, recent payments from the National Wildlife Refuge Fund have been below what is currently due. The difference between what is paid by the Revenue Sharing program and what is due, does result in lower revenue for local governments, but substantive social benefits are provided by public lands to local communities and economies. These include, but are not limited to: flood control, groundwater recharge, increased water quality, sediment or nutrient entrapment, recreation, aesthetics, and the health and production of wildlife.

As part of the public scoping process associated with this action, comments were solicited from the public through news releases and public meetings. Open houses were held at Holdrege and Clay Center. Public comments were taken to identify issues to be analyzed for the proposed project. Approximately 39 landowners, citizens and elected representatives attended the meetings. Everyone was given an opportunity to express their ideas and concerns. During the review of the draft EA and LPP, the Service received 7 letters from agencies, organizations, and other entities, 58 general public comments and 3 phone calls. All comments were received, reviewed and incorporated into the administrative record and Environmental Assessment.

In addition, the Service's field staff has contacted local government officials, other public agencies, 21 Native American tribes with aboriginal interest in the area, and several conservation groups.

Thus, this EA has taken a thorough look at the environmental impacts to inform the public and ourselves about the consequences of the proposed action. Environmental consequences will be beneficial to all types of migratory birds, grassland wildlife, water quality, flood control. The proposal however does recognize that socioeconomic impacts will include the loss of property tax revenue to the counties. The social and environmental benefits provided by restored

wetlands are expected to offset economic losses associated with converting marginal cropland to wetland habitat.

In determining whether this project is a major action significantly affecting the quality of the human environment, we looked at both the context and intensity of the action (40 CFR § 1508.27, 40 CFR § 1508.14) as required by NEPA. In terms of context, the proposed action will occur in south-central Nebraska but we have evaluated whether it will have effects on the human environment on a broader scale. The project will be implemented over time, dependent upon the Fish and Wildlife Service's ability to obtain the funding needed for acquisitions from willing sellers.

The 14,177 acres identified for acquisition and protection are representative of low production lands that once were wetlands but were altered or converted to low production farmland. Acquisitions will focus on these types of lands that are for sale from willing sellers. High-production cropland will not be targeted for acquisition because they do not meet the goal of the Rainwater Basin Expansion Project.

Because the human environment is interpreted by the National Environmental Policy Act to mean the natural and physical environment and the relationship of people with that environment (40 CFR § 1508.14), in addition to our thorough analysis of physical environmental effects, we carefully assessed the manner in which the local people relate to the environment in the Rainwater Basin. Economic or social effects are not intended by themselves to require the preparation of an environmental impact statement (40 CFR § 1508.14). The location of the proposed action is largely rural and dominated by agricultural industries, mainly farming. Comments of the action were mostly for the project. However, landowners from one local area were clearly opposed to the action based on loss of property taxes to the counties, while a large group made up primarily of urban citizens and conservation groups, expressed support toward preserving one of Nebraska's unique resource areas.

Therefore, in consideration of the fact that the Fish and Wildlife Service's conservation approach has a proven tract record of effectiveness, the project requires voluntary participation to accomplish goals of the Service while providing socio-economic benefits to the communities, the compelling science in support of the project, and my review of the information contained in the supporting reference, I have determined that expanding acquisition within the Rainwater Basin by 14,177 acres is not a major federal action that would significantly affect the quality of the human environment within the meaning of Section 102(2)(C) of the National Environmental Policy Act of 1969.

The Finding of No Significant Impact (FONSI) and supporting assessment will be available to the public. Copies of the Environmental Assessment are available for all affected landowners, agencies, private groups, and other interested parties.

The FONSI, Environmental Assessment, and other supporting documents are on file at the U.S. Fish and Wildlife Service, Refuges, Division of Planning, P.O. Box 25486-DFC, Denver, Colorado 80225 (telephone 303-236-4345). They are available for public inspection upon request.

Supporting Reference

U.S. Fish and Wildlife Service. 2011. Land Protection Plan and Environmental Assessment, Rainwater Basin Expansion Project, Denver, Colorado.

Regional Director, Region 6 U.S. Fish and Wildlife Service

¹40 CFR § 1508.27 "Significantly' as used in NEPA requires considerations of both context and intensity (a) Context. This means that the significance of an action must be analyzed in several contexts such as society as a whole (human, national), the affected region, the affected interests, and the locality. Significance varies with the setting of the proposed action. For instance, in the case of a site-specific action, significance would usually depend upon the effects in the locale rather than in the world *as a* whole. Both short- and long-term effects are relevant; and (b) Intensity. This refers to the severity of impact. Responsible officials must bear in mind that more than one agency may make decisions about partial aspects of a major action.

¹40 CFR § 1508.14 "Human environment" shall be interpreted comprehensively to include the natural and physical environment and the relationship of people with that environment. (See the definition of "effects" (40 CFR § 1508.8).) This means that economic or social effects are not intended by themselves to require preparation of an environmental impact statement. When an environmental impact statement is prepared and economic or social and natural or physical environmental effects are interrelated, then the environmental impact statement will discuss all of these effects on the human environment

Appendix F

Environmental Action Statement

U.S. Fish and Wildlife Service Region 6 Denver, Colorado

ENVIRONMENTAL ACTION STATEMENT

Within the spirit and intent of the Council on Environmental Quality's regulations for implementing the National Environmental Policy Act (NEPA) and other statutes, orders, and policies that protect fish and wildlife resources, I have established the following administrative record and have determined that the action of increasing the acquisition authority of the Rainwater Basin Wetland Management District:

- _ is a categorical exclusion as provided by 516 DM 2, Appendices 1 and 2, and 516 DM 6, Appendix 1. No further documentation will be made.
- **X** is found not to have significant environmental effects as determined by the attached Finding of No Significant Impact and Environmental Assessment.
- is found to have special environmental conditions as described in the attached environmental assessment. The attached Finding of No Significant Impact will not be final nor any actions taken pending a 30-day period for public review [40CFR 1501.4(e)(2)]. is found to have significant effects and, therefore, a notice of intent will be published in the
- *Federal Register* to prepare an environmental impact statement before the project is considered further.
- is denied because of environmental damage, Service policy, or mandate.
- _ is an emergency situation. Only those actions necessary to control the immediate impacts of the emergency will be taken. Other related actions remain subject to NEPA review.

Other supporting document:

Land Protection Plan and Environmental Assessment, Rainwater Basin Wetland Management District Expansion

Assistant Regional Director National Wildlife Refuge System, Region 6

Regional Director, Region 6 U.S. Fish and Wildlife Service

8/31/11

Date

Date

Appendix G

Environmental Compliance Certificate

U.S. FISH AND WILDLIFE SERVICE, REGION 6 ENVIRONMENTAL COMPLIANCE CERTIFICATE

PROJECT: Rainwater Basin Wetland Management District Expansion STATE: Nebraska

ACTION (indicate if not applicable) DATE	
NEPA (NATIONAL ENVIRONMENTAL POLICY ACT)(INDICATE ONE)	
Categorical ExclusionN/A	
Environmental Assessment/Finding of No Significant Impact	
Environmental Impact Statement/Record of DecisionN/A	
Executive Order 11593, Protection of Historical, Archaeological,	
and Scientific Properties	
Executive Order 11988, Floodplain Management	
Executive Order 11990, Protection of Wetlands	
Executive Order 12372, Intergovernmental Review of Federal Programs	
Executive Order 12898, Federal Actions to Address Environmental	
Justice in Minority and Low-Income Populations	
Executive Order 12996, Management and General Public Use of the	
National Wildlife Refuge System	
Endangered Species Act, Section 7	
Coastal Zone Management Act, Section 307N/A	
Uniform Relocation Assistance and Real Property Acquisition Policies Act	
Level I Contaminants and Hazardous Waste (Secretarial Order 3127: 602DM2)	

I hereby certify that all requirements of the law, rules, and Service regulations or policies applicable to planning for the above project have met with compliance. I approve the increase in acquisition authority for the Rainwater Basin Wetland Management District to be administered and managed as part of the Natjonal Wildlife Refuge System.

Regional Director, Region 6 U.S. Fish and Wildlife Service

Date '

STATEMENT OF COMPLIANCE

The following Executive Orders and legislative acts have been reviewed as they apply to the increase in acquisition authority for the Rainwater Basin Wetland Management District:

- 1. Executive Order 11593. Protection of Historical, Archaeological, and Scientific Properties. The Regional Historic Preservation Officer has determined that the acquisition of lands in fee-title or easements within the Rainwater Basin Wetland Management District is an undertaking under section 106 of the National Historic Preservation Act but has no potential to adversely affect historic properties. In fact, the project has the potential to protect cultural resources. If, in the future, the Service engages in surface disturbing activities or grants a special permit for the landowner under the easement, section 106 may be relevant at that time. If so, the Service will take the necessary steps to address any historical or archaeological issues.
- 2. Executive Order 11988. Floodplain Management. No structures that could be damaged by or that would significantly influence the movement of floodwater are planned for construction by the Fish and Wildlife Service on fee-title or easements acquired as part of this project.
- 3. **Executive Order 11990. Protection of Wetlands.** This action is consistent with protection of existing wetland resources from incompatible activities and thereby complies with this executive order.
- 4. **Executive Order 12372. Intergovernmental Review.** The Service has discussed the proposal to increase in acquisition authority for the Rainwater Basin Wetland Management District with landowners; conservation organizations; other federal agencies; tribal, state, and county commissioners; and other interested groups and individuals.

At the federal level, the Service staff has coordinated with the U.S. Department of Agriculture (Natural Resources Conservation Service and Farm Service Agency), U.S. Bureau of Reclamation, and U.S. Army Corps of Engineers. At the state level, Governor Heineman's office; U.S. Senators Ben Nelson and Mike Johanns; U.S. Congressional Representatives Adrian Smith and Jeff Fortenberry; and the Nebraska Game and Parks Commission have been notified of this proposed action and given the opportunity to review the Environmental Assessment. In addition, the Service has provided information to twenty-one Tribes with potential interest in this project.

- 5. Executive Order 12898. Federal Actions to Address Environmental Justice in Minority and Low-Income Populations. Increasing the acquisition authority of the Rainwater Basin Wetland Management District will not have a disproportionately high or adverse human health or environmental effect on minority or low-income populations. Therefore, this action complies with this Executive Order.
- 6. Executive Order 12996. Management and General Public Use of the National Wildlife Refuge System. The public has been invited to participate in the planning process and has

been very engaged. The Service held two public scoping meetings; and released the draft environmental assessment and land protection plan for forty-five days to get input on the in the project. Approximately 100 comments have been received from the public. The public's issues and comments have been incorporated into the Environmental Assessment and a copy of the final document will be sent to all interested landowners, agencies, private groups, and other parties. All future management of acquired lands will be done in accordance the 2007 Rainwater Basin Wetland Management District Comprehensive Conservation Plan.

- 7. Endangered Species Act, section 7. An internal section 7 consultation concluded the proposed action would have a 'May affect, but is not likely to adversely affect species/modify critical habitat' on listed species within the acquisition project area.
- 8. **Coastal Zone Management Act**. Due to the location of the project area, compliance of this Act was determined not to be needed.
- 9. Uniform Relocation Assistance and Real Property Acquisition Policies Act. Current occupants of those lands involved in a fee-title purchase would be eligible for relocation services. The Service would cover relocation expenses based on the guidelines of the Relocation Handbook, 49 CFR part 24, and the Uniform Act. No relocation assistance will be needed or real property acquisition will occur on easement purchases.
- 10. Secretarial Order 3127. Contaminants and Hazardous Waste. A Level 1 preacquisition contaminant survey will be completed prior to the purchase of any easement.

I hereby certify that the Service has complied with all requirements of law, rules, or regulations applicable to pre-acquisition planning for the above project. I approve the increase in acquisition authority for the Rainwater Basin Wetland Management District and the subsequent acquisition of up to 9,177 acres in fee-title and up to 5,000 acres of easements from willing sellers:

Regional Director, Region 6 U.S. Fish and Wildlife Service

Date

Appendix H

Director's Approval

IN REPLY REFER TO: NWRS/Planning Mail Stop 60138	United States Department of the Interior FISH AND WILDLIFE SERVICE Mountain-Prairie Region MAILING ADDRESS: P.O. Box 25486, DFC Denver, Colorado 80225-0486 STREET LOCATION: 134 Union Boulevard Lakewood, Colorado 80228-1807
	SEP 01 2011
Memorandum	/
To:	Director the tent
From:	Regional Director, Region 6 ypt
Subject:	Transmittal of Decision Document – Increasing the Acquisition Authority of the Rainwater Basin Wetland Management District
Management project, the Se 5,000 acres of In order to str data on the en	Document to increase the acquisition authority for the Rainwater Basin Wetland District, in south-central Nebraska has been approved. With approval of this ervice, will be able to purchase up to an additional 9,177 acres in fee-title and up to f conservation easements in the Rainwater Basin. ategically conserve critically important migratory bird habitat, the Service has used ergetic needs and number of bird-use days in the Rainwater Basin to estimate that terfowl need a total of 15.6 billion Kcal (kilocalories) during their stay in the
region, consis the amount of Kcal to 4.4 bi Service has ex wetlands own	ting of both natural and agricultural sources. This project is designed to increase available energy for waterfowl from natural, nonagricultural foods from 2.1 billion llion Kcal, or 28 percent of their diet. Working collaboratively with partners, the kamined wetland acres in private ownership that may hamper the ability to manage ed by the Service that could provide these necessary nutrient demands. Taking to consideration the Service, has determined that an additional 9,177 acres of
wetlands and conservation e primary focus with wetlands	associated upland buffers need to be purchased in fee-title and 5,000 acres of easements. Fee-title acquisition will focus on two types of wetland properties. The will be on portions of privately owned wetland 'round outs' that share a boundary already owned by the Service. The secondary focus will be on large wetlands that core wetland within a complex of smaller privately owned wetlands.
	he following documents, in accordance with land acquisition planning submitted for the Director's concurrence.
 Findin Enviro 	onmental Assessment g of No Significant Impact onmental Compliance Certificate onmental Action Statement

- 5. Land Protection Plan
- 6. Realty Feasibility Report

2

For fee-title purchases, an Engineering Assessment will be completed on a case-by-case basis as we proceed with the pre-acquisition process with willing sellers. A Conceptual Management Plan was not completed, because all lands will be managed in accordance to the Rainwater Basin Wetland Management District Comprehensive Conservation Plan approved in 2007.

Attachments

In Reply Refer T FWS/NWRS/049	
Memorandum	1
To:	Regional Director, Region 6
From:	Director 1 20 Marke
Subject:	Approval to Proceed with Publication and Distribution of the Final Planning Documents for the Expansion of the Rainwater Basin Wetland Management District, Nebraska
	r request dated September 1, 2011, to expand the acquisition boundary of the sin Wetland Management District in south-central Nebraska by 14,177 acres.
Strategic Hab conservation of Impact, and of	package you submitted for my consideration demonstrates the application of itat Conservation and uses spatially explicit decision support tools for targeting delivery. It also contains an Environmental Assessment, Finding of No Significant ther related documents indicative of detailed planning. These documents comply rements of the Director's land acquisition planning procedures memo dated 000.
enhancing the endangered sp	vill preserve the ecological integrity of the Rainwater Basin by maintaining and bydrology, flora, and fauna of wetlands, including the recovery of threatened and becies; and will help to further the Service's efforts in achieving the mission of the llife Refuge System.
I congratulate	you on a job well done!
Attachments	
	·

Appendix I

Section 7 Biological Evaluation

	Issuance and Implementation of the Land Protection Expansion Project for the U.S. Fish and Wildlife Service Rainwater Basin Wetland Management District	
	Originating Person: Ronnie Sanchez Jeff Drahota Telephone Number: (308) 263-3000 Date: June 7, 2011	
I.	Region: 6	
II.	Service Activity (Program): Rainwater Basin Wetland Management District (WMD), Rainwater Basin Expansion Project, Land Protection Plan (LPP).	
III.	Pertinent Species and Habitat:	
	A. Listed species and/or their critical habitat within the action area: whooping crane (E), piping plover (T), Interior least tern (E)	
	B. Proposed species and/or proposed critical habitat within the action area: none	
	C. Candidate species within the action area: none	
IV.	Geographic area or station name and action: Rainwater Basin Wetland Management District Issuance and Implementation of the LPP for the Rainwater Basin WMD	
v.	Location: (map attached)	
	A. Ecoregion number and name: Platte/Kansas Ecoregion	
	B. County and State: Phelps County, Nebraska. The Rainwater Basin WMD encompasses 13 counties in south-central Nebraska.	
	C. Distance and direction to nearest town: The Rainwater Basin WMD headquarters is located in Funk, Nebraska.	
	D. Species/habitat occurrence:	
	Whooping crane: The Rainwater Basin WMD is a key stopover site for this species migrating through the Central Flyway to their breeding area in the	

Piping plover:	The piping plover breeds and forages along river channels and nest on sparsely vegetated sandbars. It also breeds on large, alkaline lakes. The piping plover may be an uncommon visitor during the migration period, but has not been documented to nest on Rainwater Basin wetlands.
Interior Least tern:	The Interior least tern breeds and forages along river channels and nests on sparsely vegetated sandbars. Although sightings are uncommon, it has been documented using Rainwater Basin wetlands during the spring and fall migrations. The majority of this species' habitat use in Nebraska centers on the major Riverine habitats such as the Missouri River, Platte River, Niobrara River,

VI. Description of proposed action:

The U.S. Fish and Wildlife Service (Service) is proposing to expand the number of acres that it can own in fee title or hold in easements. Currently, the Service has been authorized to purchase 24,000 acres of habitat within the Rainwater Basin region. To date, 22,023 acres have been acquired and an additional 4,505 acres have been gifted, primarily from other Federal agencies. The Service proposes to strategically acquire an additional 9,177 acres in fee title and 5,000 acres in conservation easements. All purchases would be from willing sellers.

and Loup River.

Fee-title acquisition would focus on lands that meet one of two criteria: wetland portions that adjoin properties already partially held in fee title by the Service and larger semipermanent wetlands located within a wetland complex of smaller seasonal wetlands.

Conservation easements would be purchased on privately owned property containing smaller wetlands. The easements would protect the wetlands from being drained or filled. Surrounding upland buffer areas under easement would be planted with native grasses and protected from commercial and residential development, although having and grazing would be allowed.

Acquired lands would be managed by the Rainwater Basin Wetland Management District, as described in a 2007 Comprehensive Conservation Plan.

VII. Determination of effects:

A. Explanation of effects of the action on species and critical habitats in Items III. A, B and C:

Whooping crane: Implementing the LPP will increase the acres of available habitat for this species. In fact, the increase in acquisition authority will have a beneficial effect by increasing the acres of available feeding and loafing habitat for this species. Interior least Tern/ Piping plover: Implementing the LPP is not thought to have detrimental effects on either the Interior least tern or piping plover. In fact, the increase in acquisition authority will have a beneficial effect for these species by protecting additional migratory habitat for these species. The continued preservation and management of WPAs, especially grazing management, may increase this species use of WPAs.

B. Explanation of actions to be implemented to reduce adverse effects:

None are necessary. All actions delineated in this LPP are thought to follow and be in accordance with provisions of protection and restoration plans for several species, as delineated by the Service and other federal and State agencies. The WMD staff is well acquainted with provisions that would be invoked and be put into effect to protect federally listed species and species of special concern from any public use or management action by WMD staff or visitors to the WMD. VIII. Effect determination and response requested:

A. Listed species/designated critical habitat:

Determination

Response Requested

May affect, not likely to adversely affect species/adversely modify critical habitat

Whooping Crane Least Tern **Piping Plover**

 $\frac{6/10/2011}{\text{Date}}$ $\frac{6/10/2011}{\text{Date}}$ $\frac{6/10/2011}{\text{Date}}$ Ronnie Sanchez, Project Officer $\frac{6/10/2011}{\text{Date}}$

Reviewing ESO Evaluation:

A. Concurrence

IX.

Nonconcurrence

B. Formal Consultation Required

C. Conference Required

D. Informal Conference Required

thing

Nebraska Field Supervisor **Ecological Services** Grand Island, Nebraska

7/12/2011

X Concurrence X Concurrence X Concurrence

Bibliography

- Baldassare, G.A.; Bolen, E.G. 1994. Waterfowl ecology and management. New York: John Wiley. 567 p.
- Devries, J.H.; Brook, R.W.; Howerter, D.W.; Anderson, M.G. 2008. Effects of spring body condition and age on reproduction in mallards (*Anas platyrhynchos*). The Auk 125:618–628.
- Ekstein, J.D.; Hygnstrom, S.E. 1996. Fate of wetlands associated with the Central Nebraska Irrigation Canal System. Great Plains Research 6:41–60.
- Farrar, J. 1996. Nebraska's Rainwater Basin. NE-BRASKAland. March. Nebraska Game and Parks Commission. pp. 18–35.
- Gersib, R.A.; Dinan, K.F.; Kauffeld, J.D.; Onnen, M.D.; Gabig, P.J.; Cornely, J.E.; Jasmer, G.E.; Hyland, J.M.; Strom, K.J. 1992. Looking to the future: An implementation plan for the Rainwater Basin Joint Venture. Lincoln, NE: Nebraska Game and Parks Commission. 56 p.
- Gersib, R.A.; Elder, B.; Dinan, K.F.; Hupf, T.H. 1989. Waterfowl values by wetland type within Rainwater Basin wetlands with special emphasis on activity time budget and census data. Lincoln, NE: Nebraska Game and Parks Commission; and Grand Island, NE: U.S. Department of the Interior, Fish and Wildlife Service. 105 p.
- Johnsgard, P.A. 1997. The birds of Nebraska and adjacent plains states. Lincoln, NE: Nebraska Game and Parks Commission. Nebraska Ornithologists' Union Occasional Papers, No. 6.
- Johnson, B.B.; Blomendahl, B.; Overturf, K. 2006. Nebraska Farm Real Estate Market Highlights 2005–2006. Lincoln, NE: University of Nebraska, Lincoln, Department of Agriculuture Economics. 56 p.
- Johnson, B.B.; Lukassen, R.; Rosener, T. 2010. Nebraska Farm Real Estate Market Highlights: 2009–2010. Lincoln, NE: University of Nebraska, Lincoln, Department of Agriculuture Economics. 33 p.
- Jorgensen, J.G. 2004. An overview of shorebird migration in the eastern Rainwater Basin, Nebraska. Nebraska Ornithologists' Union Occasional Papers, No. 8.
- Jorgensen, J.G.; McCarty, J.P.; Wolfenbarger, L.L. 2007. Landscape and habitat variables affecting buff-breasted sandpiper (*Tryngites subruficollis*) distribution during migratory stopover in the Rainwater Basin, Nebraska, USA. Wader Study Group Bulletin 112:45–51.

- Kartesz, John T.; Thieret, John W. 1991. Common names for vascular plants: Guidelines for use and application. Sida 14:421–434.
- Kaul, R.B.; Sutherland, D.; Rolfsmeier, S. 2006. The flora of Nebraska. Lincoln, NE: University of Nebraska, Lincoln, School of Natural Resources. 966 p.
- Keech, C.F.; Dreeszen, V.H. 1959. Geology and groundwater resources of Clay County, Nebraska. Washington, DC: U.S. Department of the Interior, U.S. Geological Survey. U.S. Geological Survey Water Supply Paper 1468. 57 p.
- Krapu, G. L.; Brandt, D.A.; Cox, R.R, Jr. 2004. Less waste corn, more land in soybeans, and the switch to genetically modified crops: Trends with important implications for wildlife management. Wildlife Society Bulletin 32:127–136.
- Kuzila, M.S. 1984. Genesis and morphology of soils in and around large depressions in Clay County, Nebraska. [Ph.D. dissertation.] Lincoln, NE: University of Nebraska. [Pages unknown].
- Kuzila, M.S. 1994. Inherited morhpologies of two large basins in Clay County, Nebraska. Great Plains Research 4:51–63.
- Kuzila, M.S.; Lewis, D.T. 1993. Properties and genesis of loessial soils across a south central Nebraska basin. Soil Science Society of America Journal. 37:155–61.
- LaGrange, T.G. 2005. A guide to Nebraska's wetlands and their conservation needs. 2nd edition. Lincoln, NE: Nebraska Game and Parks Commission. 59 p.
- National Ecological Assessment Team. 2006. Strategic Habitat Conservation: Final report of the National Ecological Assessment Team. http://www.fws.gov/science/shc/index.html [access date unknown].
- NatureServe Explorer. 2010. An online encyclopedia of life. accessed">http://www.natureserve.org/explorer/>accessed April 2011.
- NAWMP. 1986. North American waterfowl management plan. Canadian Wildlife Service; and Washington, DC: U.S. Fish and Wildlife Service.
- Nebraska Agricultural Statistics Service. 2002. Nebraska agricultural statistics, 2003. USDA, National Agricultural Statistics Service. http://www.nass.usda.gov/Statistics_by_State/Nebraska/index.asp accessed 2005.
- [NEDOR] Nebraska Department of Revenue. 2011. [Chapter 22. Measurement of Special Valuation Regulations]. http://www.revenue.ne.gov/index.html> accessed May 2, 2011.

- Richert, A. 1999. Multiple scale analyses of whooping crane habitat in Nebraska [master's thesis]. Lincoln, NE: University of Nebraska.
- Schildman, G.; Hurt, J. 1984. Update of Rainwater Basin wetland survey. Survey of habitat work plan K-83. W-15-R-40. [Place of publication unknown]: Nebraska Game and Parks Commission. 13 p.
- Schneider, R.; Humpert, M.; Stoner, K.; Steinauer, G. 2005. The Nebraska Natural Legacy Project: A comprehensive wildlife conservation strategy. Lincoln, NE: Nebraska Game and Parks Commission. 245 p.
- U.S. Census Bureau. 1991. Statistical Abstract of the United States: 1991. 11th edition. Washington, DC: U.S. Census Bureau. p. 201.
- U.S. Census Bureau. 2010. <http://quickfacts.census. gov/qfd/states/31000.html> accessed January 12, 2011.
- [USDA] U.S. Department of Agriculture. 2007. Census of Agriculture: Nebraska State and County Data, <http://www.agcensus.usda.gov/Publications/2007/ Full_Report/Volume_1,_Chapter_2_County_Level/ Nebraska/st31_2_008_008.pdf> accessed January 2011.
- [USDA] U.S. Department of Agriculture. 2011. Land use, value, and management: Agricultural land

values, <http://www.ers.usda/Briefing/LandUse/ aglandvaluechapter.htm> accessed July 2011.

- [USDA, NRCS] U.S. Department of Agriculture, Natural Resources Conservation Service. 2008. The Wetlands Reserve Program supports migrating waterfowl in Nebraska's Rainwater Basin Region. CEAP Conservation Insight. September 2008. 7 p.
- [USFWS] U.S. Fish and Wildlife Service. 2007. Comprehensive Conservation Plan: Rainwater Basin Wetland Management District. U.S. Department of the Interior. 198 p.
- ------. 2008. Strategic habitat conservation handbook: A guide to implementing the technical elements of SHC. Washington, DC: U.S. Department of the Interior. 22 p.
- 2009. Strategic plan for responding to accelerating climate change in the 21st century. Washington, DC: U.S. Department of the Interior and U.S. Fish and Wildlife Service. 41 p.
- Wilson, R.D. 2010. Evaluating hydroperiod response in the Rainwater Basin wetlands of south-central Nebraska [master's thesis]. Lincoln, NE: University of Nebraska. 163 p.
- Wood, W.W. 2000. Ground-water recharge in the southern high plains of Texas and New Mexico. Frontiers in Ecology and the Environment 1:65–72.